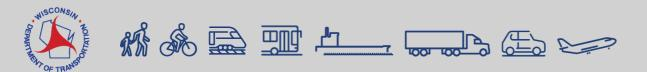


# I-39 Lien Rd to US 51 Dane County

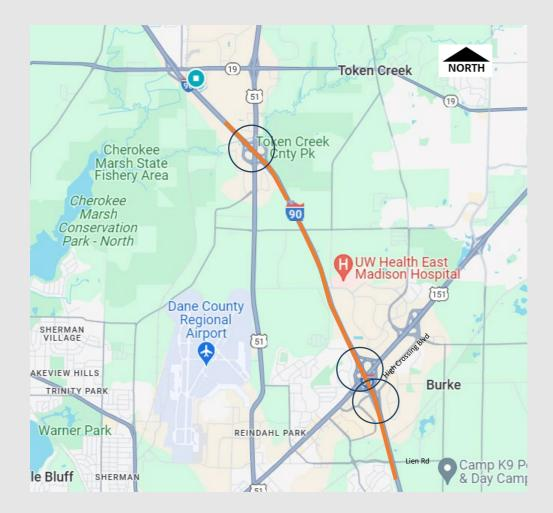
Public Involvement Meeting Thursday, February 29<sup>th</sup>, 2024

### **Presentation outline**

- I-39 corridor overview
- Project needs and proposed improvements
- Current anticipated construction impacts
- Timeline for project delivery
- Next steps



## I-39 corridor overview



- 5.5 miles
- Lien Rd to US 51
- Three Interchanges
  - US 51
  - US 151
  - High Crossing Boulevard



# **Project Needs and Proposed Improvements**

- Address existing safety conditions
  - Roadway deficiencies
    - Mainline deterioration/cracking/rutting
    - Asphalt shoulders on ramps significantly deteriorated
    - Concrete cracking at ramps
    - Non-compliant guardrail
    - Concrete deterioration on structures
      - I-39 NB bridge over Lien Road
      - I-39 SB bridge over US 51
    - Non-compliant curb ramps at High Crossing Boulevard



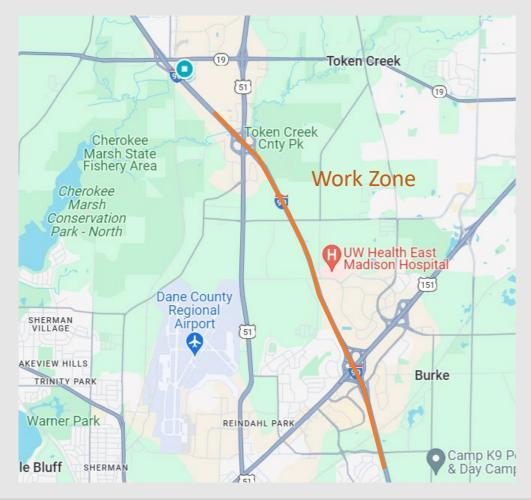


# **Project Needs and Proposed Improvements**

- Mainline Roadway Improvements
  - Milling & resurfacing roadway
  - Guardrail repair/replacement
  - Pavement Markings
- US 51, US 151 and High Crossing Boulevard Interchange Improvements
  - Concrete repair/replacement
  - Replace existing asphalt shoulders
  - Curb ramp replacements at High Crossing Boulevard
- Concrete surface repairs
  - I-39 NB bridge over Lien Road
  - I-39 SB bridge over US 51

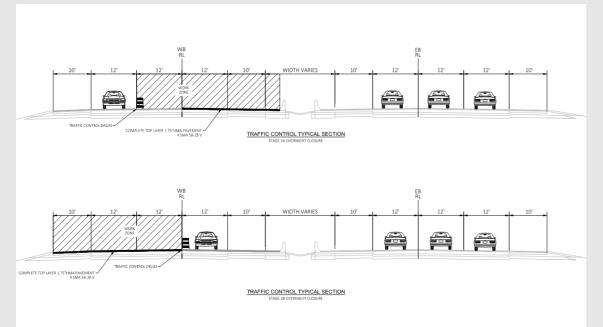


#### Current Anticipated Construction Impacts Nighttime Lane Closures



- Project will have lanes closed during nighttime off peak traffic hours
  - Traffic reduced to one lane per direction
  - Ramp closures required for repair work
  - Alt routes posted on message signs
  - Guardrail improvements may use shoulder closures
  - Motorists can expect delays
- Construction to be completed in 2026

### Current Anticipated Construction Impacts Work Zones



- Closures/work zones will be broken into 4 stages
  - Stage 1: I-39 WB inside lane/shoulder
  - Stage 2: I-39 WB middle/outside lane/ outside shoulder
  - Stage 3: I-39 EB inside lane/shoulder
  - Stage 4: I-39 EB middle/outside lane/outside shoulder




# **Timeline for Project Delivery**

- Environmental Document Complete April 1, 2024
- 60% Plans May 1, 2024
- Final Plans August 1, 2025
- Project LET November 10, 2025
- Construction Spring/Summer/Fall 2026



#### **Next Steps** We're In This Together!

- Visit wisconsindot.gov/together
  - Tips, tools and resources
  - Business coordination guide
- Project team is here to help
  - What information would help you....
    - Inform customers about the project?
    - Coordinate with suppliers?
    - Communicate with employees?





# **Next steps**

- Submit public comments by March 28<sup>th</sup> 2024
- Public will continue throughout design and construction
- Contact us with any questions or concerns:

Amy Coughlin, P.E. WisDOT Project Manager (608) 245-5358 Amy.coughlin@dot.wi.gov Brad Groh, P.E. Consultant Project Manager (608) 216-8546 bradg@jt-engineering.com





### Next steps Stay involved and connected!



#### **Project Website**

I-39 (Lien Road to US 51) - Dane County

https://wisconsindot.gov/Pages/projects/by-region/sw/i39-madison/default.aspx







# **I-39** Lien Rd to US 51 **Dane County** Thank you for your interest and comments! **Public Involvement Meeting** February 29<sup>th</sup>, 2024