

# WIS 22 Public Involvement Meeting

#### **Kurt Vogel, P.E.** WisDOT Project Manager

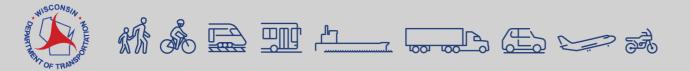
**Brian Edwards, P.E.** WisDOT Project Supervisor

December 7, 2022

# WELCOME EVERYONE!

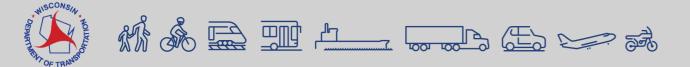
### **WIS 22**

- Introductions
- Overview
  - Proposed Project Scope/Need
  - Proposed Improvements
  - Traffic Control
  - Public Involvement Materials
  - Schedule
  - Resources
  - Project Contacts

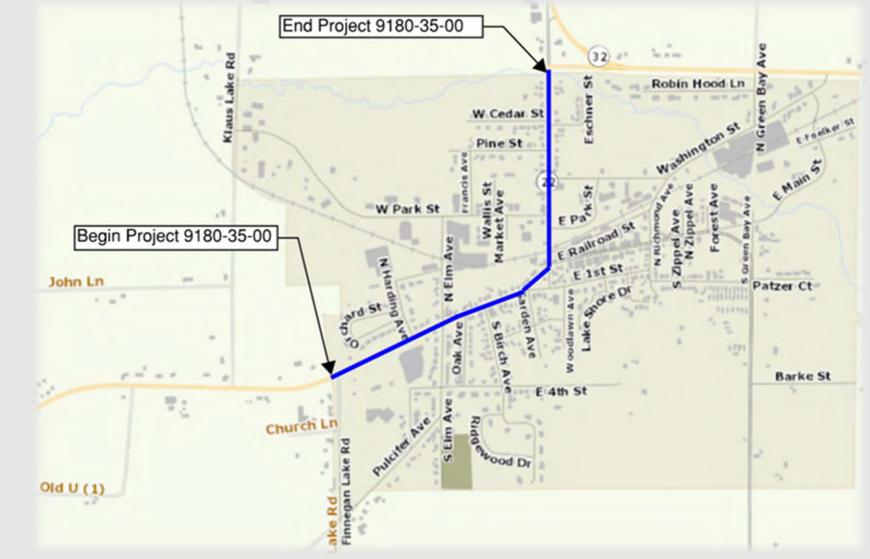


## **WIS 22**

- Proposed Project Scope/Need
  - Address deteriorating conditions along WIS 22
  - Reconstruct WIS 22 from South City Limits to North City Limits
  - Replace storm sewer
  - Extend Christie Brook box culvert

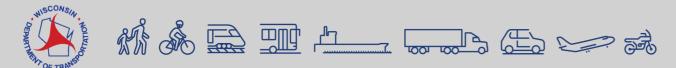


### **WIS 22**



#### Project Location

Finnegan Lake Road to WIS 32

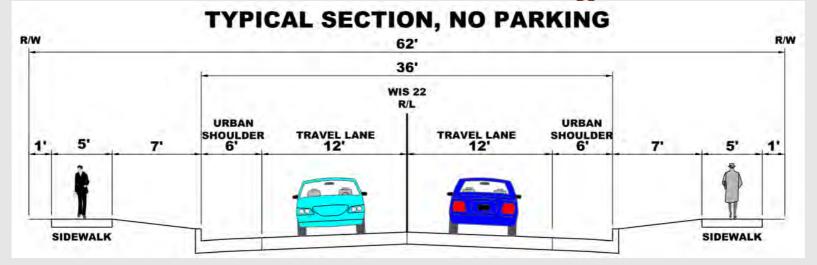


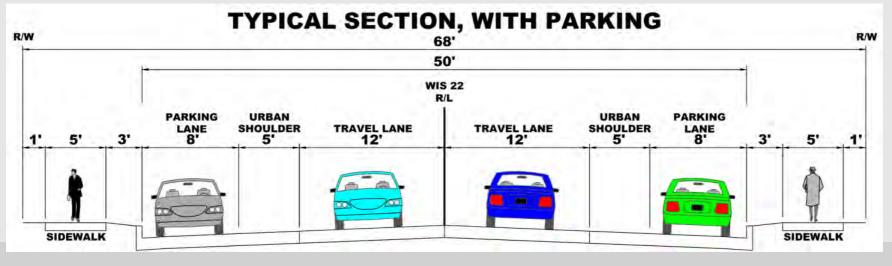
### **WIS 22 Proposed Improvements**

- New concrete pavement
- New concrete sidewalk with ADA-compliant curb ramps
- New concrete curb & gutter
- Select intersection improvements
  - Finnegan Lake Road
  - S. McKenzie Street
  - Main St./County BB
  - Railroad Street
  - W. Park Street
  - North project limits



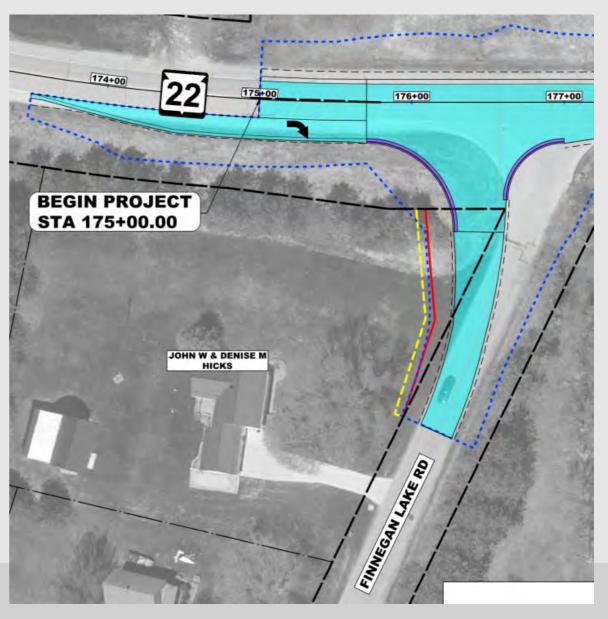
#### Proposed Typical Sections With and Without Parking Lanes





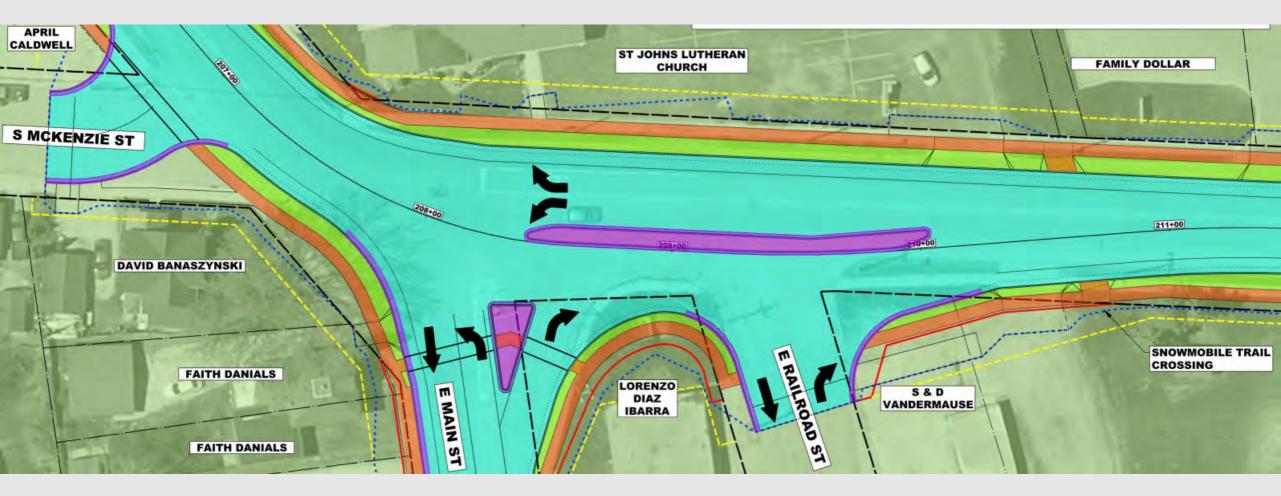
### **Intersection Improvements**

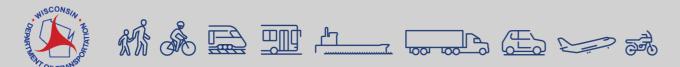
#### Finnegan Lake Road





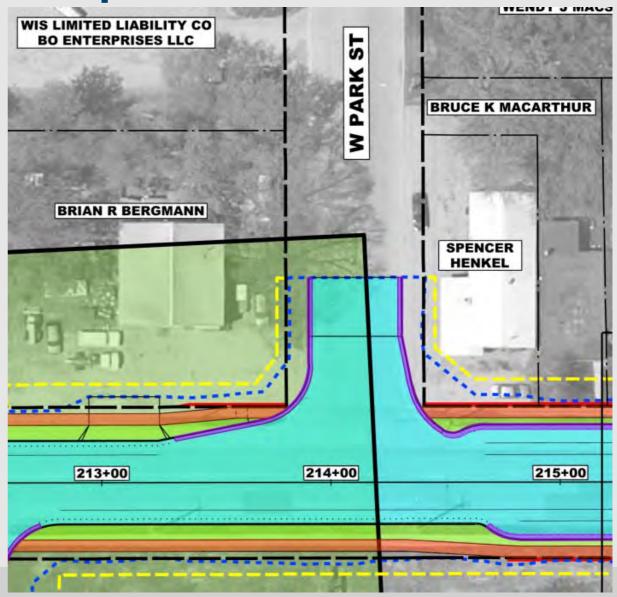
#### **Intersection Improvements** S. McKenzie, Main, and Railroad streets





#### **Intersection Improvements**

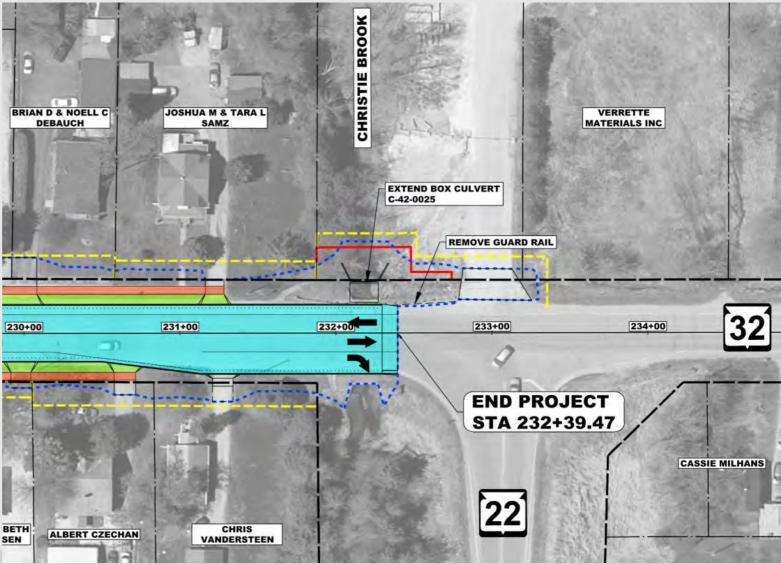
#### W Park Street





### **Intersection Improvements**

#### North Project Limits



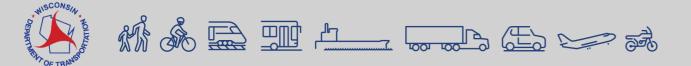
### WIS 22 Traffic Control

- Road Closed to through traffic
- Local access maintained for residents, businesses, and emergency services
- Duration TBD
- Traffic will be detoured onto County R and County H
  State highway detours must consider long-haul truck
  - traffic. Local traffic may find shorter routes using the local system.



### WIS 22 Real Estate Needs

- Permanent fee and temporary limited easements (TLE) are needed for the project
  - Intersection improvements
  - New curb ramps
  - New sidewalk
- Landowner rights brochure can be found on the project website
- Real estate acquisition to begin in fall 2023



### WIS 22 Schedule

- Public Involvement Meeting:
- Preliminary design:
- Final Environmental Document:
- Begin real estate acquisition:
- Final plans and utility relocation:
- Construction:

December 7, 2022 Winter 2022/2023 Spring 2023 Fall 2023 2025 Spring/Summer 2026



### WIS 22 Resources

- Design website
  - https://wisconsindot.gov/Pages/projects/by-region/ne/22gillett/default.aspx
  - See design website or handout for more detailed information and comment sheet
- Track the project during construction on the WisDOT Northeast Region Construction Website
  - https://projects.511wi.gov/region/northeast
- In This Together Business Resource
  - Recognizes businesses located in work zones have special needs
  - The program is offered to business and community leaders as an idea source to plan for road construction
  - Find out more at: <u>https://wisconsindot.gov/Together</u>



### **Questions and Comments**

Design comments for consideration by December 23, 2022

- Comment at public involvement meeting
- Comment form with prepaid mailer in handout
- Comment form on design website:
  - https://wisconsindot.gov/Pages/projects/by-region/ne/22gillett/default.aspx
- Comment via email to project staff
  - Kurt.vogel@dot.wi.gov
- Comment via phone call to project contacts

