

WIS 32 Public Involvement Meeting Joshua Lang, P.E. WisDOT Project Manager

West De Pere Middle School 1177 S 9th Street, De Pere, WI

October 26, 2023

Presentation Outline

- Project Team
- Project Status/Timeline
- Need for the Project
- Project Improvements
- Next Steps
- **6** How to stay informed?
- Business Coordination





Project Team

Andy Fulcer, P.E.

Tom Buchholz, P.E. **Region Director**

Tim Rank, P.E. PDS Manager

PDS Supervisor

Joshua Lang, P.E. **Project Manager**

City of De Pere

Mead & Hunt

Mark Kantola

Communications Manager

WisDOT – Northeast Region

City of De Pere

Design Engineering Consultant









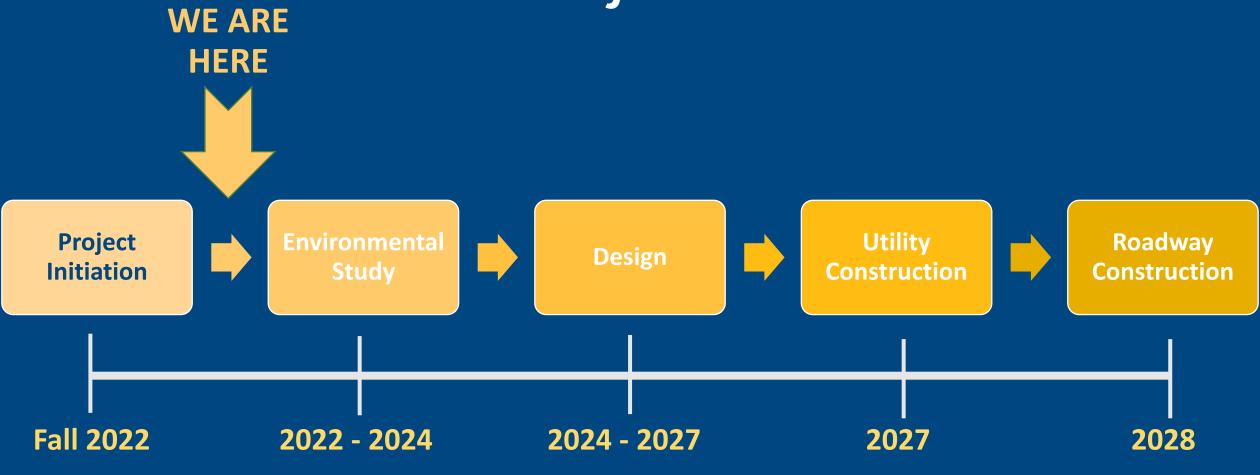








Overall Project Timeline



















Project Status



















What's New Since December 2022?

- Intersection Control Evaluations Completed
 - Main Avenue/Eighth Street
 - Main Avenue/Fort Howard Avenue
 - Main Avenue/Fifth Street
- Curb Ramp Review for ADA compliance Completed
- Storm Sewer Condition Assessment Completed
- Pavement Type Selection/Design Completed
- Recommended Roadway Typical Sections Determined





Ongoing since December 2022

- Preliminary roadway and ADA design (curb ramps and sidewalk)
- Railroad Coordination (on-going) for the two at-grade crossings
- Agency Coordination
- Environmental Document (Draft in progress)





What is the Need for the Project?



Pavement Deterioration



Curb Ramps

Other Needs

- Railroad Crossings
- Underground Utilities
- Bike Accommodations
- PedestrianAccommodations

















What is the General Project Area?



















Project Improvements









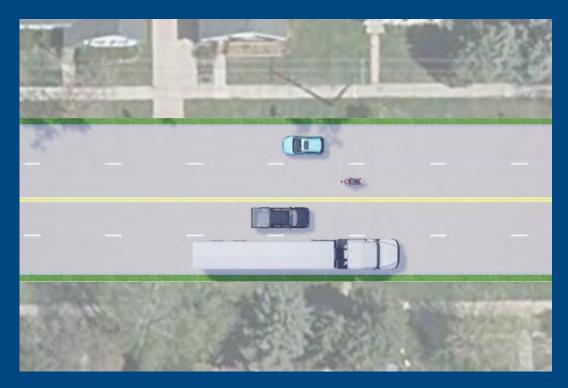








Project Improvements – WIS 32/Main Avenue (Eighth Street to Seventh Street)





Lane Width Increased to 11 feet Decreased by 2 feet

Grass Terrace Width

















Project Improvements – WIS 32/Main Avenue (Seventh Street to Fort Howard Avenue)





Lane Width
All lanes 11-foot

Horizontal Clearance
6-foot both sides





Project Improvements – WIS 32/Main Avenue

(Seventh Street to Fort Howard Avenue)



- WB two 11-foot lanes
- EB one 11-foot lane
- Sidewalk rerouted to provide additional lateral clearance
- Red Removed Sidewalk
- Cyan Rerouted Pedestrian Path (Existing Sidewalk)







Project Improvements – WIS 32/Main Avenue

(Fort Howard Avenue to Third Street)





Lane Width

12-foot

Terrace

Increase by 2.5-feet















Project Improvements – WIS 32/Reid Street

(Fort Howard Avenue to Third Street)





Lane Width No Change

Bike Lane N/A to 5-foot

















Project Improvements – WIS 32/Third Street

(Main Avenue to Reid Street)



- Roadway Improvements
 - Joint Repair
 - Curb Ramp upgrades
- No Roadway Geometric Changes



















Intersection/Multimodal Improvements



ADA Curb Ramps



Marked Bike Lanes

- Marked Pedestrian Crossings
- Leading Pedestrian Interval
- Curb Bump Outs

















Main/Eighth Intersection Design Investigation



Pork Chop Island Removal Proposed



- Traffic Operations/Lane Configuration
- Existing Large Truck Maneuverability
- Maintaining/Improving Pedestrian and Bike Accommodations









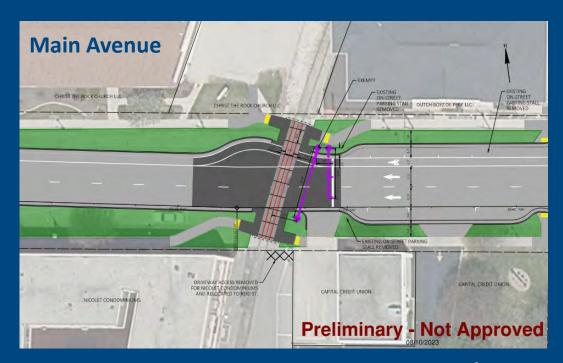


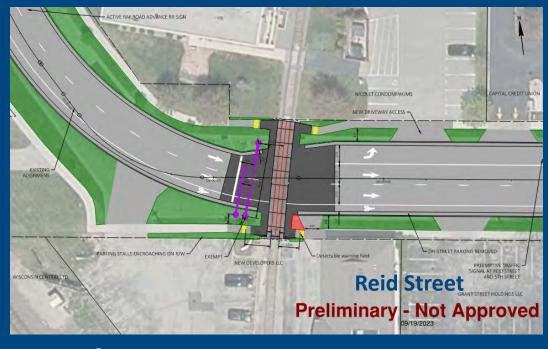






At-Grade Railroad Crossing Improvements





- Replace crossing surface
- Adding signals and gates
- ADA-compliant pedestrian crossings













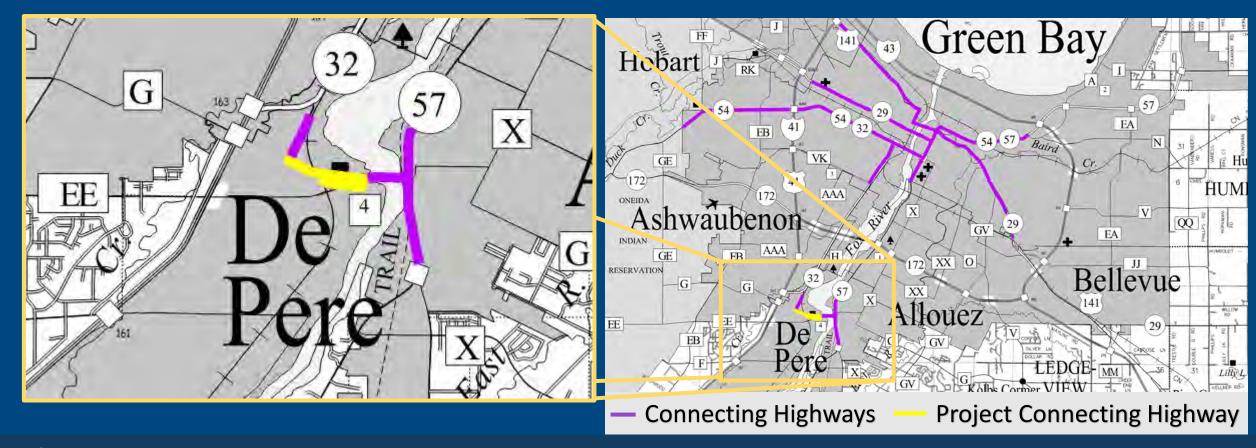




What is a Connecting Highway?

Connecting highways are local streets and roads that carry state highway travel through cities and villages.

- Connecting Highway Aids help local governments maintain these streets and roads at state trunk highway standards.
- WisDOT compensates local governments for the incremental costs of through-traffic routed over municipal streets.

















Funding Responsibilities

WisDOT

- Roadway pavement
- Upgrading curb ramps for ADA compliance
- On-street bicycle accommodations
- Storm sewer
- Curb & gutter
- Signing needed for the safe movement of traffic

City of De Pere

- Pavement maintenance
- Parking lanes
- Sidewalk
- Over-sizing of storm sewer
- Street lighting
- Public utilities
- Signing not needed for the safe movement of traffic
- Landscaping/Streetscaping



















Natural and Cultural Resources







Bicentennial Park

De Pere Library

Main Ave. Historic District











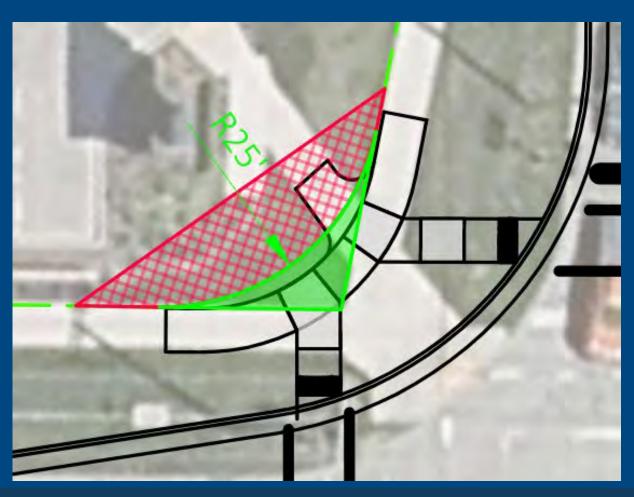








Real Estate



- Avoid and Minimize
- Types
 - Temporary Limited Easement (TLE)
 - Permanent Acquisition (Fee)
- Locations
 - Curb Ramps
 - Grading Operations

















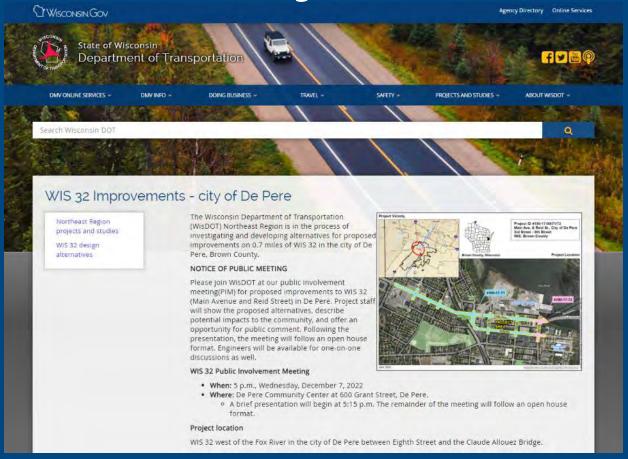
Next Steps WE ARE HERE Public Public **Environmental Alternative Involvement Involvement** Refinement **Document** Meeting #1 Meeting #2 October 2023 **December 2022** December 2024







How to stay informed?



https://wisconsindot.gov/Pages/projects/by-region/ne/32depere/default.aspx



















Business Coordination We're In This Together!

- Visit wisconsindot.gov/together
 - Tips, tools and resources
 - New business coordination guide
- Project team is here to help
 - What information would help you...
 - Inform customers about the project?
 - Coordinate with suppliers?
 - Communicate with employees?



















Project Contacts

Joshua Lang, P.E.
WisDOT Project Manager
joshua.lang@dot.wi.gov
(920) 492-4141

Mark Kantola
WisDOT - Northeast Region
Communications Manager
mark.kantola@dot.wi.gov
(920) 492-4153





Thank You



