

# WIS 23 Freeway Designation and Corridor Preservation Plan

Public Information Meeting #3
March 10, 2011

County P to WIS 32 Sheboygan County WisDOT Project ID 1440-19-00



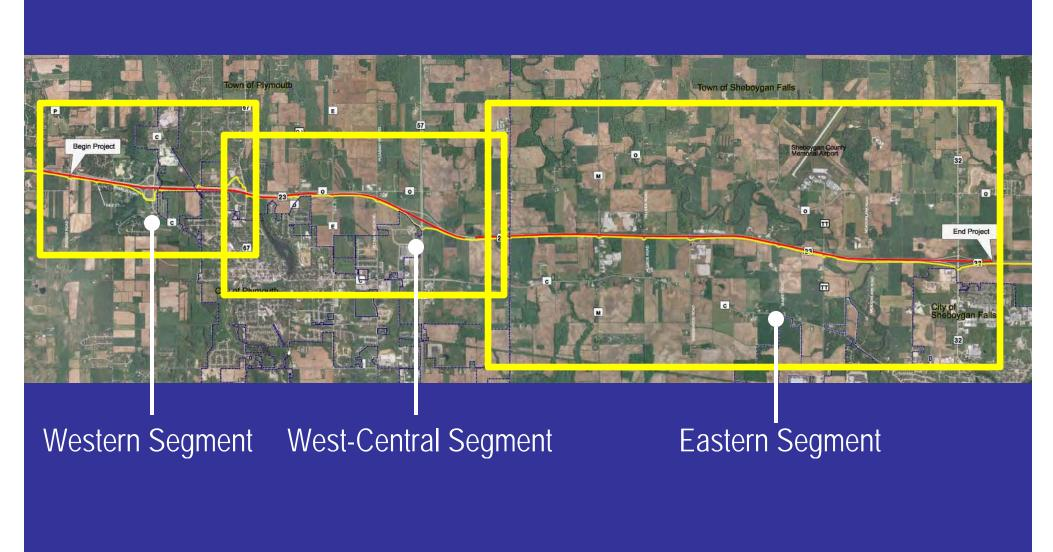


- Rob Wagner, P.E. WisDOT Project Manager
- Jill Michaelson WisDOT Supervisor
- Matt Halada WisDOT Transportation Planner
- Joshua Mount Consultant Project Manager



### **Project Overview**







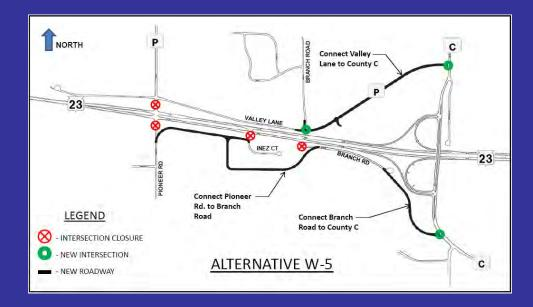
## West Segment County P to WIS 67



Discussion of comments from PIM

Review of alternative selected for Environmental

**Assessment** 



### West Segment

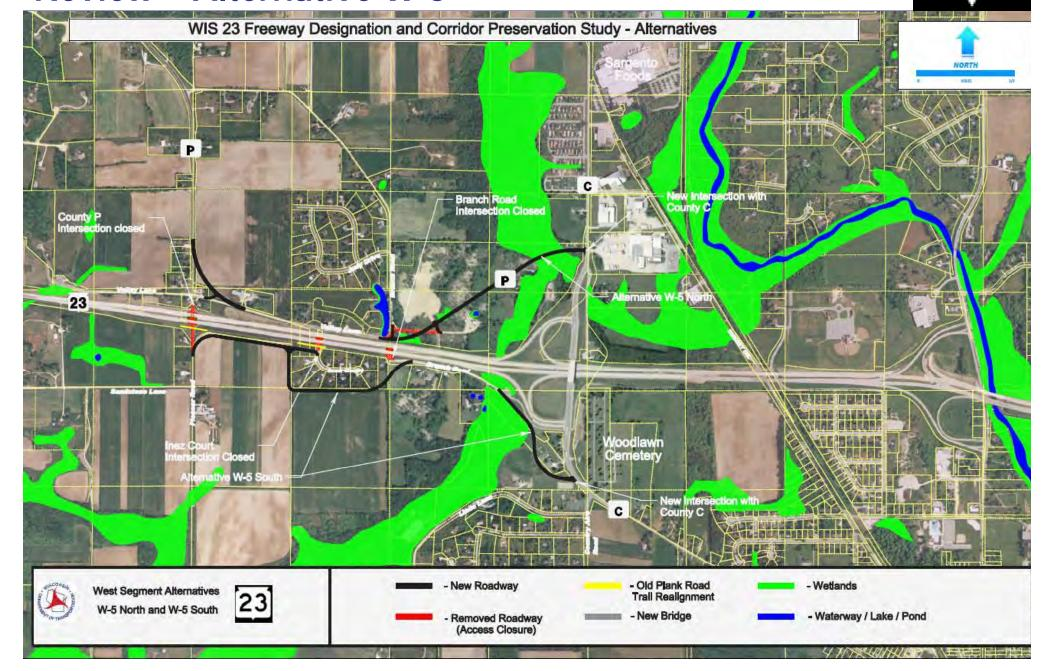
#### **Discussion of Comments from PIM**



- Generally positive feedback on all West Segment alternatives
- Support for W-2 South and W-4 North
- Concern about closure of County P Intersection
- Concern with severance of agricultural land

## West Segment

Review – Alternative W-5



23

## East Segment WIS 57 to WIS 32



Discussion of comments from PIM #2

 Review of alternative selected for Environmental Assessment



### **East Segment**

#### **Discussion of Comments from PIM**



- Highland Road Interchange (Alternative E-1)
  - Concern about airport accessibility
  - Concern about agricultural impacts
- County TT Interchange (Alternative E-2)
  - Support from area business and local governments
  - Support from area residents
  - Preferred alternative for emergency vehicles access

### **East Segment**

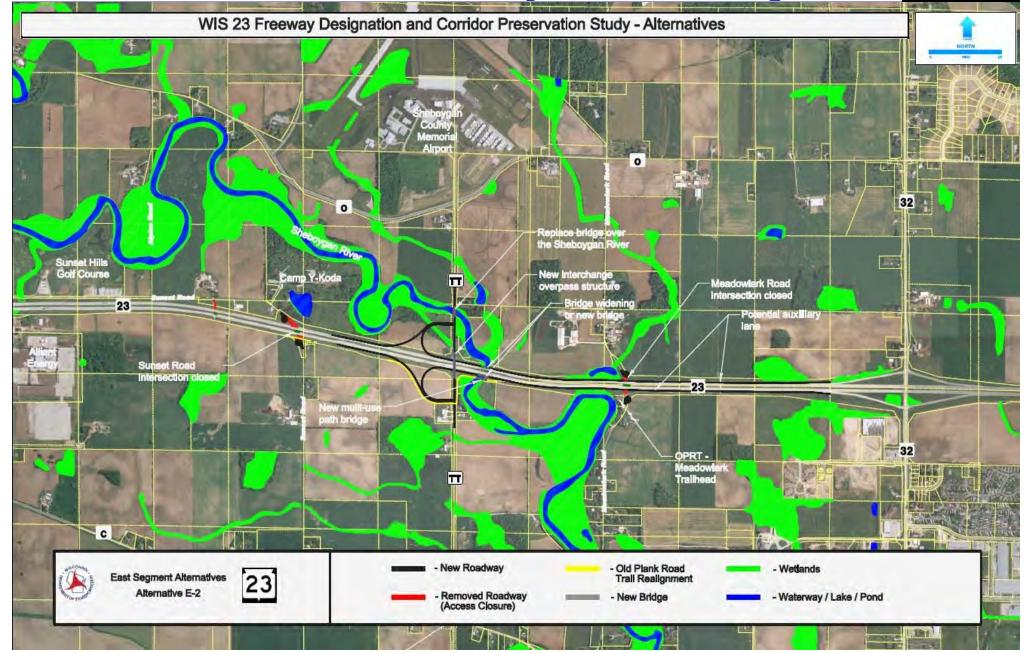
#### Discussion of Comments from PIM #2



- Bridgewood Road Interchange (Alternative E-3)
  - Some opposition based on the need or benefit of the alternative
  - Not compatible with the rate of the town's growth
- Willow Road and County M Overpass (All alternatives)
  - Farm land owners are in favor of alternative due to safety and accessibility

## **East Segment**

Review Alternative – E2 County TT Interchange

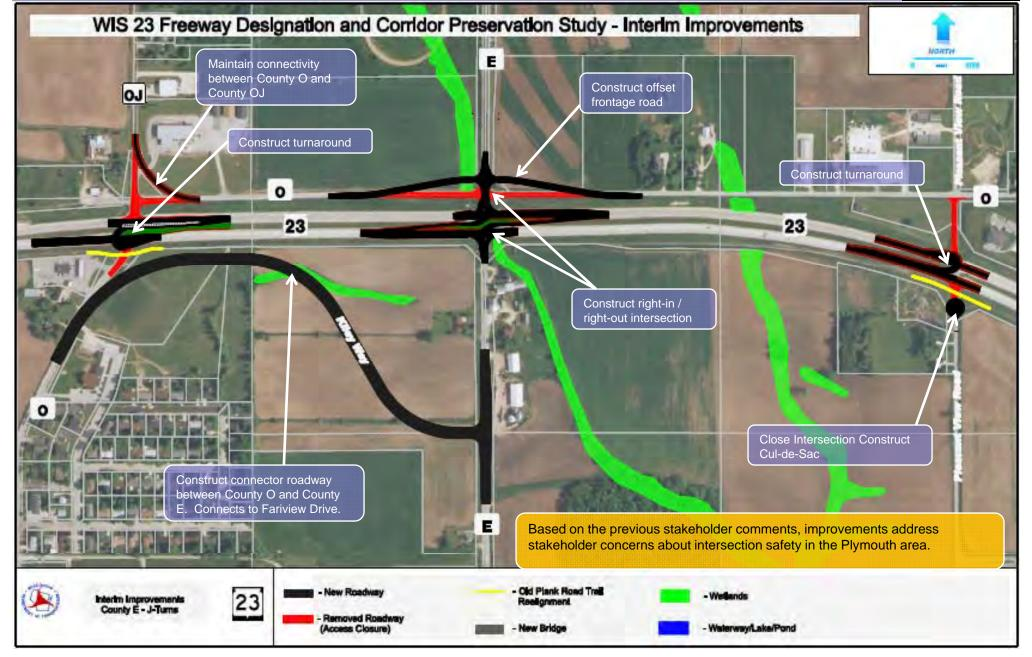


23

- Update on the HSIP projects (J-turns)
  - County E J-Turn
  - County M J-Turn
- Discussion of comments from PIM
- Discuss revision of alternatives
- Confirm alternatives for PIM

## Central Segment Updated J-turns





## Central Segment

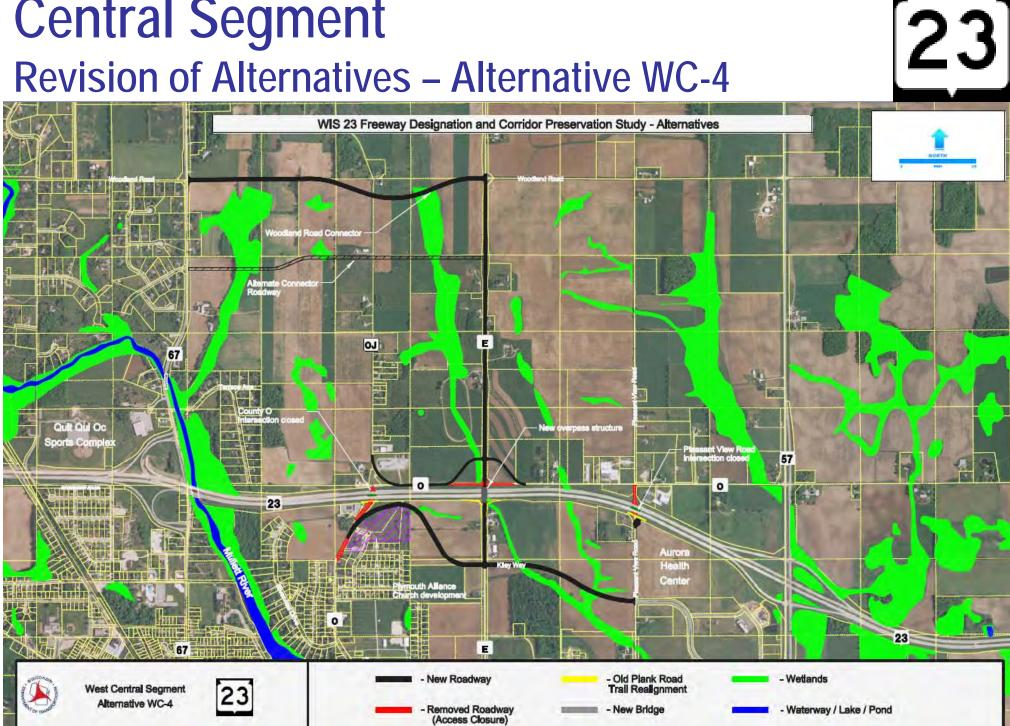
#### Discussion of comments from PIM #2



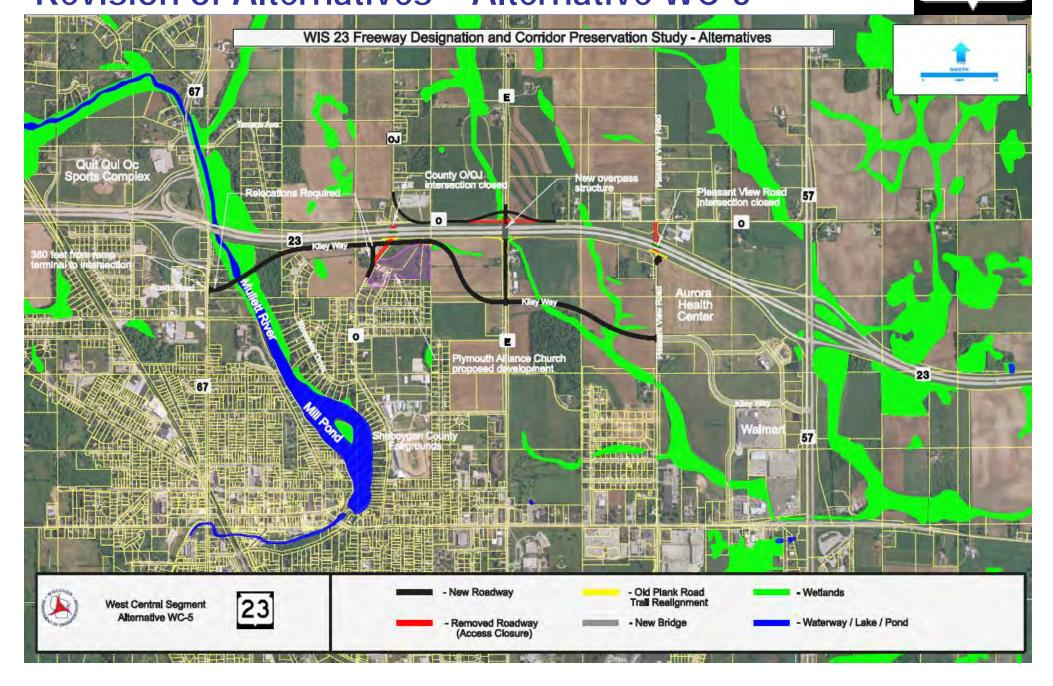
- Significant opposition to Alternative WC-1
- Most opposition from the Riverview Drive neighborhood
- Additional concerns about impacts WC-1 will have on:
  - Cemetery
  - Proximity to school
  - Environmental and wetlands
- Mixed reaction for alternative WC-2



## **Central Segment**



## Central Segment Revision of Alternatives – Alternative WC-5



- Stakeholder meeting #6
- Central segment alternative selection
- Preliminary engineering
- Environmental analysis
- Mapping of right of way

### **Project Contacts / Information**



- Rob Wagner WisDOT Project Manager
   Phone (920) 492-5983
   Email Robert.wagner@dot.wi.gov
- Project information website

<u>http://www.dot.wisconsin.gov/projects/ne.htm</u>

Go to the WIS 23 Corridor Preservation Study button.

## **Preliminary Project Impacts/Costs**



		Impacts												Costs				
		Total New											Estimated					
			R/W	Farmland	Residential	Business	Farm	Farms				Old Plank	Estimated		Construction	Total Project		
			Required	Impacts		Relocations		Severed	Wetland	Arch	Historical	Road Trail	Bridge	Estimated	(including	Including		
Location	Alternative	Alternative Segment	(Acres)	(Acres)	(Number)	(Number)	(Number)	(Number)	(Acres)	(Y or N)	(Y or N)	(Feet)	Structure	Real Estate	structures)	Delivery		
West Segment	W5 North	Realignment of County P down Valley Lane to County C	17	1	0	0	0	0	2	N	N	0	0	250,000	3,000,000	3,980,00		
		County P/WtS 23 Intersection Closure	0	0	0	0	0	0	0	N	N	600	0	5,000	180,000	225,000		
		North Connector Roadway Totals:	17	1	0	0	0	0	2	0	0	600	0	\$255,000	\$3,180,000	\$4,205,000		
	W5 South	Connecting Road from Pioneer Road to County C	14	6	0	0	0	0	1	N	N	1,500	0	210,000	2,530,000	3,350,00		
		WIS 23/Inez Court Intersection Closure	0	0	0	0	0	0	0	N	N	0	0	5,000	180,000	225,000		
		WIS 23/Branch Road Intersection Closure	0	0	0	0	0	0	0	N	N	0	0	5,000	180,000	225,000		
		South Connector Roadway Totals:	14	6	0	0	0	2	1	N	N	1,500	\$0	\$220,000	\$2,890,000	\$3,800,000		
	West Segment Totals:		31	7	0	0	0	2	3	0	0	2100	\$0	\$475,000	\$6,070,000	\$8,005,000		
West- Central Segment	WC-4	Kliey Way -County O and Pleasant View Road	18	15	0	0	0	4	1	N	N	0	0	275,000	2,760,000	3,700,000		
		County E Overpass and Reconstruct - Kiley Way to Woodland Road	5	3	1	0	1	0	1	N	N	1250	1,470,000	300,000	4,890,000	6,360,000		
		County O Realignment	4	4	0	0	0	0	1	N	N	0	0	35,000	1,460,000	1,845,000		
		Woodland Road from WIS 67 to County E	17	15	0	0	0	3	1	N	N	0	0	568,000	2,800,000	4,050,000		
		WIS 23/County O Intersection Closure	0	0	0	0	0	0	0	N	N	600	0	5,000	180,000	225,000		
		WIS 23/Pleasant View Rd Intersection Closure	0	0	۰	0	0	0	0	N	N	600	0	5,000	180,000	225,000		
		Woodland Road - North ConnectionTotals:	44	36	1	0	1	7	4	0	0	2450	\$1,470,000	\$1,188,000	\$12,270,000	\$16,405,000		
	WC-5	Klley Way - WIS 67 to Pleasant View Road	25	17.56	1	1	1	4	3	N	N	0	6,750,000	1,375,550	12,710,000	17,155,550		
		County O Realignment	4	4	0	0	0	0	1	N	N	0	0	35,000	1,460,000	1,845,000		
		County E Overpass - Kiley Way to County O	2	2	1	0	1	0	1	N	N	320	1,470,000	300,000	3,240,000	4,320,000		
		WIS 23/County O Intersection Closure	0	0	0	0	0	0	0	N	N	600	0	5,000	180,000	225,000		
		WIS 23/Pleasant View Rd Intersection Closure	0	0	0	0	0	0	0	N	N	600	0	5,000	180,000	225,000		
		Kiley Way - South Connection (Mullet Bridge) Totals:	30	23	2	1	2	4	5	0	0	1520	\$8,220,000	\$1,720,550	\$17,770,000	\$23,770,550		
		(																
East Segment		County TT Interchange	27	23		1	0	0	3	N	N	2.800	6.750.000	2,000,000	15,730,000	19.920.800		
		WIS 23/Meadowlark Road Intersection Closure	0	0	0	0	0	0	0	N N	N N	600	0,750,000	5,000	180,000	225,000		
	E2	WIS 23/Sunset Road Intersection Closure WIS 23/Sunset Road Intersection Closure	0	0	0	0	0	0	0	N N	N	600	0	5,000	180,000	225,000		
		WIS 23/Bridgewood Road Intersection Closure	0	0	0	0	0	0	0	N N	N	600	0	5,000	180,000	225,000		
		WIS 23/Hillside Road Intersection Closure	0	0	0	0	0	0	0	N N	N	600	0	5,000	180,000	225,000		
		County M Overpass	2	1	0	0	0	0	0	N N	N N	1,500	1,700,000	30,000	3,360,000	4,200,000		
		Willow Road Overpass	2	1	0	0	0	0	0	N N	N	1,500	1,700,000	30,000	3,360,000	4,200,000		
		County TT Interchange Totals:	31	25	0	1	0	0	3	0	0	8,200	4, 1, 1, 1, 1	\$2,080,000	\$23,170,000	4-1-9-1-		

#### Other Alternatives Considered



