Freeway Designation Alternatives

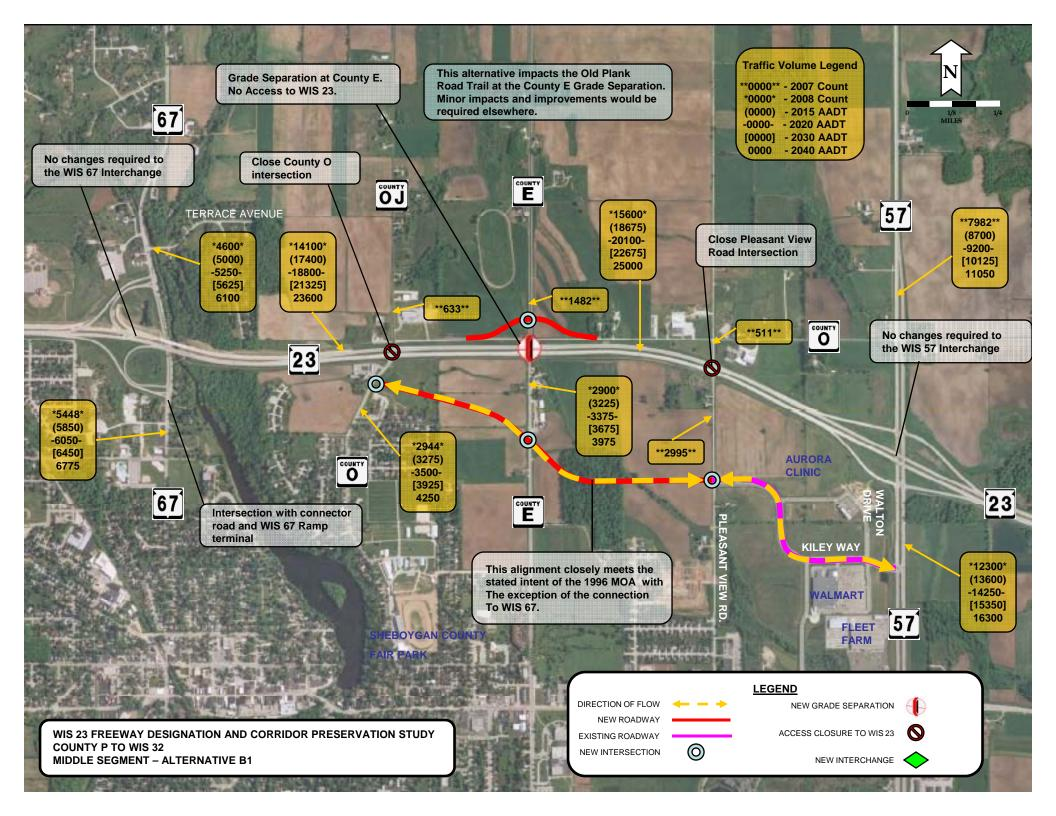


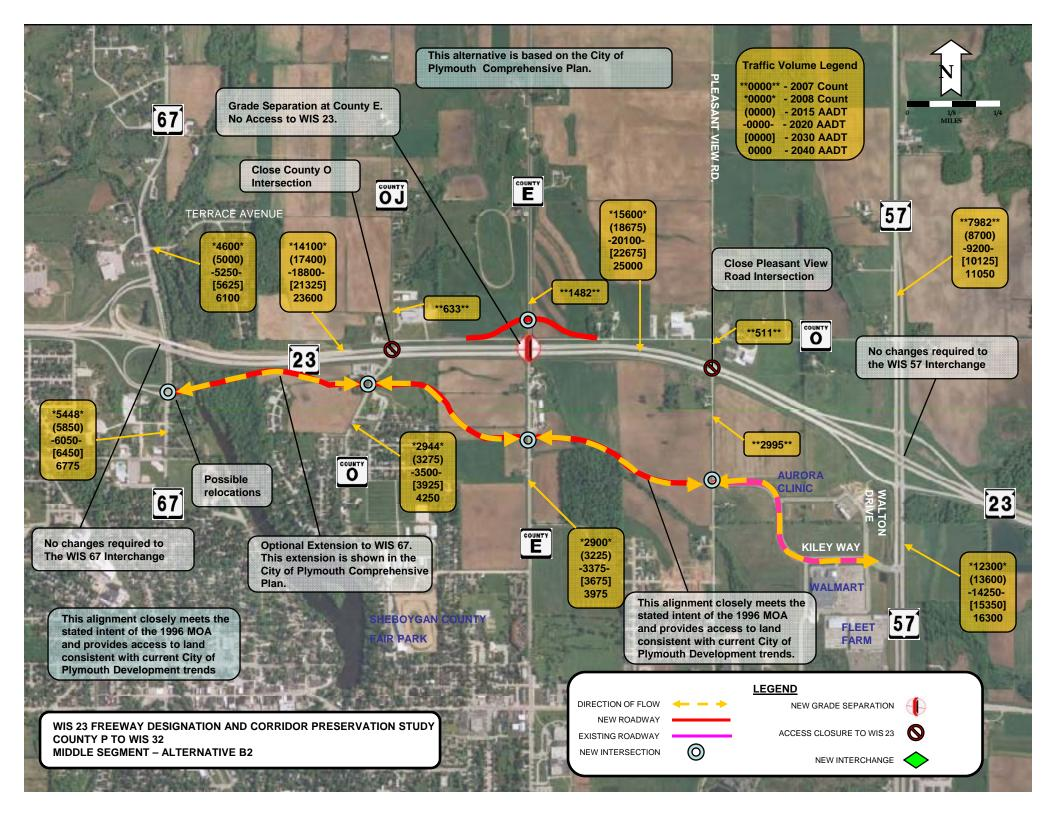
Middle Segment - WIS 67 to WIS 57

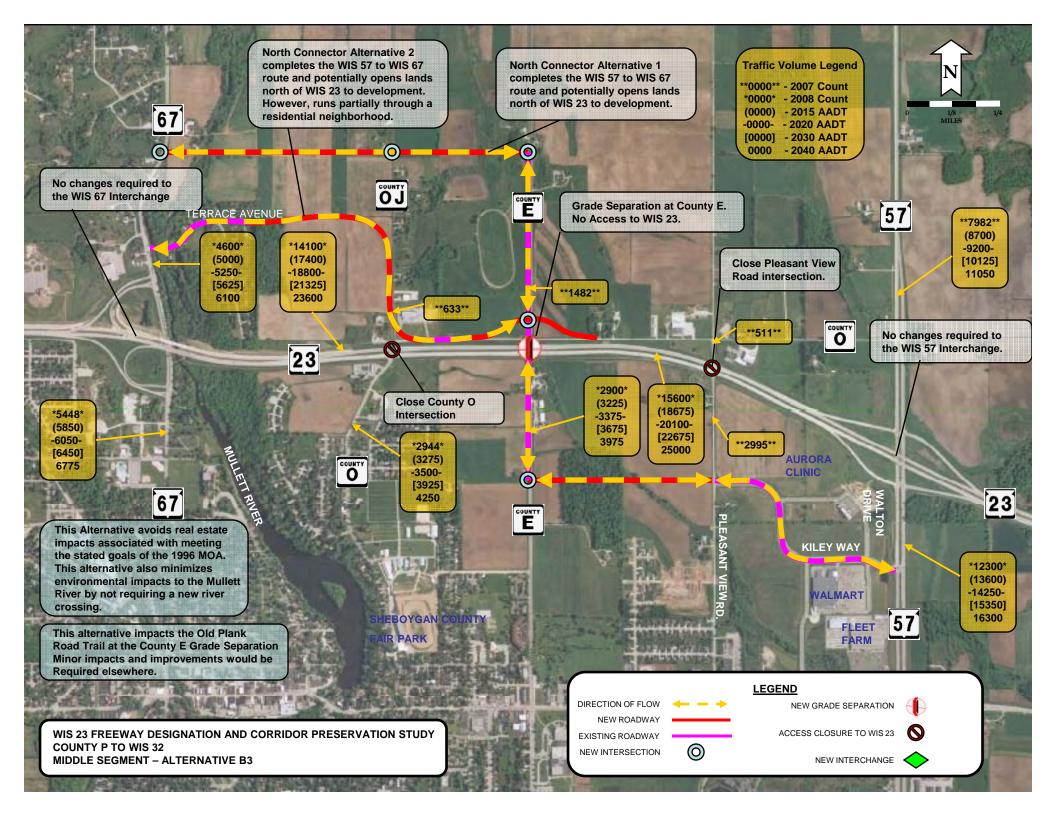
- 1996 Memorandum of Agreement
 - Overpass at County E, Intersection Closures at County O and Pleasant View
 - Connector Roadway from WIS 67 to WIS 57











Freeway Designation Alternatives

23

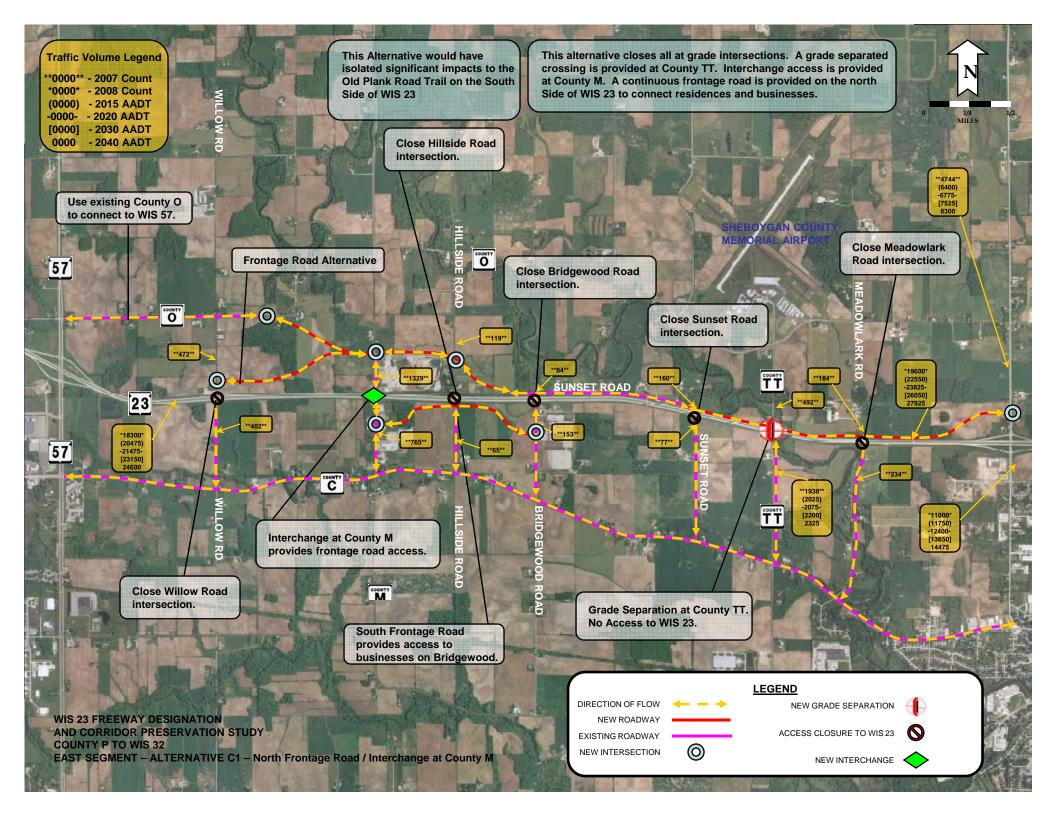
East Segment - East of WIS 57 to WIS 32

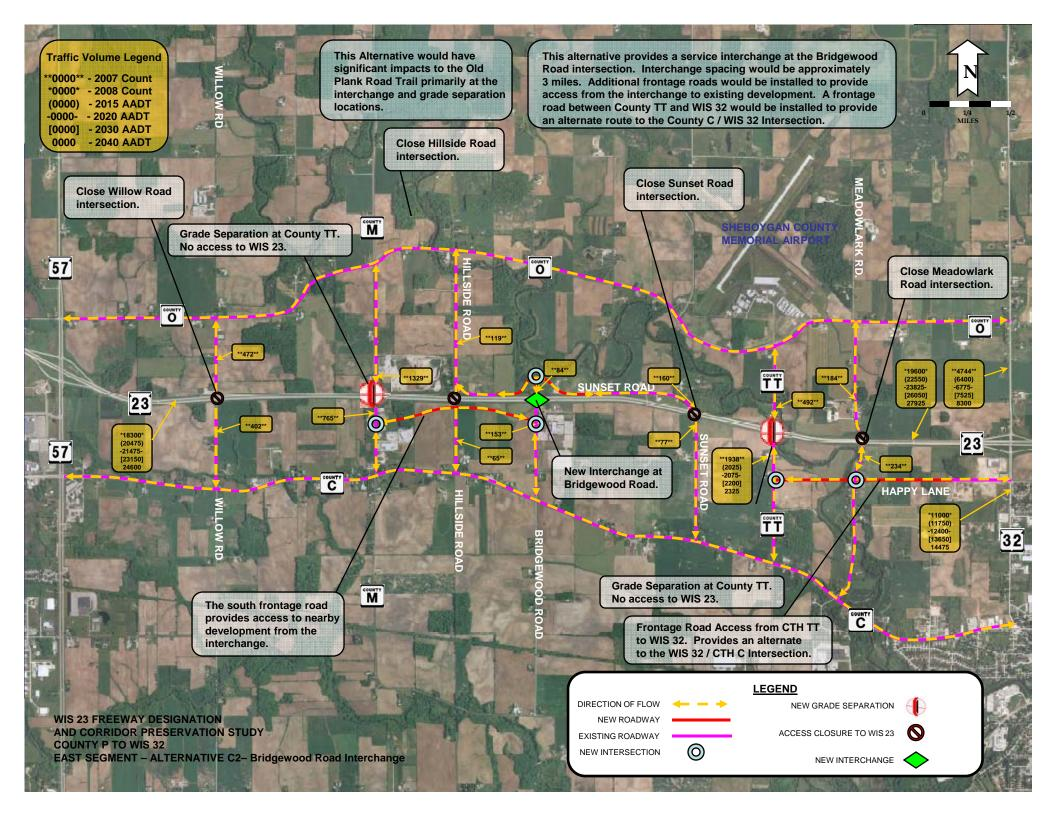
- Grade Separations
- New Interchange Location
- Intersection Closures
- Use of Existing Roadways

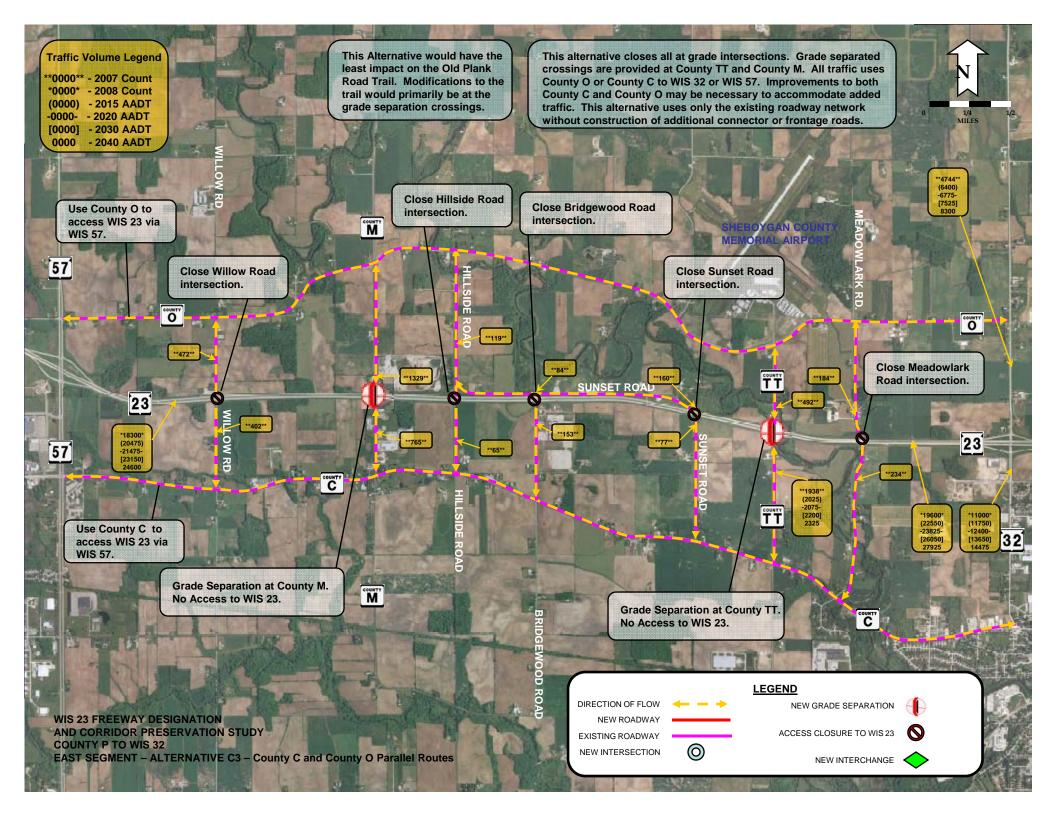




Wisconsin Department of Transportation







What's Next?

- Refinement of Alternatives
- Evaluation of Alternatives
- Alternative Selection
- Preliminary Engineering
- Environmental Assessment
- Freeway Mapping

