WIS 23 Freeway Designation and Corridor Preservation Plan Public Involvement Meeting July 25, 2016

County P to WIS 32 Sheboygan County

WisDOT Project ID 1440-19-00





Agenda

- Introductions
- Project Overview
- Final recommendations and interim improvements
 - West, Central, East Segments
- Traffic Impacts
- What's Next?



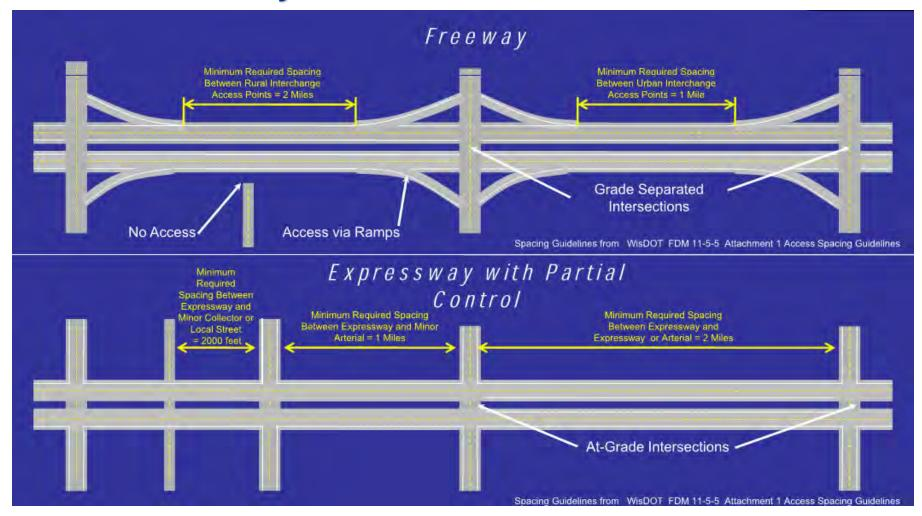
Project Overview

- Purpose
 - Develop a future plan to convert WIS 23 to a freeway
 - Serve the present and anticipated needs of the corridor
 - Prevent conflicts and costly development on lands needed for future highway right of way
- No projects are currently scheduled for construction
 - Projects will be scheduled when safety requires and funding is available



Project Purpose

What Is a Freeway?





Project Overview

- WisDOT Goals and Objectives
 - Preserve the public investment in WIS 23 by planning for long-term mobility and safety
 - Map the right of way necessary for conversion of WIS 23 to a freeway
 - Avoid and minimize local and environmental impacts
 - Work in a collaborative manner with local officials, stakeholders and the public throughout the study process
 - Protect multi-modal investments



Project Overview

- Right of way mapping
 - Designates existing property as a future right of way need
 - Requires landowners within the mapped areas to contact the department prior to construction of improvements in mapped areas
 - Helps local governments plan future development
 - Allows a conceptual freeway plan to be developed without scheduling construction projects



Project Overview Multi-Modal

- Old Plank Road Trail (OPRT)
 - Maintain connectivity
 - Upgrade to current standards where impacted by future projects
 - Signing to Meadowlark Trailhead
- Sheboygan Memorial Airport
 - Maintain/enhance access at County TT








Freeway Designation Segments



West Segment Central Segment

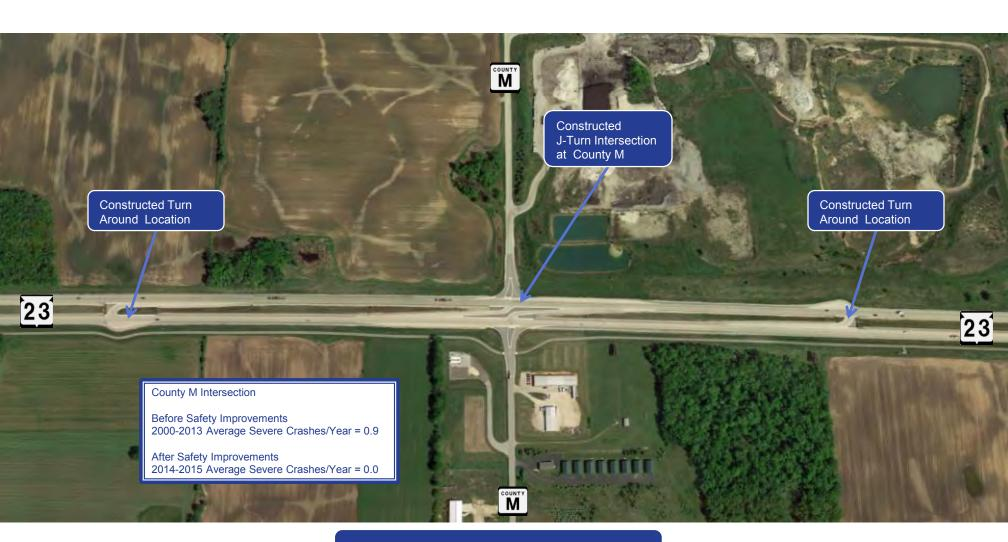
East Segment



Past Improvements - Central Segment County E, O and Pleasant View Right-In / Right-Out

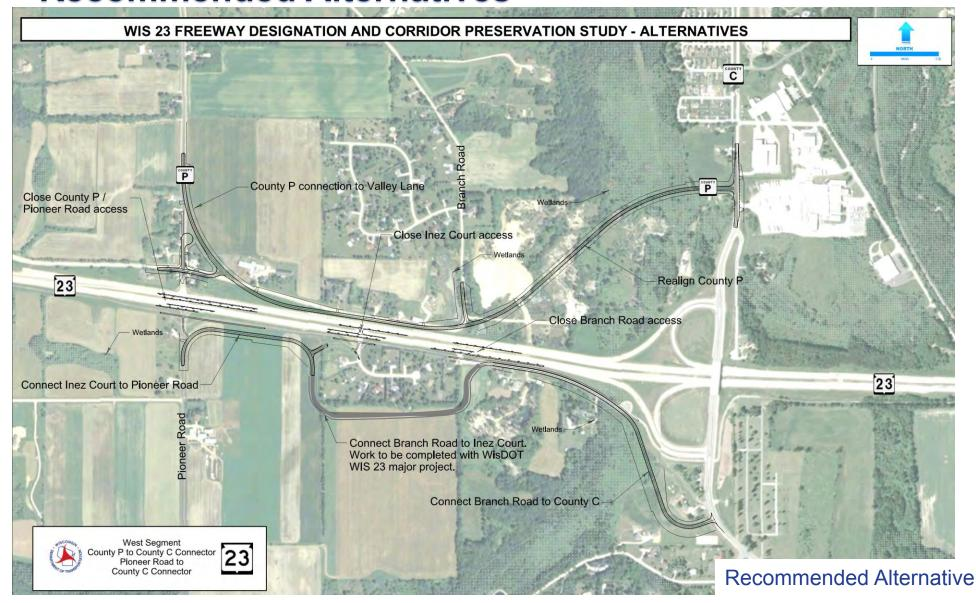


Past Improvements - East Segment County M J-Turn



Constructed in 2013

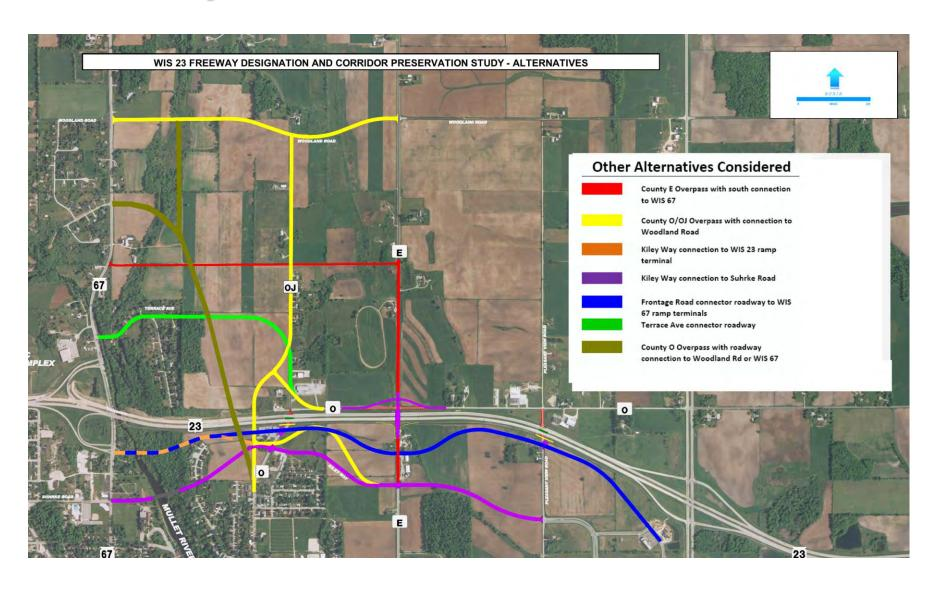
West Segment Freeway Designation Recommended Alternatives



West Segment Freeway Designation Recommended Alternatives



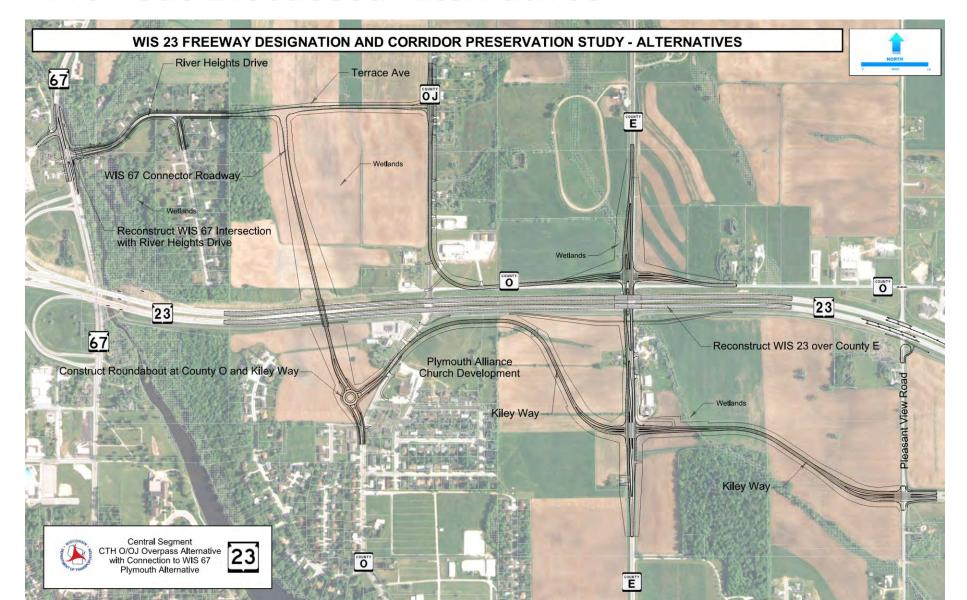
Central Segment Freeway Designation Previously Discussed Alternatives



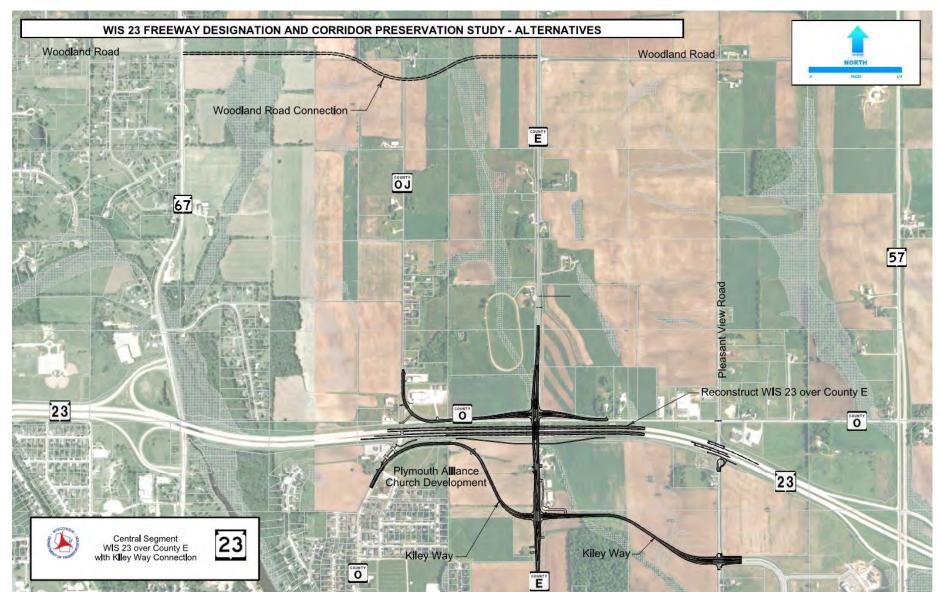
Central Segment Freeway Designation Previously Discussed Alternatives



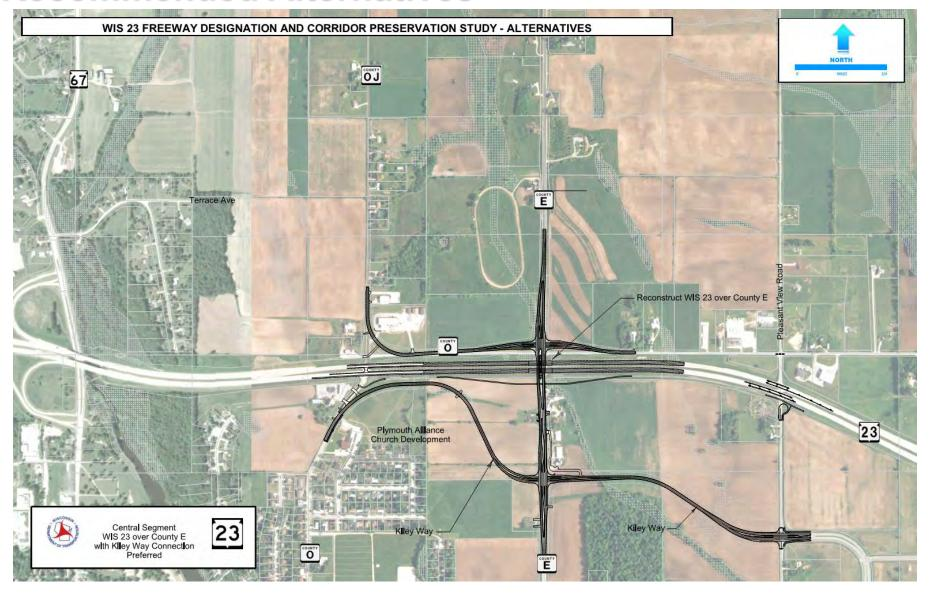
Central Segment Freeway Designation Previous Discussed Alternatives



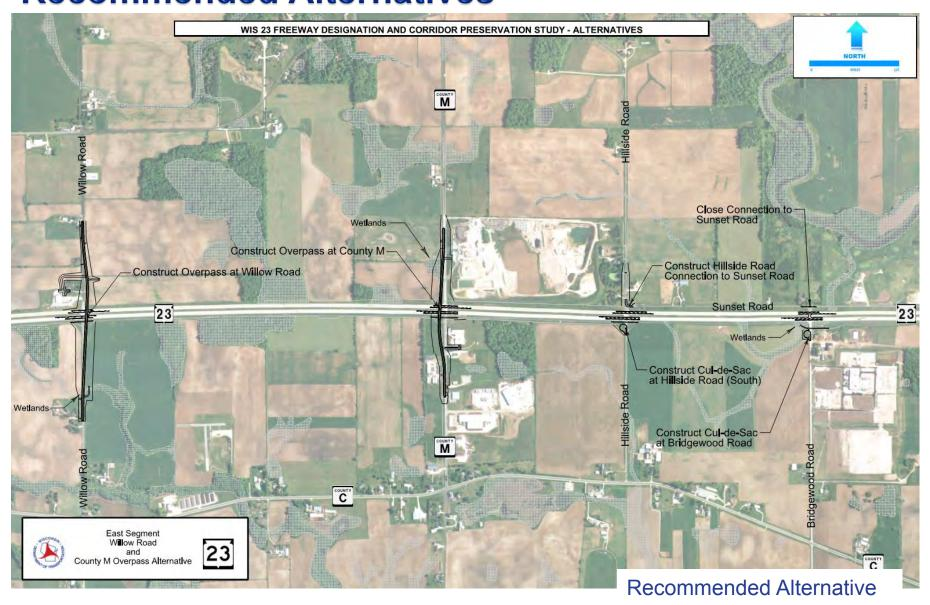
Central Segment Freeway Designation Previously Discussed Alternatives



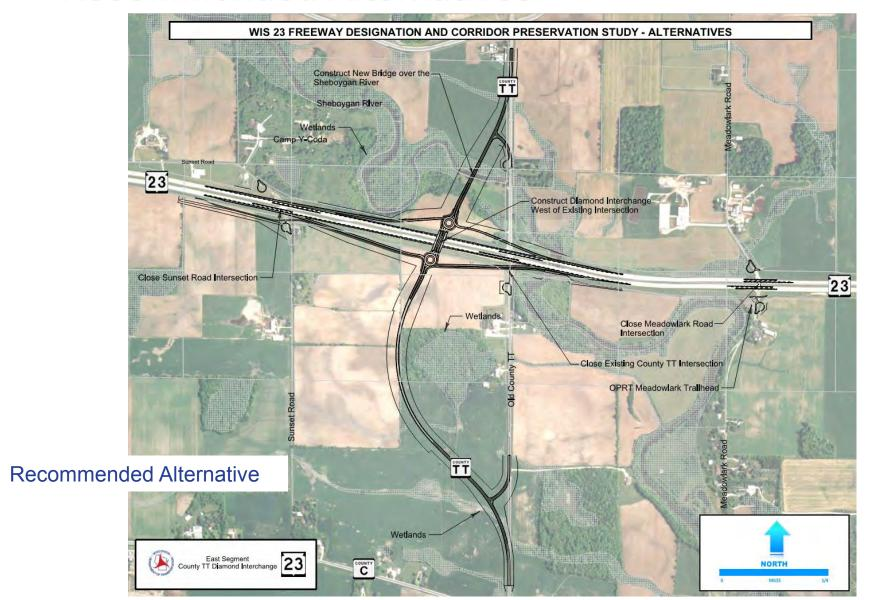
Central Segment Freeway Designation Recommended Alternatives



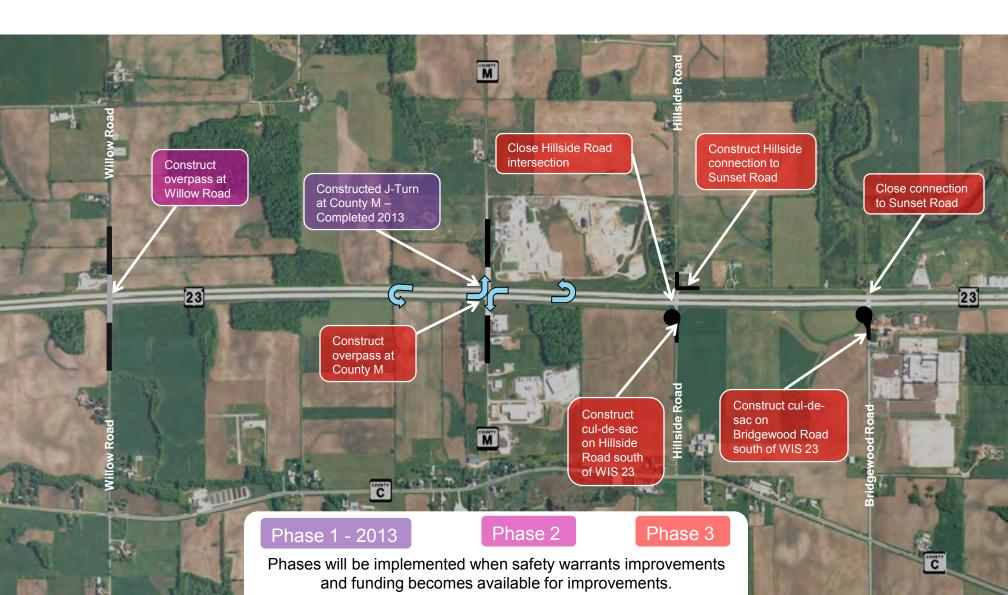
East Segment Freeway DesignationRecommended Alternatives



East Segment Freeway DesignationRecommended Alternatives



East Segment Freeway Designation Recommended Alternatives

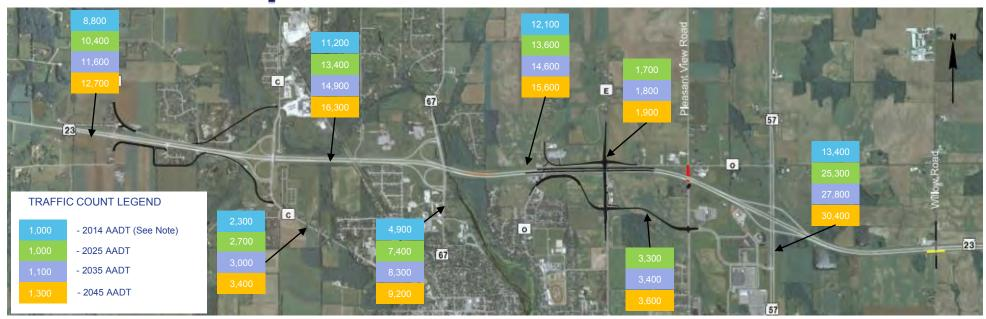


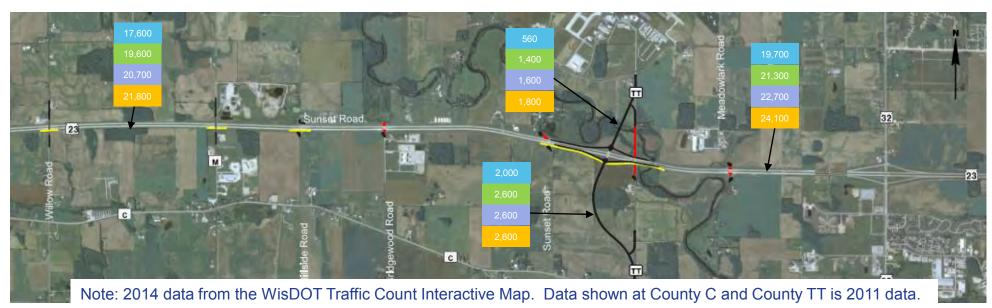
Traffic Impacts

- Traffic Pattern Changes
 - Anticipated Traffic Increases
 - WIS 57, County C, WIS 67 and County TT Interchanges
 - County O Between OJ and E
 - County E north of Kiley Way
 - Kiley Way Pleasant View to WIS 57
 - Anticipated Traffic Decreases
 - Branch Road
 - Pleasant View (north of Kiley Way)
 - Bridgewood Road
 - Meadowlark Road
 - Sunset Road
 - Hillside Road



Traffic Impacts





Impact AssessmentWest Segment Alternatives

			Impacts									
			Total New R/W Required	Farmland Impacts	Relocations	Relocations		Farms Severed	Wetland	Arch	Historical	Old Plank Road Trail
Location	Alternative	Alternative Segment	(Acres)	(Acres)	(Number)	(Number)	(Number)	(Number)	(Acres)	(Y or N)	(Y or N)	(Feet)
		Realignment of County P down Valley Lane to County C	11	1	0	0	0	0	2	N	N	0
	W2 North	County P/WIS 23 Intersection Closure	0.3	0	0	0	0	0	0	Arch (Y or N) (Y or N)	600	
West		North Connector Roadway Totals:	11	1	0	0	0	0		0	0	600
		Connecting Road from Pioneer Road to County C	10	6	0	0	0	0	1	N	N	1,500
Segment	W2 South	South Connector Roadway Totals:	10	6	0	0	0	0	1	0	0	1,500
		West Segment Totals:	21	7	0	0	0	0	3	0	0	2100

			Costs					
			Estimated Construction Estimated Bridge Estimated Real (including Total Project					
Location	Alternative	Alternative Segment	Structure	Estate	structures)	Including Delivery		
		Realignment of County P down Valley Lane to County C	0	260,000	3,120,000	4,139,200		
	W2 North	County P/WIS 23 Intersection Closure	0	5,200	187,200	234,000		
West		North Connector Roadway Totals:	0	\$265,200	\$3,307,200	\$4,373,200		
		Connecting Road from Pioneer Road to County C	0	218,400	2,631,200	3,484,000		
Segment	W2 South	South Connector Roadway Totals:	\$0	\$218,400	\$2,631,200	\$3,484,000		
		West Segment Totals:	\$0	\$483,600	\$5,938,400	\$7,857,200		



Impact Assessment Central Segment Alternatives

	Impacts											
Location	Alternative	Alternative Segment	Total New R/W Required (Acres)	Farmland Impacts (Acres)		Relocations	Farm Relocations (Number)	Farms Severed (Number)	Wetland (Acres)	Arch (Y or N)	Historical (Y or N)	Old Plank Road Trail (Feet)
		Kiley Way -County O and Pleasant View Road	20	15	0	0	0	4	1	N	N	0
		STH 23 over County E	3	12	0	0	0	0	2	N	Υ	2175
		County O Realignment	3	4	0	0	0	0	1	N	N	0
	C1	WIS 23/County O Intersection Closure	0	0	0	0	0	0	ms red Wetland Arch (Y or N) (N or N) (N	600	
		WIS 23/Pleasant View Rd Intersection Closure	0	0	0	0	0	0		N	600	
		Kiley Way - County OJ to Pleasant View Totals:	26	30	0	0	0	4	4	0	0	3375
		Kiley Way - WIS 67 to Pleasant View Road	25	18	1	1	1	4	3	N	N N 0 N N 0 N Y 2175	
		County O Realignment	4	4	0	0	0	0	1	N		0
		STH 23 over County E	3	12	0	0	0	0	2	N	Y	2175
Central	C2	WIS 23/County O Intersection Closure	0	0	0	0	0	0	0	N	N	600
Segment		WIS 23/Pleasant View Rd Intersection Closure	0	0	0	0	0	0	0	N	N	600
Segment		Kiley Way - South Connection (Mullet Bridge) Totals:	32	33	1	1	1	4	(Acres)	0	3375	
		Kiley Way -County O and Pleasant View Road	20	15	0	0	0	4	1	N	N	0
		River Heights Drive Connection - County O over Wis 23	21	18	0	0	0	3	3	N	Υ	500
		County O Realignment	3	4	0	0	0	0	1	N	N	0
		STH 23 over County E	3	12	0	0	0	0	2	N	Y	2175
	СЗ	WIS 23/County O Intersection Closure	0	0	0	0	0	0				600
		WIS 23/Pleasant View Rd Intersection Closure	0	0	0	0	0	0	0	Yor N (Yor N Yor N Yor N N N N N N N N N N	N	600
		River Heights Drive Connection - County O over WIS 23 Totals:	48	48	0	0	0	7	7	0	0	3875



Impact AssessmentCentral Segment Alternatives

			Costs							
Location	Alternative	Alternative Segment	Estimated Bridge Structure	Estimated Real Estate	Estimated Construction (including structures)	Total Project Including Delivery				
		Kiley Way -County O and Pleasant View Road	0	286,000	2,870,400	3,848,000				
		STH 23 over County E	1,186,640	520,000	14,115,631	18,304,959				
		County O Realignment	0	36,400	1,518,400	1,918,800				
	C1	WIS 23/County O Intersection Closure	0	5,200	187,200	234,000				
		WIS 23/Pleasant View Rd Intersection Closure	0	5,200	187,200	234,000				
		Kiley Way - County OJ to Pleasant View Totals:	\$1,186,640	\$852,800	\$18,878,831	\$24,539,759				
		Kiley Way - WIS 67 to Pleasant View Road	7,020,000	1,430,572	13,218,400	17,841,772				
		County O Realignment	0	36,400	1,518,400	1,918,800				
		STH 23 over County E	1,186,640	520,000	14,115,631	18,304,959				
Central	C2	WIS 23/County O Intersection Closure	0	5,200	187,200	234,000				
Segment		WIS 23/Pleasant View Rd Intersection Closure	0	5,200	187,200	234,000				
Segment		Kiley Way - South Connection (Mullet Bridge) Totals:	S8.206.640	\$1,997,372	\$29,226,831	\$38,533,531				
		Kiley Way -County O and Pleasant View Road	0	286,000	2,870,400	3,848,000				
		River Heights Drive Connection - County O over Wis 23	2,777,840	780,000	13,035,248	17,203,360				
		County O Realignment	0	36,400	1,518,400	1,918,800				
		STH 23 over County E	1,186,640	520,000	14,115,631	18,304,959				
	С3	WIS 23/County O Intersection Closure	0	5,200	187,200	234,000				
	"	WIS 23/Pleasant View Rd Intersection Closure	0	5,200	187,200	234,000				
		River Heights Drive Connection - County O over WIS 23 Totals:	\$3,964,480	\$1,632,800	\$31,914,079	\$41,743,119				

*Cost estimates are based on 2016 dollar values



Impact Assessment East Segment Alternative

			Impacts									
				Impacts		Relocations		Farms Severed			(Y Historical	
Location	Alternative	Alternative Segment	(Acres)	(Acres)	(Number)	(Number)	(Number)	(Number)	(Acres)	or N)	(Y or N)	(Feet)
		County TT Interchange	51	23	0	0	0	0	3	N	N	2,800
		WIS 23/Meadowlark Road Intersection Closure	0.2	0	0	0	0	0	0	N	N	600
		WIS 23/Sunset Road Intersection Closure	4	0	0	0	0	0	0	N	N	600
East		WIS 23/Bridgewood Road Intersection Closure	0.1	0	0	0	0	0	0	N	N	600
	E4	WIS 23/Hillside Road Intersection Closure	1	0	0	0	0	0	0	N	N	600
Segment		County M Overpass	7	1	0	0	0	0	0	(Y or N) (Y or N)	1,500	
		Willow Road Overpass	10	1	0	0	0	0	0	N	N	1,500
		East Segment Totals:	73	25	0	0	0	0	3	0	0	8,200

			Costs						
			Estimated Construction						
	A 14 4	Albania stina Cammant	Estimated Bridge Structure		(including	Total Project Including Delivery			
Location	Alternative	Alternative Segment		Estate	structures)				
		County TT Interchange	7,020,000	648,960	16,359,200	19,286,592			
		WIS 23/Meadowlark Road Intersection Closure	0	5,200	187,200	234,000			
		WIS 23/Sunset Road Intersection Closure	0	20,000	187,200	234,000			
East		WIS 23/Bridgewood Road Intersection Closure	0	5,200	187,200	234,000			
	E4	WIS 23/Hillside Road Intersection Closure	0	5,200	187,200	234,000			
Segment		County M Overpass	1,768,000	31,200	3,494,400	4,368,000			
		Willow Road Overpass	1,768,000	31,200	3,494,400	4,368,000			
		East Segment Totals:	\$10,556,000	\$746,960	\$24,096,800	\$28,958,592			





What's Next?

- Preliminary engineering
- Environmental analysis
- Mapping of right of way
- Public Hearing
 - Tentative: Fall 2016









Project Contacts / Information

- Natasha Gwidt WisDOT Project Manager
 - Phone (920) 492-4125
 - Email Natasha.Gwidt@dot.wi.gov
- Project Information Website
 - http://www.dot.wisconsin.gov/projects/ne.htm
 - Go to the WIS 23 Corridor Preservation Study button

