

PROJECT PLAT FOR PROJECT

R16W

1

Ē

63

Martell

Rush

6

83571

720TH AVE

36

1

45TH AV

Cr.

480TH AVE

NOTES:

RIGHT-OF-WAY BOUNDARIES ARE DEFINED WITH COURSES OF THE PERIMETER OF THE HIGHWAY LANDS REFERENCED TO THE U.S. PUBLIC LAND SURVEY SYSTEM OR OTHER "SURVEYS" OF PUBLIC RECORD.

REFERENCE LINES.

T27N

END

T26N

PROJECT

A TEMPORARY LIMITED EASEMENT (TLE) IS A RIGHT FOR CONSTRUCTION PURPOSES, AS DEFINED HEREIN. INCLUDING THE RIGHT TO OPERATE NECESSARY EQUIPMENT THEREON, THE RIGHT OF INGRESS AND EGRESS, AS LONG AS REQUIRED FOR SUCH PUBLIC PURPOSE, INCLUDING THE RIGHT TO PRESERVE, PROTECT, REMOVE, OR PLANT THEREON ANY VEGETATION THAT THE HIGHWAY AUTHORITIES MAY DEEM DESIRABLE. ALL (TLEs) ON THIS PLAT EXPIRE AT THE COMPLETION OF THE CONSTRUCTION PROJECT FOR WHICH THIS INSTRUMENT IS GIVEN

PROPERTY LINES SHOWN ON THIS PLAT ARE DRAWN FROM DATA DERIVED FROM MAPS AND DOCUMENTS OF PUBLIC RECORD AND/OR EXISTING OCCUPATIONAL LINES. THIS PLAT MAY NOT BE A TRUE REPRESENTATION OF EXISTING PROPERTY LINES, EXCLUDING RIGHT-OF-WAY, AND SHOULD NOT BE USED AS A SUBSTITUTE FOR AN ACCURATE FIELD SURVEY

INFORMATION FOR THE BASIS OF EXISTING HIGHWAY RIGHT-OF-WAY POINTS OF REFERENCE AND ACCESS CONTROL ARE LISTED ON THE TPP DETAIL PAGES.

4

THE NOTES, CONVENTIONAL SIGNS, AND ABBREVIATIONS ARE ASSOCIATED WITH EACH TRANSPORTATION 8070-03-20

POSITIONS SHOWN ON THIS PLAT ARE WISCONSIN COORDINATE REFERENCE SYSTEM COORDINATES (WISCRS), PIERCE COUNTY, NAD83 (2011) IN US SURVEY FEET, VALUES SHOWN ARE GRID COORDINATES. GRID BEARINGS, AND GRID DISTANCES. GRID DISTANCES MAY BE USED AS GROUND DISTANCES

ALL NEW RIGHT-OF-WAY MONUMENTS WILL BE TYPE 2 (TYPICALLY ¾" X 24" IRON REBARS), UNLESS OTHERWISE NOTED, AND WILL BE PLACED PRIOR TO THE COMPLETION OF THE PROJECT

ALL RIGHT-OF-WAY LINES DEPICTED IN THE NON-ACQUISITION AREAS ARE INTENDED TO RE-ESTABLISH EXISTING RIGHT-OF-WAY LINES AS DETERMINED FROM PREVIOUS PROJECTS, OTHER RECORDED DOCUMENTS, OR FROM CENTERLINE OF EXISTING PAVEMENTS.

DIMENSIONING FOR THE NEW RIGHT-OF-WAY IS MEASURED ALONG AND PERPENDICULAR TO THE NEW

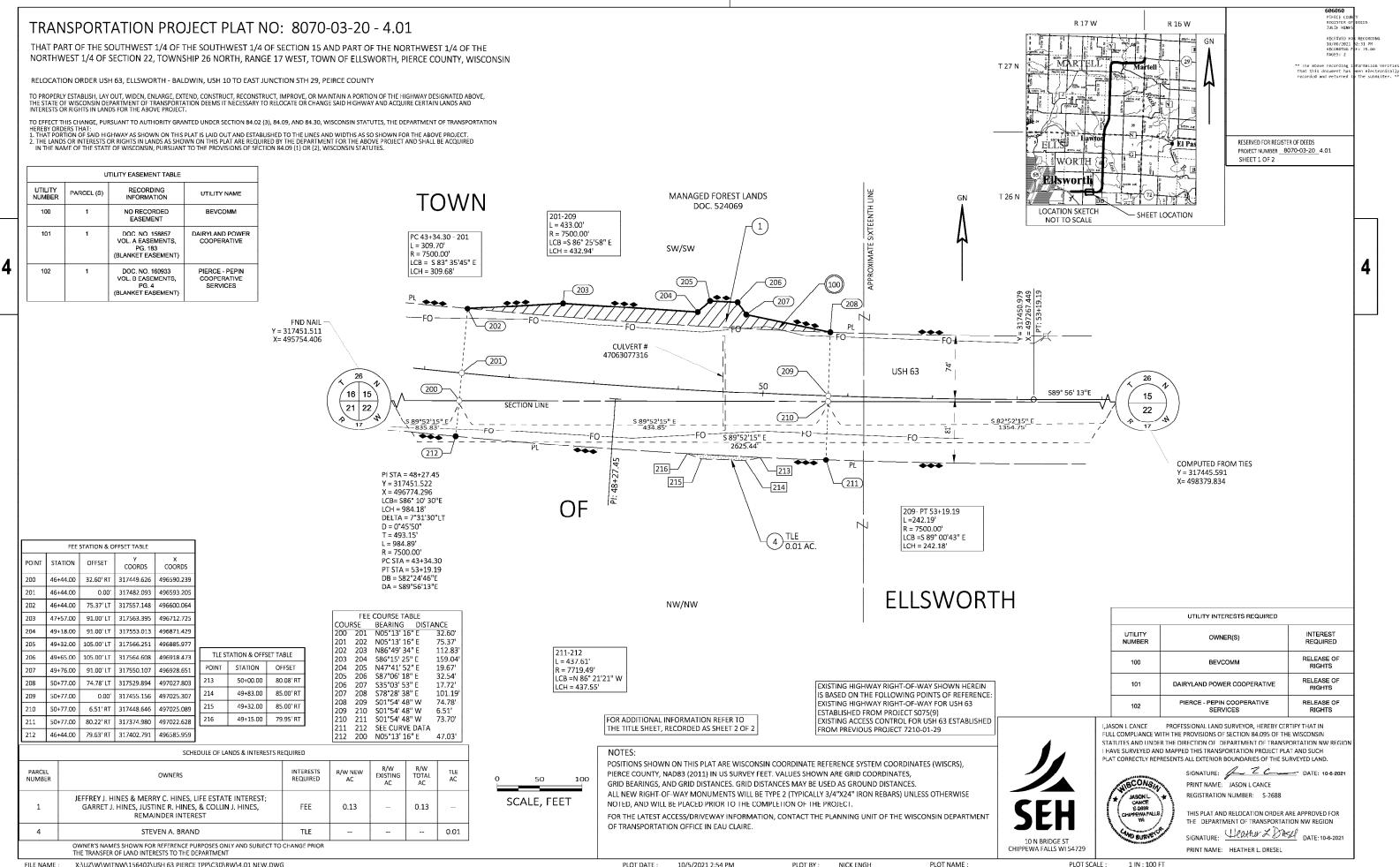
FOR THE LATEST ACCESS/DRIVEWAY INFORMATION. CONTACT THE PLANNING UNIT OF THE WISCONSIN DEPARTMENT OF TRANSPORTATION OFFICE IN EAU CLAIRE.

PARCEL IDENTIFICATION NUMBERS MAY NOT POINT TO ALL AREAS OF ACQUISITION, AS NOTED ON THE SCHEDULE OF LANDS & INTERESTS REQUIRED.

> SHEET 2 OF 2 AMENDMENT NO:

APPRAISAL PLAT DATE :

PROJECT NUMBER 8070-03-20 - 4 01



X:\UZ\W\WITNW\156402\USH 63 PIERCE TPP\C3D\RW\4.01 NEW.DWG EILE NAME ·

APPRAISAL PLAT DATE : 09/24/2021

TRANSPORTATION PROJECT PLAT NO: 8070-03-20 - 4.02

THAT PART OF THE NORTHEAST 1/4 OF THE SOUTHEAST 1/4 OF SECTION 3, TOWNSHIP 26 NORTH, RANGE 17 WEST, TOWN OF ELLSWORTH, AND THAT PART OF THE NORTHWEST 1/4 OF THE SOUTHWEST 1/4 OF SECTION 35, TOWNSHIP 27 NORTH, RANGE 17 WEST, TOWN OF MARTELL, ALL IN PIERCE COUNTY, WISCONSIN

RELOCATION ORDER USH 63, ELLSWORTH - BALDWIN, USH 10 TO EAST JUNCTION STH 29, PEIRCE COUNTY

TO PROPERLY ESTABLISH, LAY OUT, WIDEN, ENLARGE, EXTEND, CONSTRUCT, RECONSTRUCT, IMPROVE, OR MAINTAIN A PORTION OF THE HIGHWAY DESIGNATED ABOVE, THE STATE OF WISCONSIN DEPARTMENT OF TRANSPORTATION DEEMS IT NECESSARY TO RELOCATE OR CHANGE SAID HIGHWAY AND ACQUIRE CERTAIN LANDS AND INTERESTS OR RIGHTS IN LANDS FOR THE ABOVE PROJECT.

TO EFFECT THIS CHANGE, PURSUANT TO AUTHORITY GRANTED UNDER SECTION 84.02 (3), 84.09, AND 84.30, WISCONSIN STATUTES, THE DEPARTMENT OF TRANSPORTATION HEREBY ORDERS THAT:

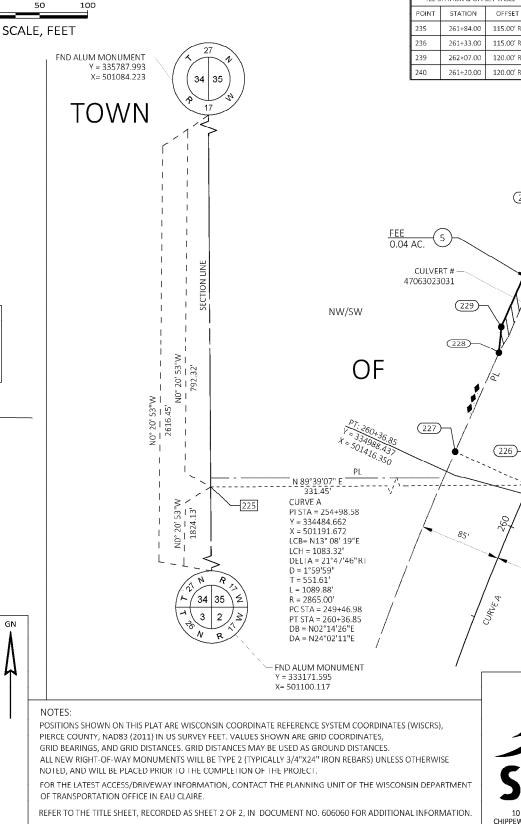
- REBY ORDERS THAT: THAT PORTION OF SAID HIGHWAY AS SHOWN ON THIS PLAT IS LAID OUT AND ESTABLISHED TO THE LINES AND WIDTHS AS SO SHOWN FOR THE ABOVE PROJECT. THE LANDS OR INTERESTS OR RIGHTS IN LANDS AS SHOWN ON THIS PLAT ARE REQUIRED BY THE DEPARTMENT FOR THE ABOVE PROJECT AND SHALL BE ACQUIRED IN THE NAME OF THE STATE OF WISCONSIN, PURSUANT TO THE PROVISIONS OF SECTION 84.09 (1) OR (2), WISCONSIN STATUTES.

FND ALUM MONUMENT -Y = 330673.220 X= 501044.880 TOWN GN 4 NE/SE NW/SW EXISTING HIGHWAY RIGHT-OF-WAY SHOWN HEREIN IS BASED ON THE FOLLOWING POINTS OF REFERENCE: XISTING HIGHWAY RIGHT-OF-WAY FOR USH 65' 63 ESTABLISHED FROM PROJECT S075(9) EXISTING ACCESS CONTROL FOR USH 63 ESTABLISHED FROM PREVIOUS PROJECT 7210-01-29 STRUCTURE # ≥, B-47-0029 ≥ł 01°15'50" 2650.55' FEE COURSE TABLE BEARING DISTANCE COURSE 219-220 N89° 55' 55"W 61.46 (223) 224 20-223 N01° 29' 53"E S88° 32' 11"E 51.41' 61.24' (217) 23-224 222 TLE S88° 32' 11"E 2.74' 224-217 0.02 AC. ≥ 217-218 S01° 27' 49"W 49.85' 218-219 N89° 55' 55"W 2.57 $(01^{\circ}15')$ (49.9)(219)-ΡL SIXTEENTH LINE 221 (220) TLE STATION & OFFSET TABLE 218) POINT STATION OFFSET OF 221 203+57.23 79.01' LT 80' S1° , 75' 222 203+93.00 81.00' LT SE/NE SW/SW $\geq l$ 202 <u>1115</u> FEE STATION & OFFSET TABLE 63 **ELLSWORTH** JSH STATION OFFSET X COORDS POINT COORDS 329398.095 501019 486 217 204+09.00 0.00' 218 203+59.15 0.00' 329348.260 501018.21 R 17 W R 16 W 203+59.09 2.57' LT 329348.265 501015.64 329348.338 500954.18 203+57.59 64.01' LT 220 GN 204+09.00 63.98' LT 329399.729 500955.53 223 224 204+09.00 2.74' LT 329398.165 501016.746 3 2 MAL T 27 N 10 11 FND ALUM MONUMENT Y = 328023.310 X= 500986.410 NOTES: 2 ELIS EL Pa WORT T 26 N Ellsworth X DD LOCATION SKETCH └─ SHEET LOCATIONS NOT TO SCALE

SCHEDULE OF LANDS & INTERESTS REQUIRED R/W EXISTING AC R/W TOTAL AC PARCEL INTERESTS R/W NEW OWNERS TLE AC NUMBER REQUIRED AC 0.02 CAROL A. GILBERSON TLE 3 0.10 0.12 5 GLEN L. HANSON & LOURDES FLORES HANSON FEE/TLE 0.10

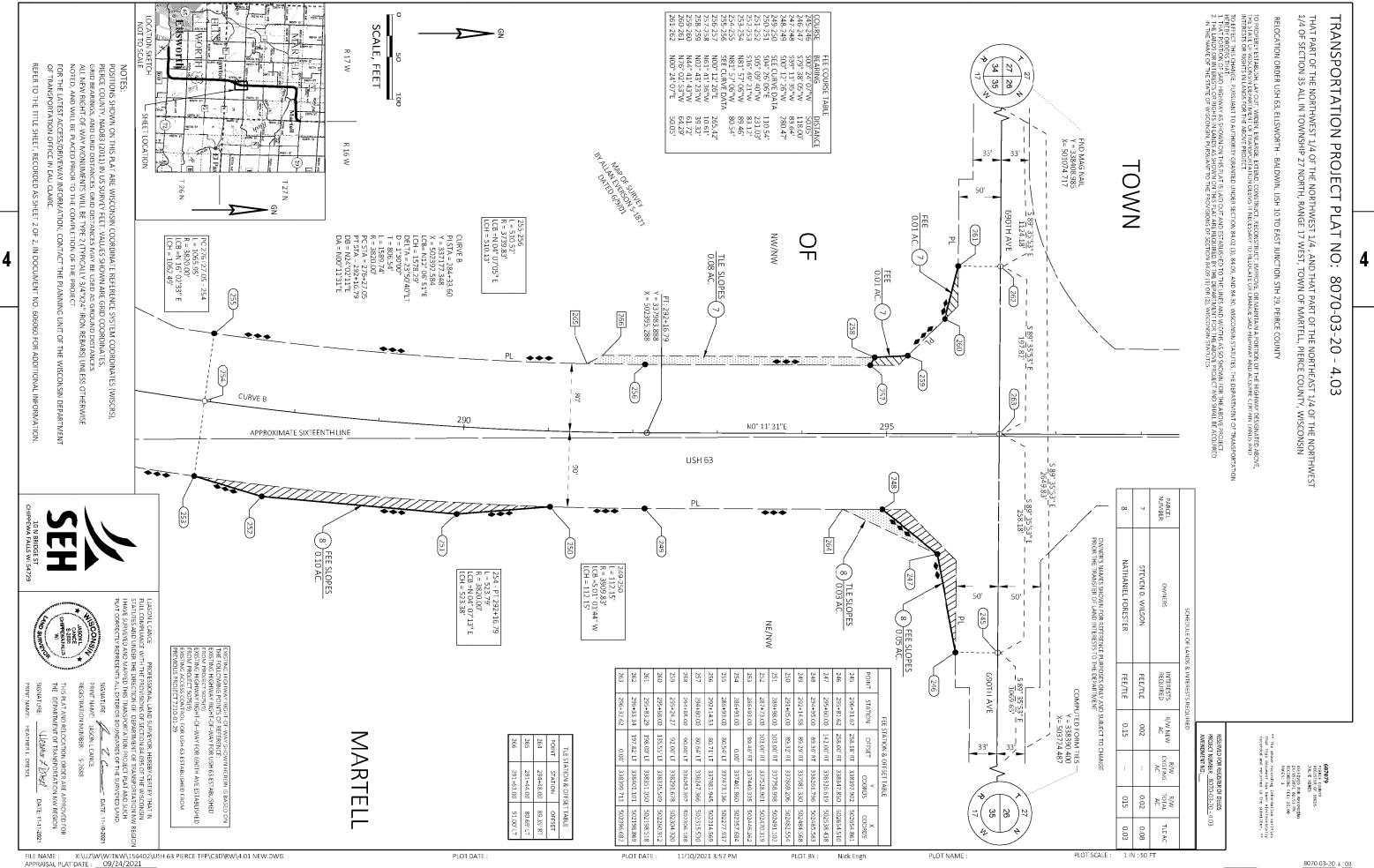
TLE STATION & OFFSET TABI

OWNER'S NAMES SHOWN FOR REFERENCE PURPOSES ONLY AND SUBJECT TO CHANGE PRIOR THE TRANSFER OF LAND INTERESTS TO THE DEPARTMENT



						n	
		FEE	STATION & OF	FSET TABLE			
	POINT	STATION	OFFSET	COORDS	X COORDS	607233 PIERCE COUNTY REGISTER OF DEEDS	
	226	260+47.00	0.00'	334997.702	501420.483	DULTE HTNES RECEIVED FOR RECORDING	
	227	260+47.00	84.21'LT	335032.004	501343.572	11/22/2021 09:07 AM RECORDING F⊢E: 25.00	
	228	261+59.00	84.28' LT	335134.320	501389.129	PAGES: 1 ** The above recording information verifies	
	229	261+89.00	95.00' LT	335166.084	501391.560	that this document has been electronically recorded and returned to the submitter. **	
	230	263+22.00	95.00' LT	335287.552	501445.733		
BLE	231	263+56.00	84.40' LT	335314.286	501469.262		
SET	232	263+56.00	0.00' RT	335279.908	501546.344	RESERVED FOR REGISTER OF DEEDS	
00' RT	233	263+56.00 262+23.00	80.60' RT 80.68' RT	335247.079 335125.579	501619.954 501565.854	PROJECT NUMBER 8070-03-20 - 4.02	
00' RT	234	261+84.00	115.00' RT	335075.981	501581.313	AMENDMENT NO:	
00' RT	236	261+33.00	115.00' RT	335029.404	501560.540	HEREIN IS BASED ON THE FOLLOWING POINTS	
00' RT	237	261+13.00	80.75' RT	335025.090	501521.111	OF REFERENCE: EXISTING HIGHWAY RIGHT-OF-WAY FOR USH	
	238	260+47.00	80.79' RT	334964.797	501494.264	63 ESTABLISHED FROM PROJECT S075(9) EXISTING ACCESS CONTROL FOR USH 63	
	L					ESTABLISHED FROM PREVIOUS PROJECT 7210-01-29	
		1		/			
						GN A	
(23	31)-	, 🌒		/		/ 4	
		2		1			
(230		4	· · · · ·				
	$\langle \mathbf{\Lambda} \rangle$	/			232) /		
	Λ		/		. /	Î I I	
	X^{\prime}						
. 1	(y		1			-(233)	
A.	У	0			/1		
AV		H.			/1		
(Y)	*	5	/		61		
Y		. /	/	ā			
y		`\./	(22)				
		×.	(234				
		3.17		Τ			
	N24°	š/	<i></i> //	AIN.	<u> </u>	, I	
	124	/	\checkmark	A	239		
	1	, ,	i	1111/27	235		
			Δ				
6)		(237	Μ				
	/		7		236		
<u>```</u> }/	/			× \2	40	5 FEE	
Þ			11			0.06 AC.	
		· · · · · ·			$-(5)\frac{112}{0.12}$	<u>SLOPES</u> AC.	
4			238	2	-	FEE COURSE TABLE	
/			-(230	2	COU 226-		
	20.				227-	228 N24° 00' 06"E 112.00'	
	30'				228- 229-		
		\prec			230-	231 N41° 21' 03"E 35.61'	
	/	/			231- 232-	233 S65° 57' 49"E 80.60'	
		N/	1 A R	TELL	233- 234 -		
	i	1 V			235		
	/				236-		
					237- 238-		
		1.	JASON L CAN	CE PROFE	ESSIONAL LAND	SURVEYOR, HEREBY CERTIFY THAT IN	
		F	ULL COMPLIA	NCE WITH THE	PROVISIONS O	F SECTION 84.095 OF THE WISCONSIN	
1		I	HAVE SURVEY	ED AND MAPP	ED THIS TRANSI	PORTATION PROJECT PLAT AND SUCH	
		P	LAT CORRECT	LY REPRESENTS		BOUNDARIES OF THE SURVEYED LAND.	
			APPENDED OF	No	SIGNATURE:	2	
			WISCO MISCO	N		JASON L CANCE N NUMBER: S-2688	
			ASU GAN S-26	CE 30			
	7 H			AFALLS		D RELOCATION ORDER ARE APPROVED FOR MENT OF TRANSPORTATION NW REGION	
			LAND SL	EVEY		Ulearther & DASEL DATE: 11-18-2021	
	RIDGE ST ALLS WI 5		- 10 St.			HEATHER L. DRESEL	
		PLOT SCALE	· 1 IN	· 50 FT	,		

PLOT NAME ·



TRANSPORTATION PROJECT PLAT NO: 8070-03-20 - 4.04

THAT PART OF THE NORTHEAST 1/4 OF THE SOUTHWEST 1/4, AND THAT PART OF THE SOUTHWEST 1/4 OF THE NORTHEAST 1/4 OF SECTION 14 TOWNSHIP 27 NORTH, RANGE 17 WEST, TOWN OF MARTELL, PIERCE COUNTY, WISCONSIN

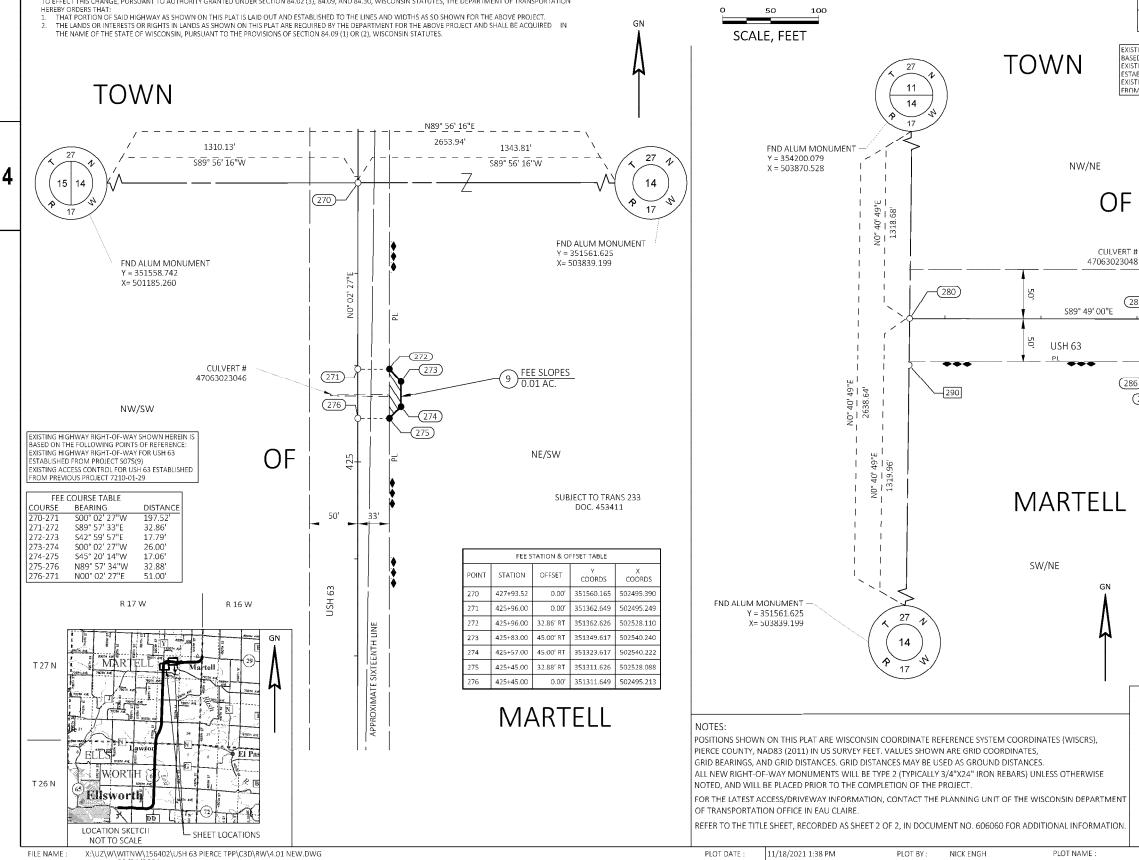
RELOCATION ORDER USH 63, ELLSWORTH - BALDWIN, USH 10 TO EAST JUNCTION STH 29, PEIRCE COUNTY

TO PROPERLY ESTABLISH, LAY OUT, WIDEN, ENLARGE, EXTEND, CONSTRUCT, RECONSTRUCT, IMPROVE, OR MAINTAIN A PORTION OF THE HIGHWAY DESIGNATED ABOVE, THE STATE OF WISCONSIN DEPARTMENT OF TRANSPORTATION DEEMS IT NECESSARY TO RELOCATE OR CHANGE SAID HIGHWAY AND ACQUIRE CERTAIN LANDS AND INTERESTS OR RIGHTS IN LANDS FOR THE ABOVE PROJECT.

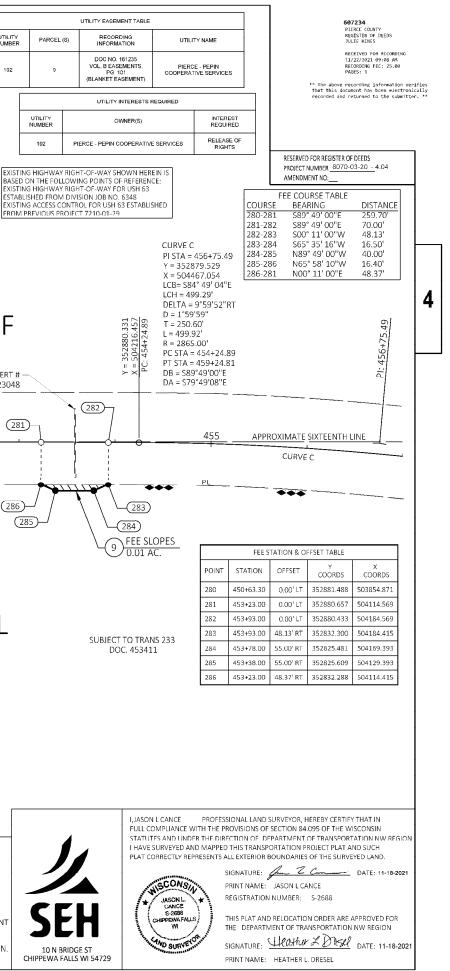
TO EFFECT THIS CHANGE, PURSUANT TO AUTHORITY GRANTED UNDER SECTION 84.02 (3), 84.09, AND 84.30, WISCONSIN STATUTES, THE DEPARTMENT OF TRANSPORTATION

	SCHEDULE OF LANDS & INTERESTS REQUIRED										
PARCEL NUMBER	OWNERS	INTERESTS REQUIRED	R/W NEW AC	R/W EXISTING AC	R/W TOTAL AC	TLE AC					
9	WIFF FARMS, INC.	FEE	0.02		0.02						

OWNER'S NAMES SHOWN FOR REFERENCE PURPOSES ONLY AND SUBJECT TO CHANGE PRIOR THE TRANSFER OF LAND INTERESTS TO THE DEPARTMENT



APPRAISAL PLAT DATE : 09/24/2021



UTILITY

102

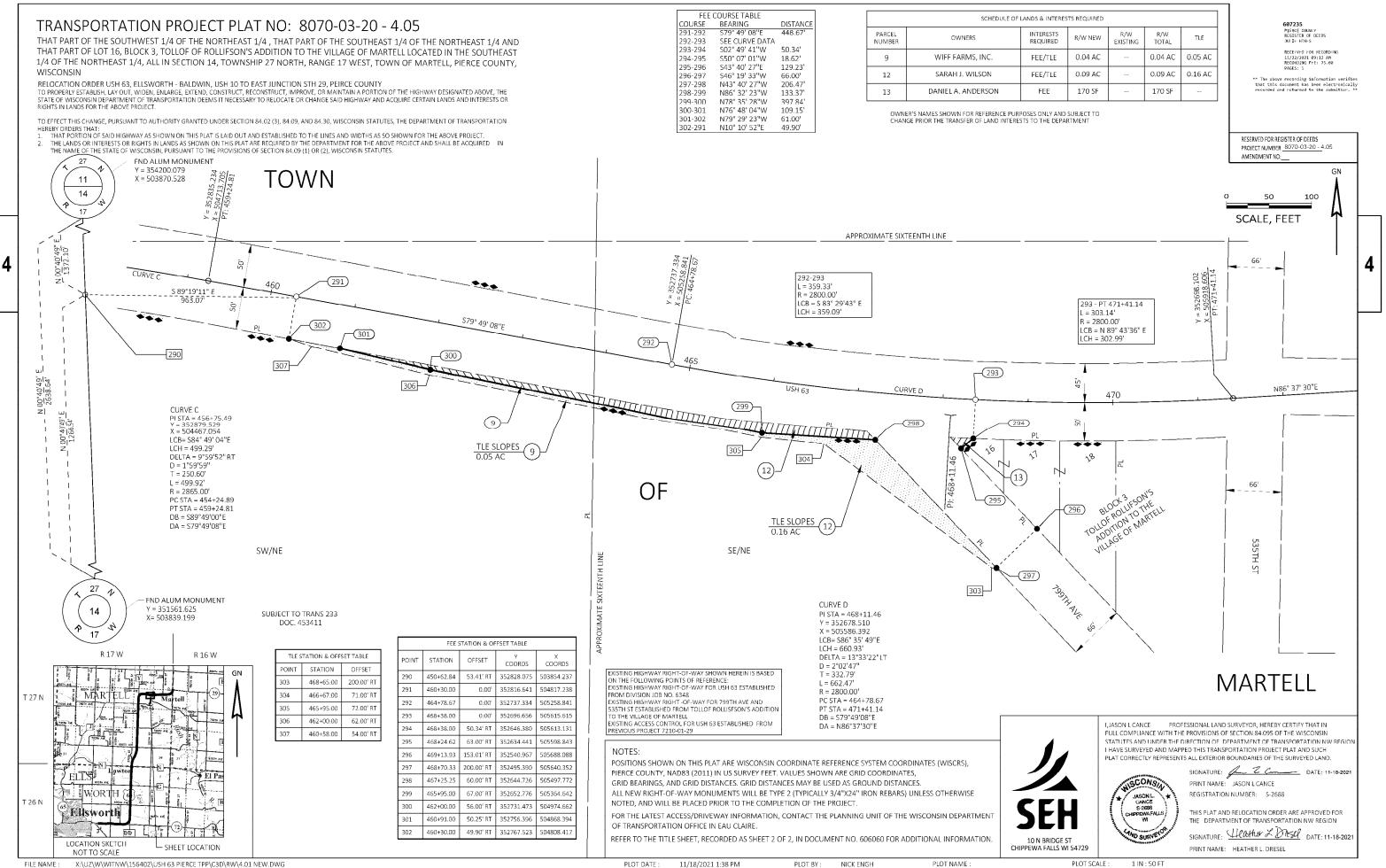
OF

CHIVERT # -

(281)

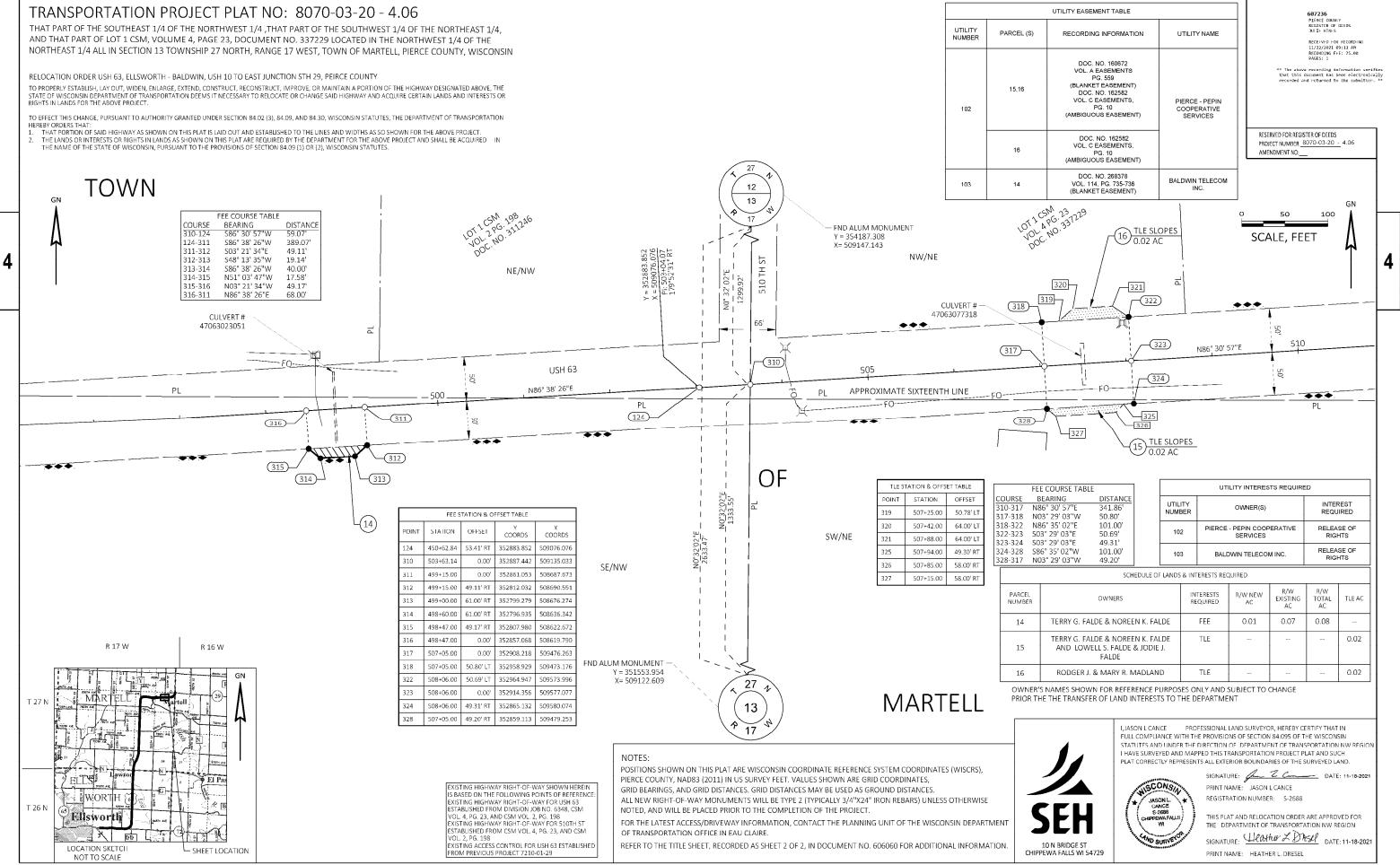
(286)

GN



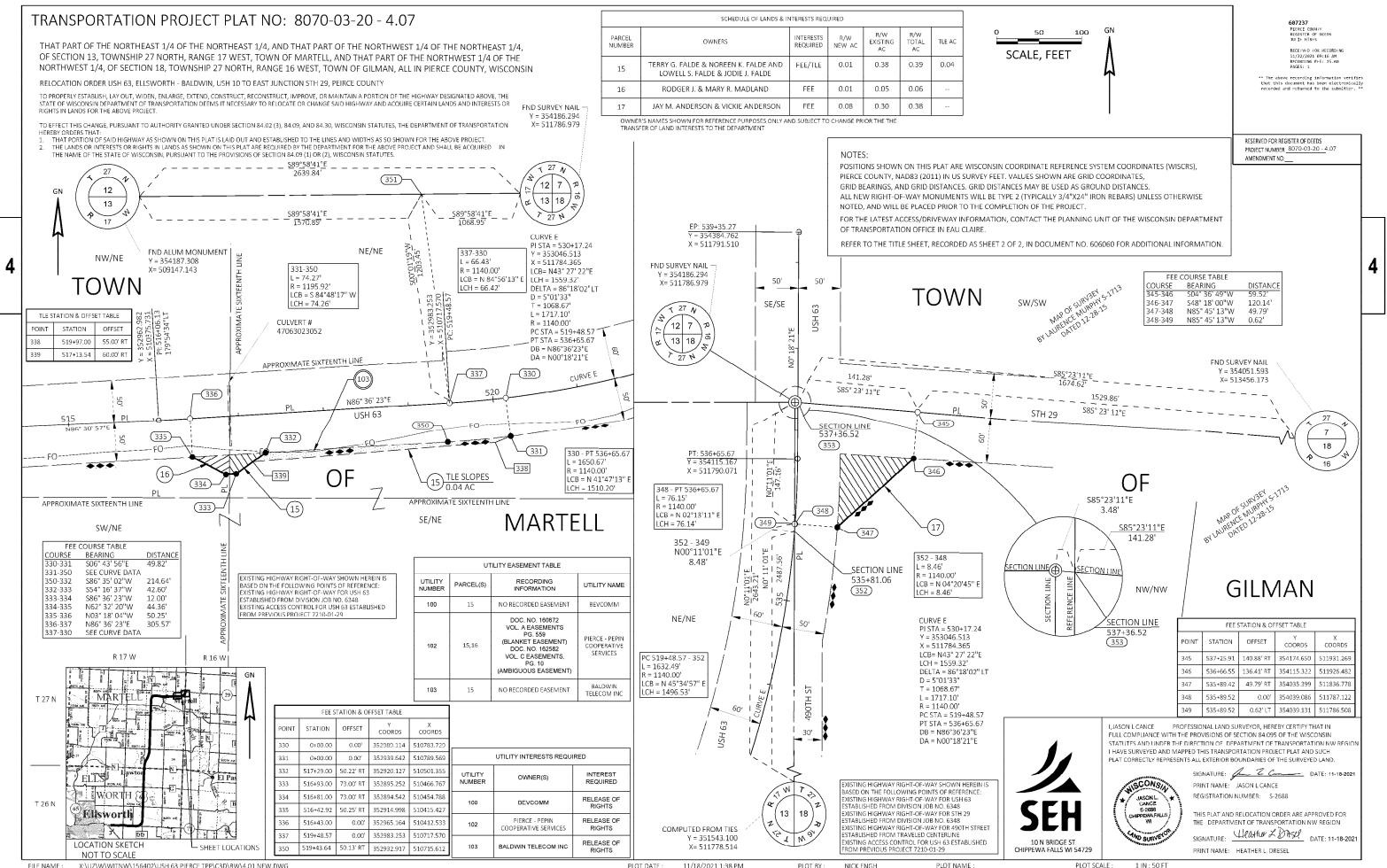
APPRAISAL PLAT DATE : 09/24/2021

8070-03-20 4.05



FILE NAME : X:\UZ\W\WITNW\156402\USH 63 PIERCE TPP\C3D\RW\4.01 NEW.DWG APPRAISAL PLAT DATE : <u>09/24/2021</u>_ PLOT NAME :

¹ IN : 50 FT



EILE NAME · X:\UZ\W\WITNW\156402\USH 63 PIERCE TPP\C3D\RW\4.01 NEW.DWG APPRAISAL PLAT DATE : 09/24/2021

11/18/2021 1:38 PM PLOT DATE :

NICK ENGH