



# WIS 105 Resurfacing Project MN/WI State Line to WIS 35 (Tower Avenue)

Stephanie King, Design Project Manager Adam Hogquist, Design Project Leader

#### **Public Involvement Meeting**

Oliver Village Hall, 2125 E. State St., Superior, WI 54880

Thursday, Feb. 23, 2023

# **Meeting Overview**

- Location
- Purpose
- Need
- Details and Conceptual Solutions

- Schedule
- Traffic Impacts
- Business Coordination
- Public Comment















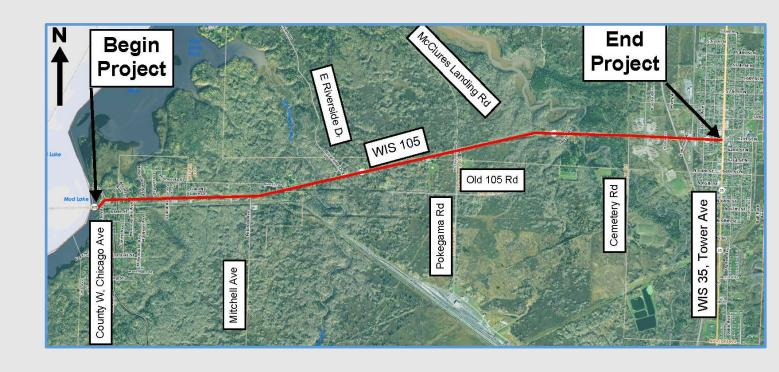






#### Location

- Douglas County, Wis.
  - Begins: Wisconsin side of the Oliver Bridge
  - Ends: WIS 35 in the city of Superior
    - Project length: 4.7 miles





















# **Purpose**

- Preserve and maintain the service life of the roadway surface.
- Provide Americans With Disabilities Act- (ADA) compliant pedestrian curb ramps in the city of Superior.
- Improve the condition of select culverts and road core in locations of settlement.



















#### Need

- Deteriorated pavement on WIS 105
- Non-ADA compliant pedestrian curb ramps in the city of Superior
- Deteriorated culverts
- Failing road core soil conditions in select locations



Settlement area at the Little Pokegama River

















# **Details and Conceptual Solutions**

- Replace guardrail by the Oliver Bridge.
- Make curb and gutter repairs in the village of Oliver.
- Repair culvert at spot locations.
- Repair the settlement area at the Little Pokegama River.



















## **Details and Conceptual Solutions**



 Repair the roadway embankment west of the Pokegama River.



- Upgrade or install curb ramps at pedestrian crossings.
- Mill and resurface parking lanes.



















# **Details and Conceptual Solutions**

- Mill off some the existing asphalt.
- Overlay the roadway with new asphalt, including the parking lanes in the city of Superior.
- Place shoulder rumble strips.
- Refresh the gravel shoulders.
- Paint roadway markings.



















#### Schedule

Comments due March 31, 2023

Fall 2023 -February 2024

Late August 2024

Spring 2025 to Fall 2025

- Environmental document
- Preliminary design and investigation

- Real estate purchasing
- Final design plans and contract language

- Construction begins to repair the roadway settlement
- Construction resumes to complete other repair work prior to milling and paving
















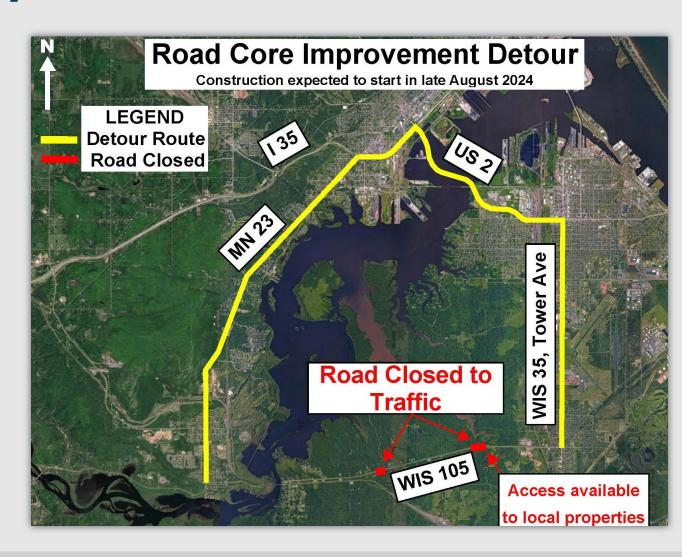






#### **Traffic Impacts - 2024**

- WIS 105 will be closed to through traffic.
  - Detour: MN 23, US 2 and WIS35
  - Access to properties during construction will be maintained but may be by alternative routes.




















## **Traffic Impacts - 2025**

- WIS 105 will remain open to traffic.
- Motorists might encounter lane closures controlled by flagging.
- Delays should be expected when traveling through the work zone.
















#### **Business Coordination**

- Visit wisconsindot.gov/together
  - Tips, tools and resources
- Project team is here to help
  - What information would help you...
    - Inform customers about the project?
    - Coordinate with suppliers?
    - Communicate with employees?



















#### **Public Comment**

- Submit comments to WisDOT Project Leader Adam Hogquist by:
  - Phone: (715) 395-3040
  - Email: adam.hogquist@dot.wi.gov
  - Mail: WisDOT Northwest Region- Superior 1701 N. 4th St.

Superior, WI 54880-1068

Attn.: Adam Hogquist

- Comment form:
  - https://wisconsindot.gov/Pages/projects/by-region/nw/wis105/default.aspx

















