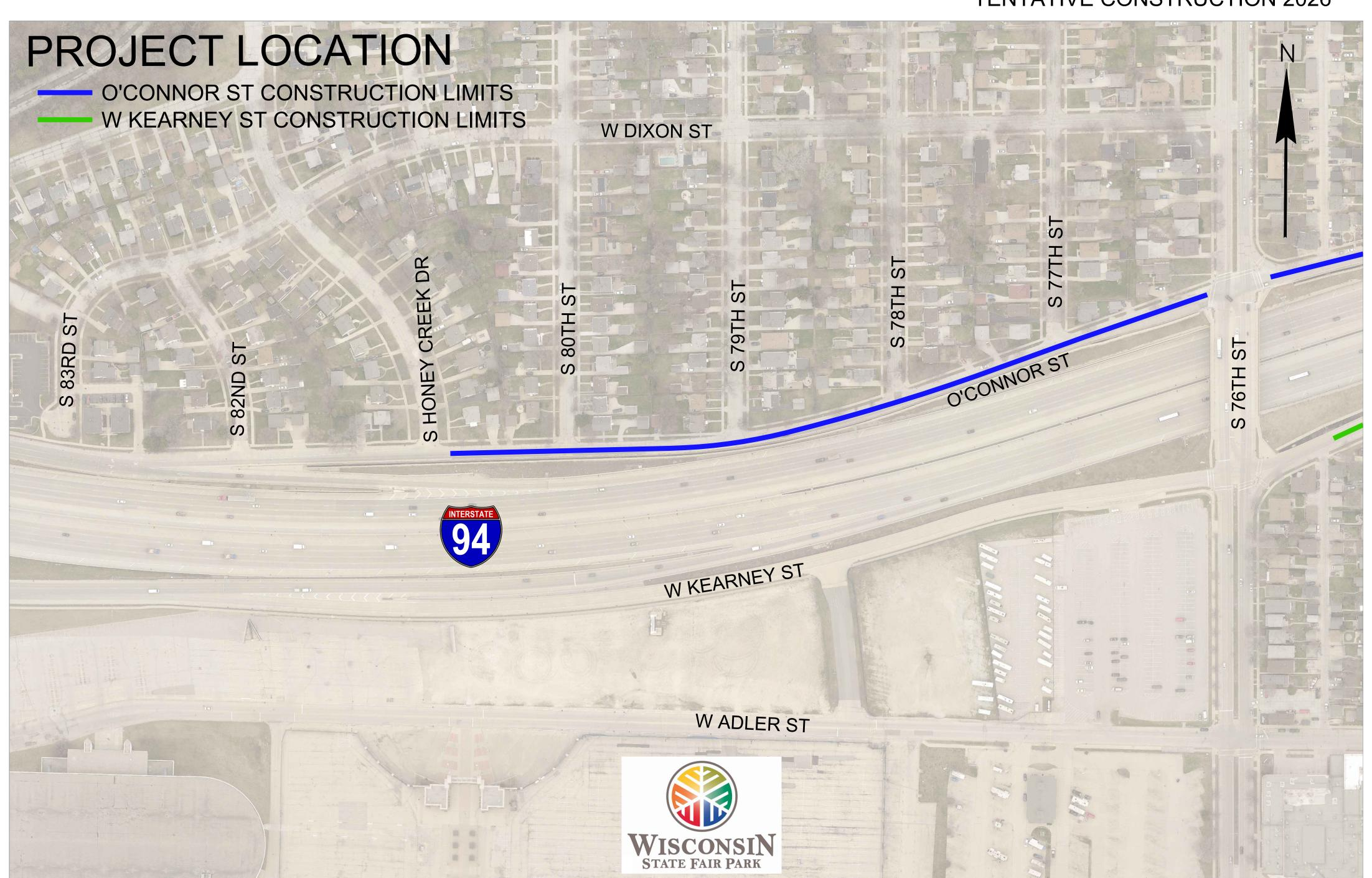


W KEARNEY STREET S 76TH ST TO S 72ND ST PROJECT ID 1100-16-71

O'CONNOR STREET S HONEY CREEK DR TO S 72ND ST PROJECT ID 1100-16-72

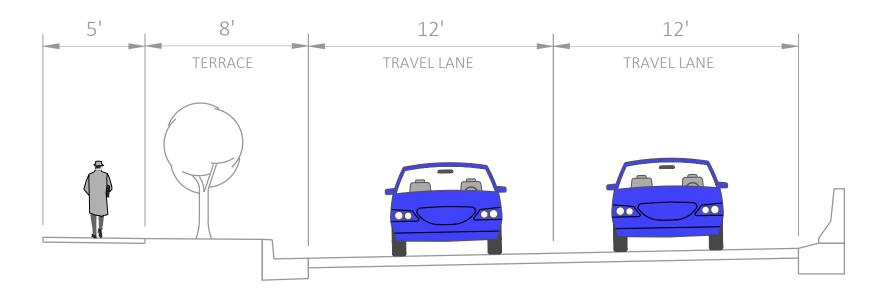
CITY OF MILWAUKEE MILWAUKEE COUNTY PUBLIC INVOLVEMENT MEETING APRIL 27, 2023

TENTATIVE CONSTRUCTION 2026

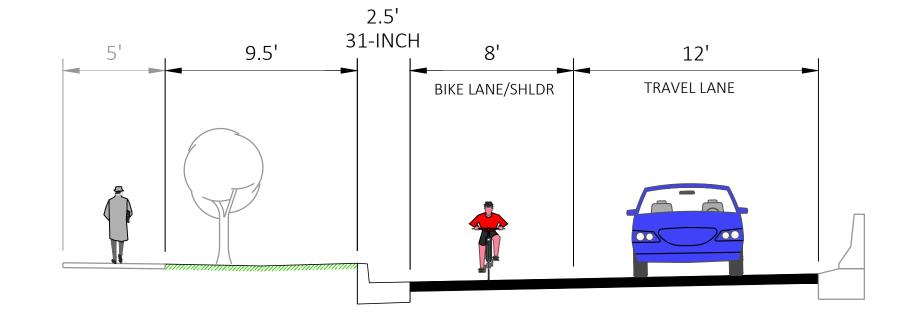


TYPICAL SECTIONS

S HONEY CREEK DR TO S 76TH ST LOOKING EAST

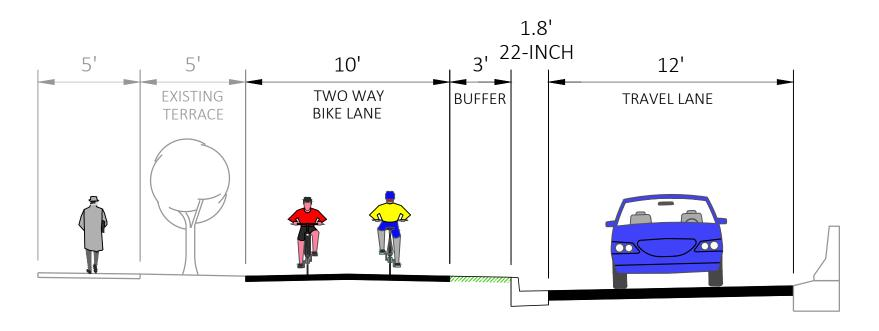


EXISTING CONDITION - O'CONNOR ST



ALTERNATIVE 1 - O'CONNOR ST

- ROAD DIET
- ONE WAY BIKE LANE WITH SHOULDER
- POTENTIAL BIOSWALES OR GRASSY TERRACE



ALTERNATIVE 2 - O'CONNOR ST

- ROAD DIET
- ELEVATED TWO WAY BIKE LANE
- BUFFER AREA

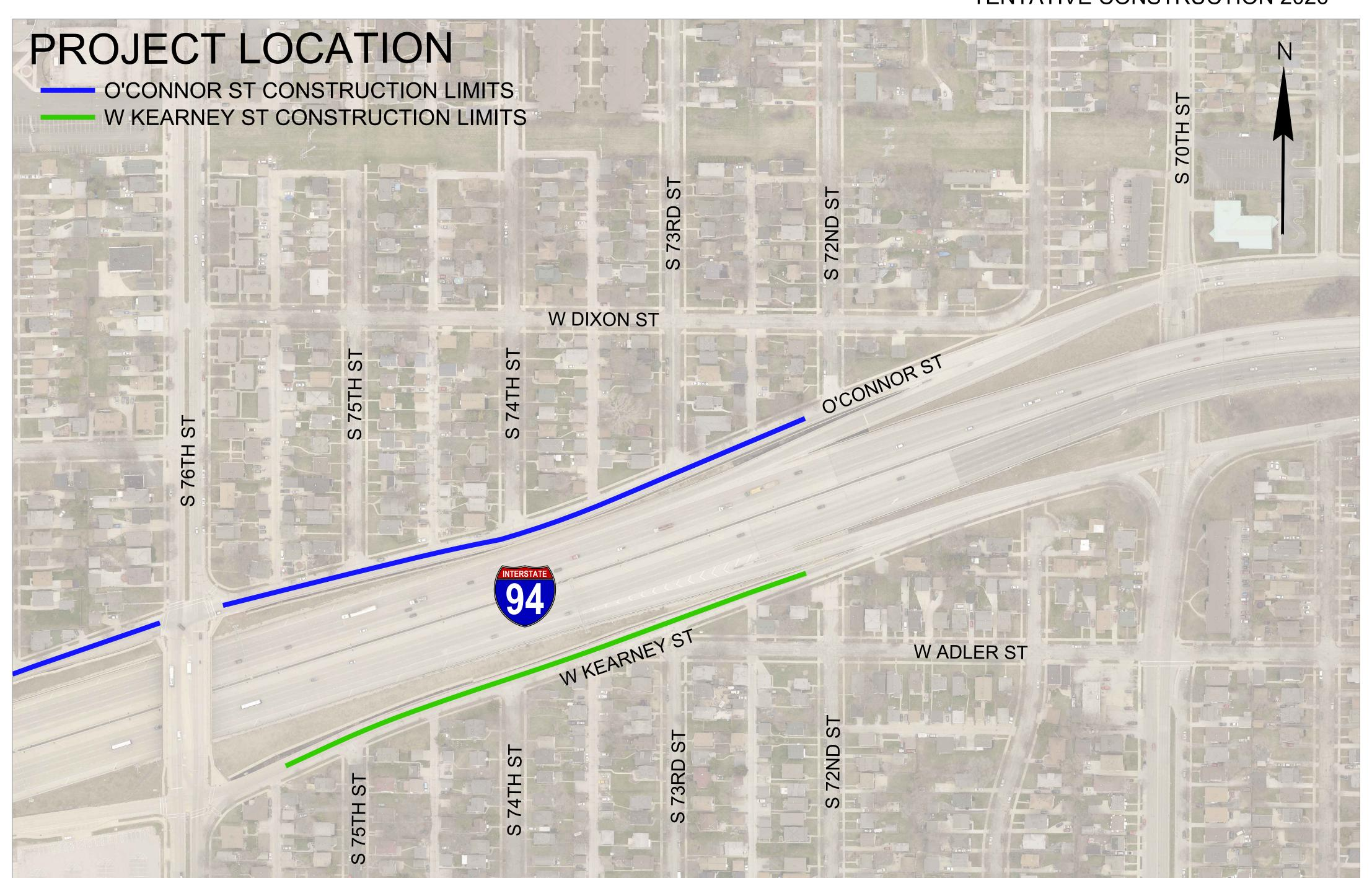


W KEARNEY STREET S 76TH ST TO S 72ND ST PROJECT ID 1100-16-71

O'CONNOR STREET S HONEY CREEK DR TO S 72ND ST PROJECT ID 1100-16-72

CITY OF MILWAUKEE MILWAUKEE COUNTY PUBLIC INVOLVEMENT MEETING APRIL 27, 2023

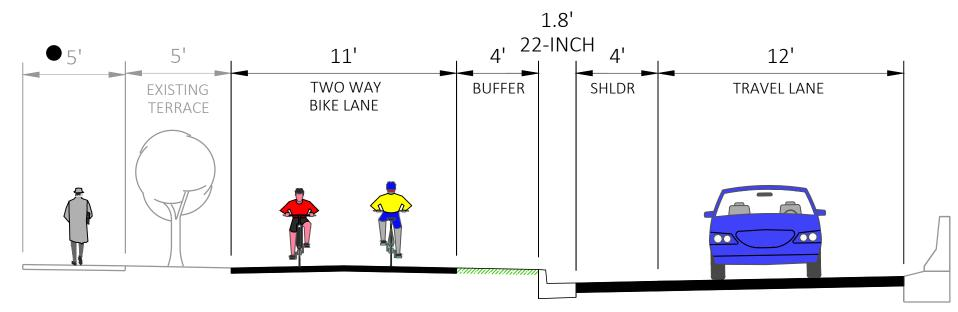
TENTATIVE CONSTRUCTION 2026





ALTERNATIVE 1 - O'CONNOR ST

● ROAD DIET ●ONE WAY BIKE LANE WITH SHOULDER ●POTENTIAL BIOSWALES



ALTERNATIVE 2 - O'CONNOR ST

●ROAD DIET ●ELEVATED TWO WAY BIKE LANE ●BUFFER AREA 4' SHOULDER

ALTERNATIVE 1 - W KEARNEY ST

●ROAD DIET ●POTENTIAL BIOSWALES OR GRASSY TERRACE