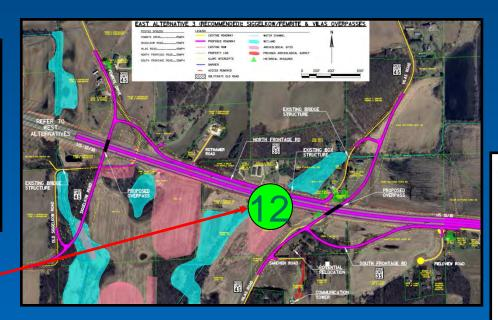


39/90 Public Input "Dot" Exercise a gateway to Wisconsin



STEP 1 - Place number on the map

STEP 2 - Place corresponding number on form and write comment



	COMMENT SHEET Project I.D. 3080-10-01 I-39/90 Project North Segri Public Information Meetin November 19, 2013	ent
From: (Please Print) Name: Address: Zip Phone Number: Email: Project Comments:	Wist Nort 2101	g Pringle, P.E. COT Project Manager Segment Weight Closed Weight Closed Son, WI 33704



	Project Comments:	_
		-
()		





US 12/18 Freeway Conversion Study







Public Information Meeting #3

November 19, 2013

McFarland High School





Purpose of Meeting

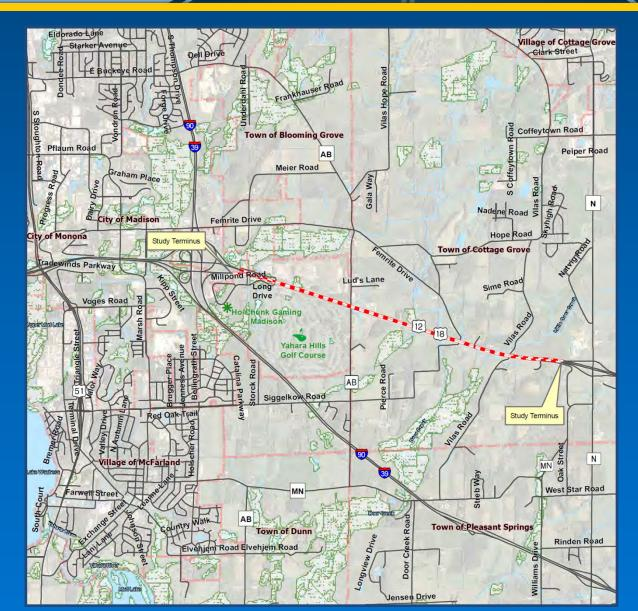


- Review alternatives to be evaluated in environmental document
 - US 12/18 mainline west segment
 - US 12/18 mainline east segment
- Discuss alternative impacts
- Discuss alternative recommendations
- Discuss study schedule
- Obtain your input



Corridor Overview







Purpose of Study



- Develop alternatives to convert US 12/18 from a 4-lane expressway to a 4-lane freeway
 - Remove all access points along US 12/18 except at interchanges
 - Construct new interchange at County AB
 - Grade separated crossings over US 12/18
 - Develop frontage road and other local road connections
- Identify recommended freeway conversion alternative
- Preserve the corridor



Study Process



- Data Gathering ✓
- Develop alternatives ✓
- Identify impacts and recommended alternative
- Environmental Assessment
- Develop 30% plans for the recommended alternative
 - Preserve the US 12/18 corridor
 - No construction planned at this time







- Millpond Road Intersection Improvements
 - Construction in 2014
 - Offset eastbound right turn lane
 - Widen Millpond Road at intersection
- I-39/90 Expansion to 6 lanes
 - Illinois State Line to Madison
 - Temporary Widening Beloit to Illinois state line (2013)
 - WIS 11/Racine Street Interchange Janesville (2013)
 - Traffic Cameras & Message Boards Dane/Rock County (2013)
 - Mainline reconstruction (2015 2021)
- Beltline Interchange
 - Construction date to be determined







- Meier Road Extension & Overpass
 - Extend Meier Road over US 12/18
 - Access remains at Millpond Road and Long Drive under current beltline interchange configuration
 - Scheduled for 2019





Possible Interim Improvements



- Extend turn lanes (Vilas Road)
- Add street lighting
- Improve street signing



39/90 IMPROVING a gateway to Wisconsin COrridor Overview — West







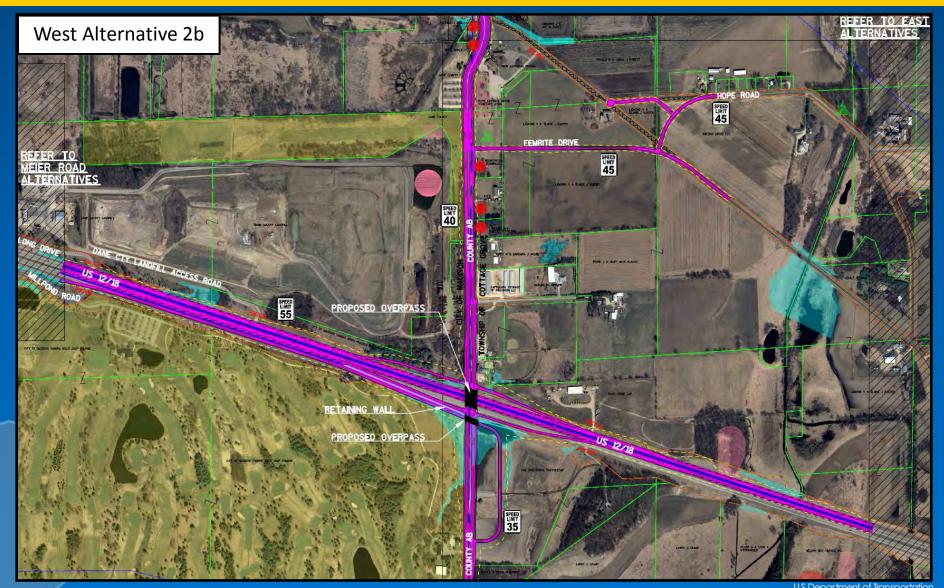
Section 4(f) Requirements



- What is Section 4(f)?
 - Required on all federally funded transportation actions
 - Federal Act stating, "The U.S. Secretary shall not approve any program or project which involves the use of any publicly owned land from a public park, recreation area, historic site......unless there is no feasible and prudent alternative to the use of such land and such project includes all possible planning to minimize harm."
- 4(f) resources within study boundaries:
 - Yahara Hills Golf Course
 - Bill Kettle Park along CTH AB
 - Cemetery along CTH AB
 - Other historic sites

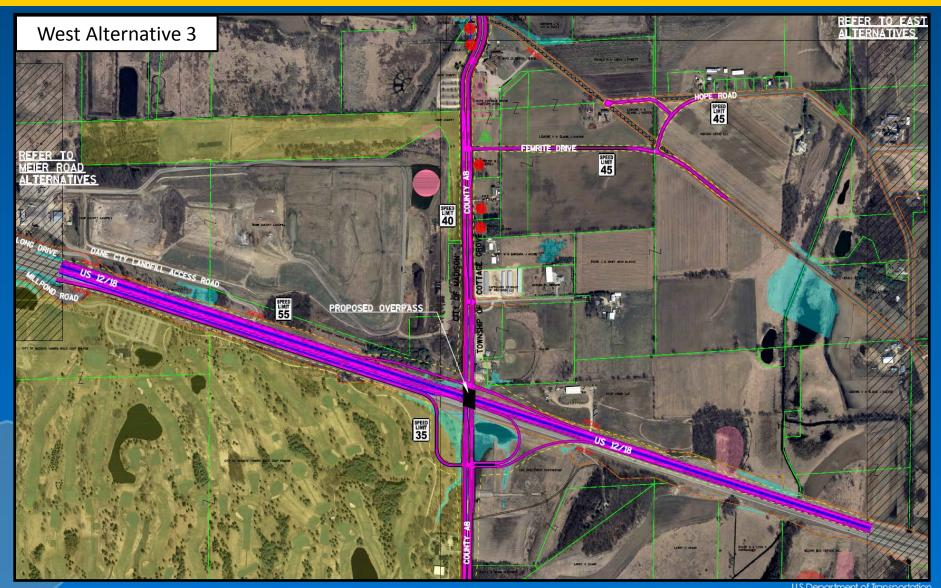






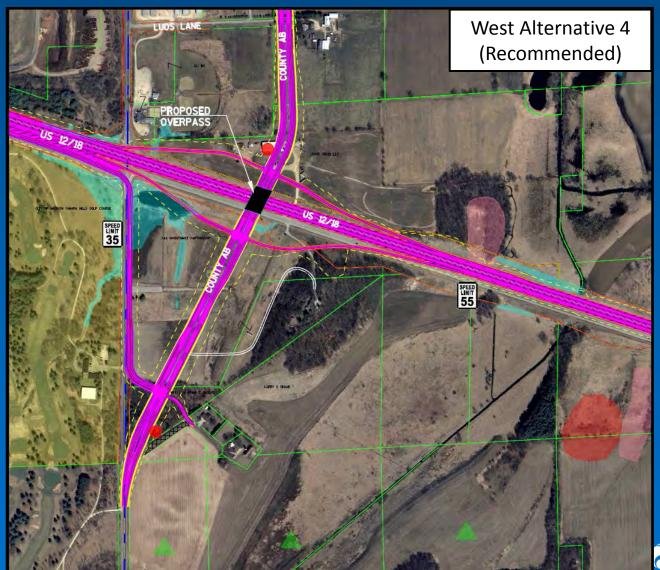






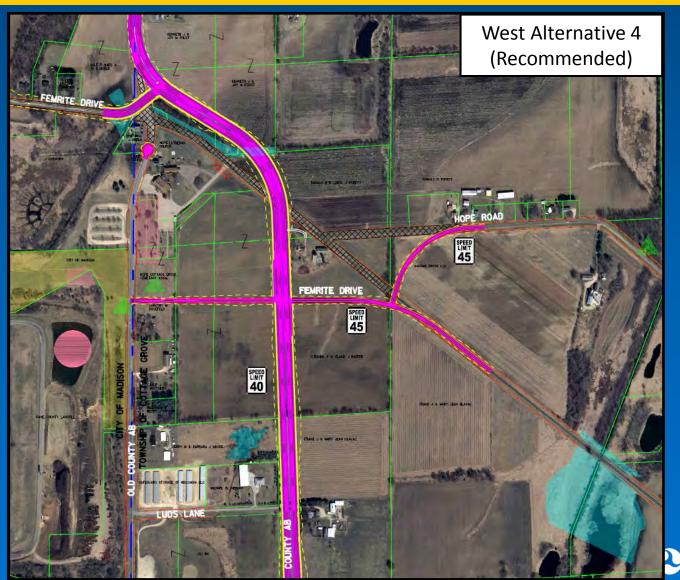








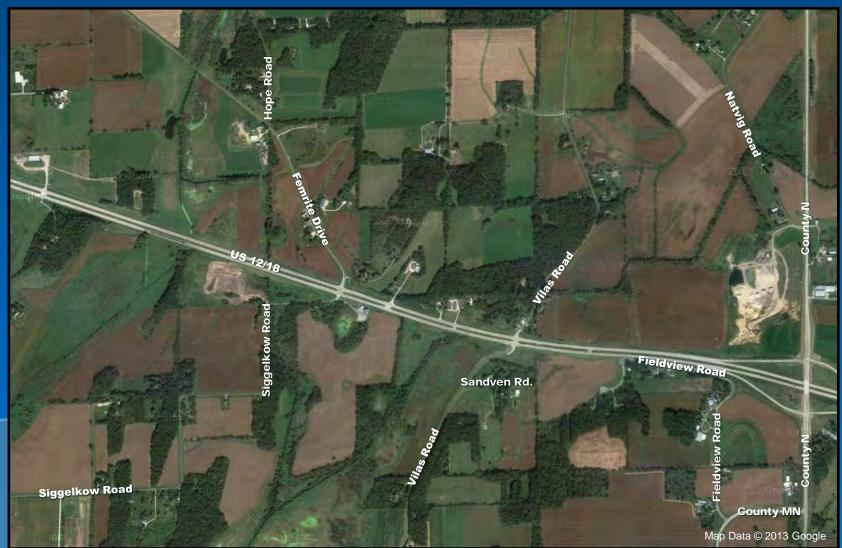






Corridor Overview - East

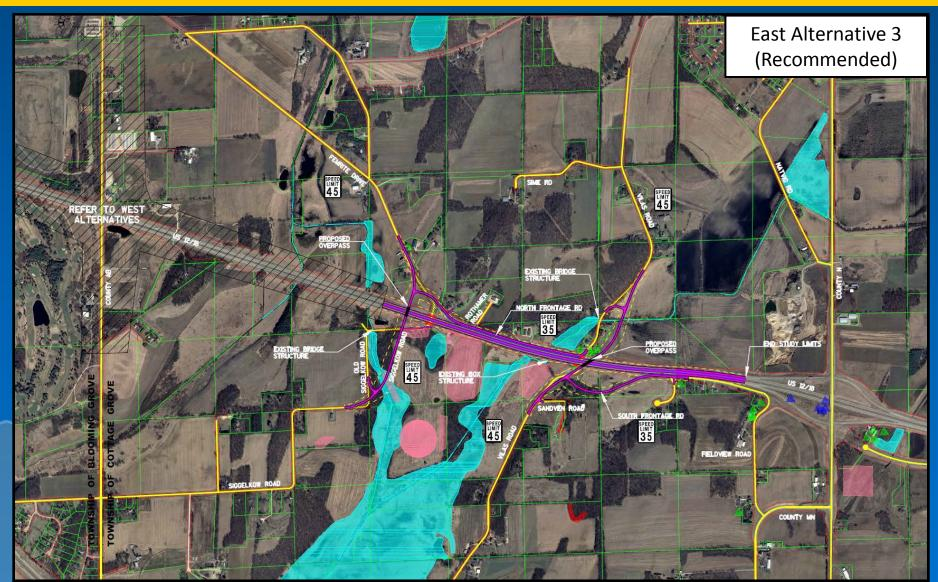






East Segment Alternatives

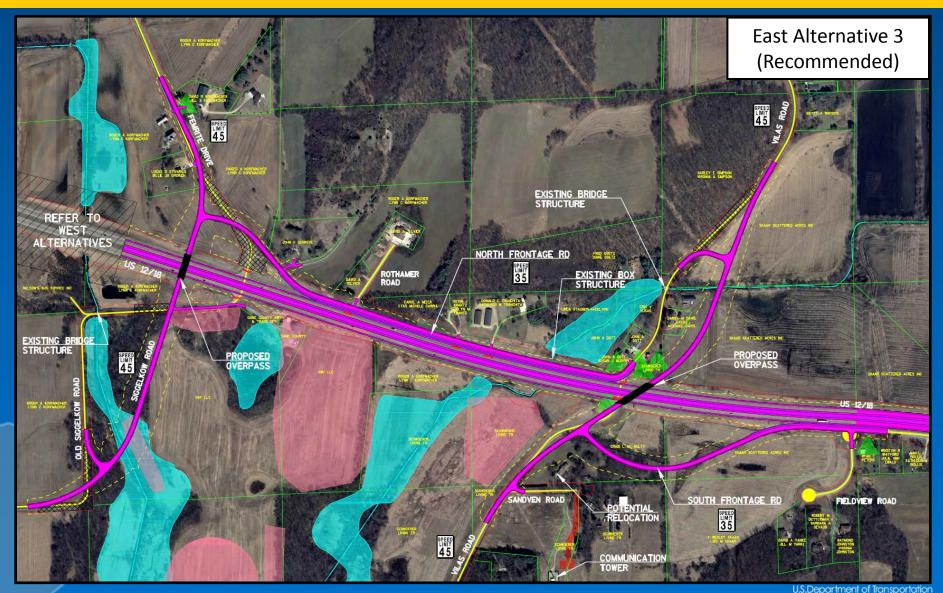






East Segment Alternatives







Alternative Impacts



	West Section			East Section	
	Alternative 2b	Alternative 3	Alternative 4 (Recommended)	Alternative 3 (Recommended)	
Roadway Centerline Length US 12/18 (miles)	1.7	1.7	1.7	1.7	
County AB Ramps (miles)	1.4	1.4	1.4	N/A	
County AB (miles)	1.2	1.4	1.6	N/A	
Local Roads (miles)	2.5	2.3	3.0	2.6	
7	2.5	2.0	3.0	2.0	
Opinion of Probable Costs Construction (Million \$)	\$36.9	\$32.2	\$34.0	\$17.7	
Right of Way (Million \$)	\$4.5	\$5.8	\$7.5	\$0.4	
Relocation (Million \$)*	\$2.1	\$2.1	\$1.0	\$0.0	
Total (Million \$)	\$43.5	\$40.1	\$42.5	\$18.1	
Right of Way Requirements Wetland (acres)	7	8	9	2	
4(f) Land (acres)	7	10	0	0	
Ag Land (acres)	8	8	44	19	
Other (acres)	31	31	34	12	
Total (acres)	53	57	87	33	
Farm Impacts R/W Required (number of farms) Severances (number of farms)	3	3	8 2	13 2	
		h 10	1		
Relocations Business	1	1	1	0	
Farm	0	0	0	0	
Residential	4	4	1	1	
Other Impacts Possible Historical Sites (number)**	3	3	4	7	
Possible Arch Sites (number)**	2	2	3	3	
Possible Hazardous Materials Sites (number)**	5	5	5	4	

^{*} Relocation costs were estimate at 2.5 times the fair market value

U.S.Department of Transportation

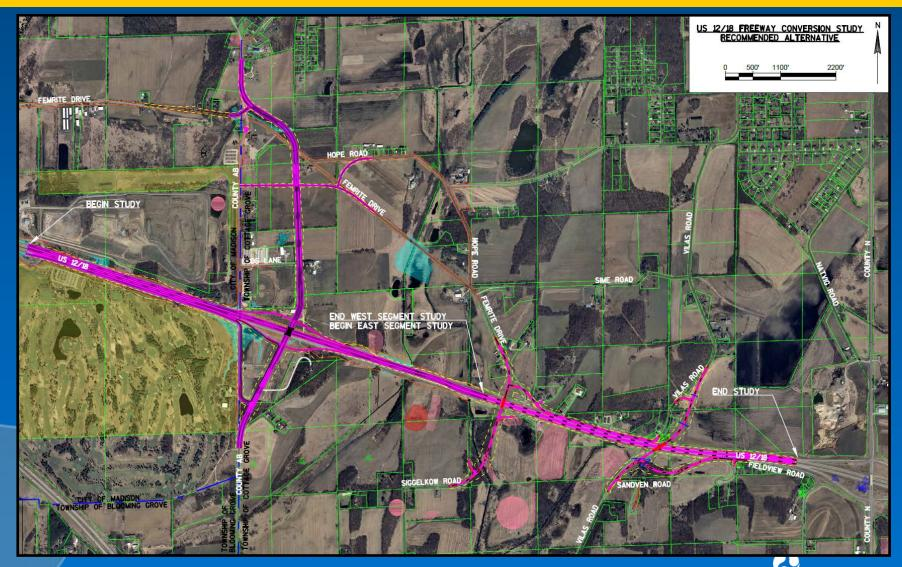
Federal Highway Administration



- West Segment Alternative 4 (Realigned County AB)
 - Avoids impacts to 4(f) lands Yahara Hills, Bill Kettle
 Park, cemetery other historical/archaeological sites
 - Fewer Relocations
 - Positive feedback from local officials
- East Segment Alternative 3 (Dual Overpasses)
 - Provides better local road connections
 - More support from public than single overpass options

39/90 Recommended Alternatives a gateway to Wisconsin







Project Schedule



	Public N	Meeting #1	(introduce study) ✓	
--	----------	------------	---------------------	--

July 31, 2012

Public Meeting #2 (discuss alternatives) ✓

April 24, 2013

Public Meeting #3 (impacts/recommendations)

November 19, 2013

Refine Alternatives & Impacts

Winter 2013-14

Final Environmental Assessment Submittal

Fall 2014

30% Design Submittal & Study Conclusion

Fall 2014



Contact Information



Craig Pringle – Project Manager
WisDOT SW Region Project Field Office
111 Interstate Blvd
Edgerton, WI 53534
(608) 884-7132
craig.pringle@dot.wi.gov

Lisa Dreifuerst
Deputy Project Manager
Dane Partners
(608) 243-6478
Idreifuerst@otie.com

Darin Blang
Consultant Study Team
Dane Partners
(608) 243-6475
dblang@otie.com





Website Information

US 12/18 Study Information:

http://www1.wisconsindot.gov/Pages/projects/by-region/sw/1218conv/default.aspx

I-39/90 Corridor Expansion Information:

http://projects.511wi.gov/i-39-90/

Like us on Facebook: Wisconsin I-39/90 Project







Questions?

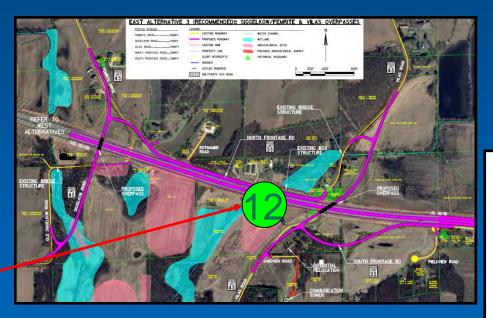


39/90 Public Input "Dot" Exercise a gateway to Wisconsin



STEP 1 - Place number on the map

STEP 2 - Place corresponding number on form and write comment



1	COMMENT SHEET Project I.D. 3080-10-01 39/90 Project North Segment Public Information Meeting	imene (39-90, nd book, com/Wesconsenecosyti/fo
From: (Please Print)	November 19, 2013 To:	
Address:Z(p:	Craig Pringle, P.E WisDOT Project Iv North Segment 2101 Wright Stree Madison, WI 5370	tanager t
Phone Number: Email: Project Comments:		
Comments to improve future	meetings:	



Project Comments:			1
			1





US 12/18 Freeway Conversion Study







Public Information Meeting #3
November 19, 2013, 5:00 p.m.
McFarland High School