Project 5145-00-01/71 WIS 78 TO US 12 WIS 19 Dane County

Public Involvement Meeting

July 19, 2018



Welcome and Opening Remarks

William Strobel, PE

WisDOT Project Development Supervisor

Lalitha Balachandran, PE

WisDOT Project Manager

Greg Payne, PE

WisDOT Project Leader

Jeremy Rach

WisDOT Design Engineer

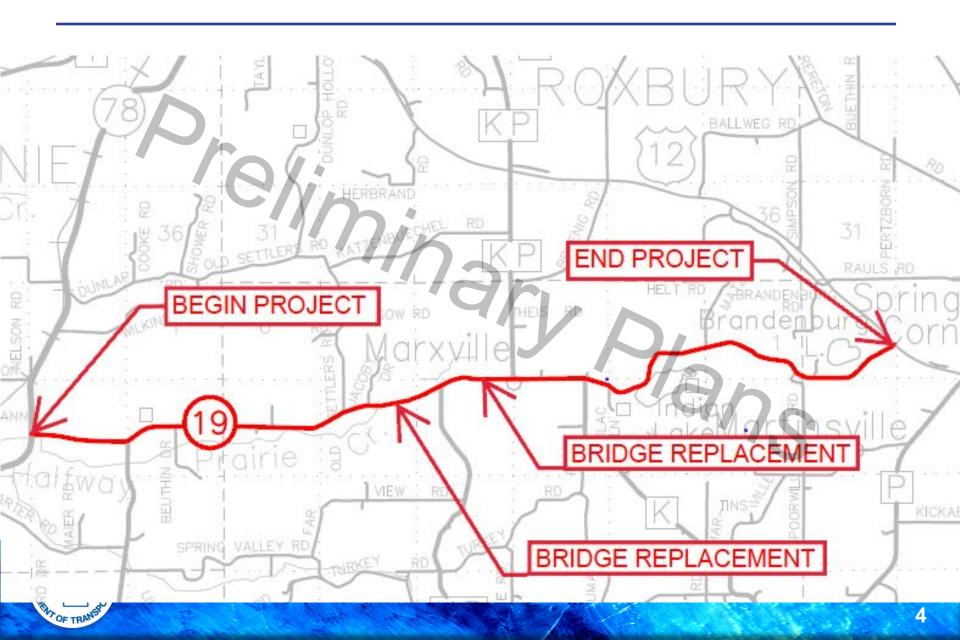


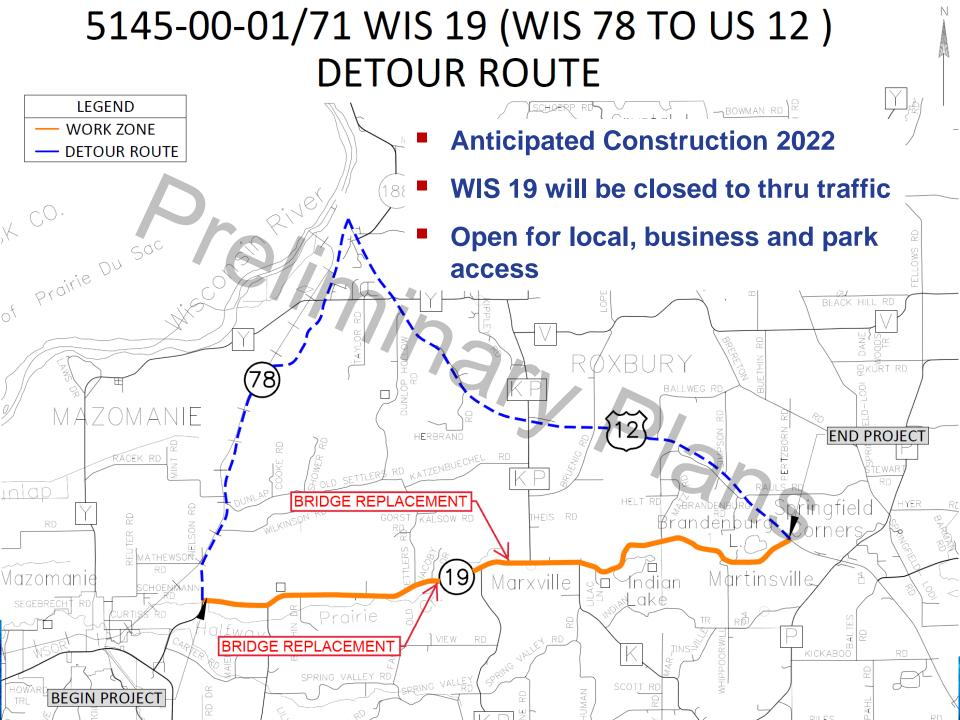
Agenda

- Project Location
- Recent Activities
- Project Purpose/Need
- Design Overview
- Upcoming Schedule
- Other Discussion Questions?



Project Location





Recent Activity

2013 – Archaeology investigation began

 2015 – WisDOT maintenance requested an emergency lane edge improvement

2017 – Lane edge improvement project was constructed



7/2/13

Recent Activity

- 2017 continued
 - Design for the current project began
 - Project flown for surface survey data
 - Archaeology investigation continued
 - Existing drainage investigation
 - Traffic forecast completed
- **2018**
 - Archaeology investigation completed
 - Preliminary impacts completed
 - Began drafting environmental report

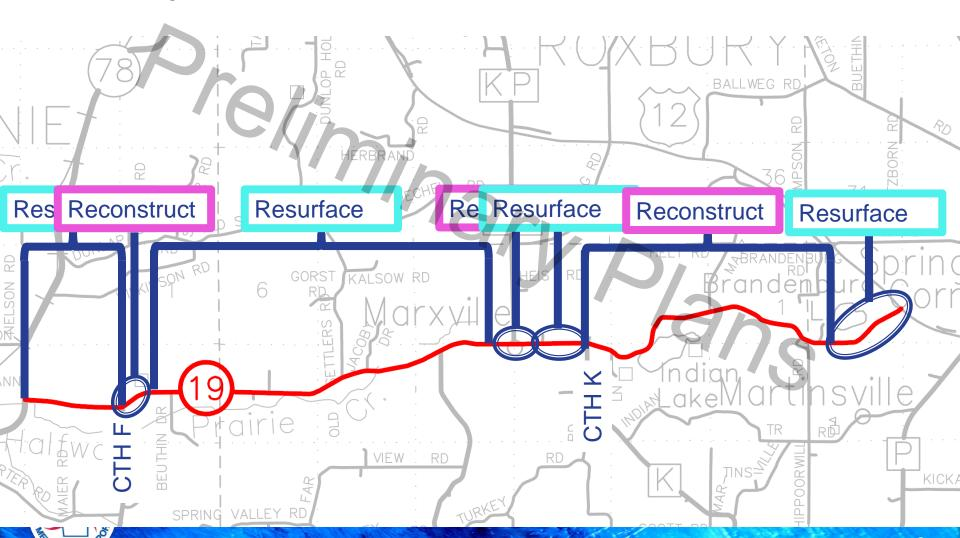


Project Purpose and Need

- Safety Concerns
 - Blind vertical and horizontal curves leading to crash concerns
 - Narrow shoulder width
 - Ditches are not traversable
- Drainage Concerns
- Deteriorating Surface
- Bridges in Need of Replacement



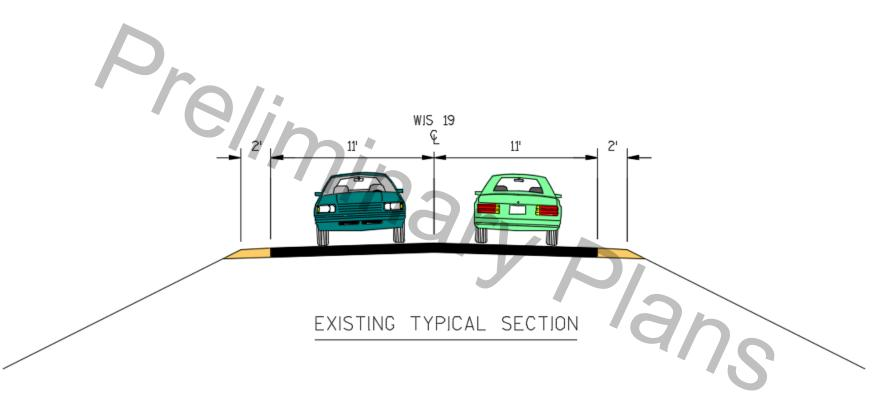
Project Overview



- Rehabilitation Project
 - 35% Reconstruct / 65% Resurface
 - Geometric adjustments to improve safety
 - Widening of shoulders for length of the project
 - Improve drainage capability with new ditching
 - Cost vs. Benefit consideration

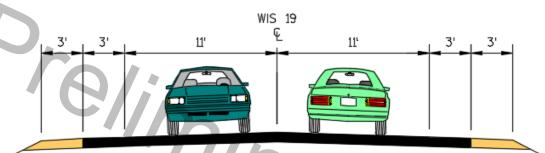


Existing Typical Section

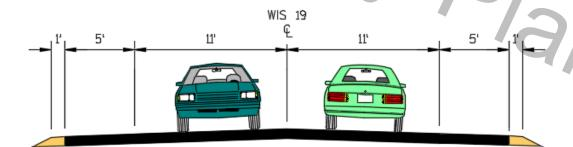




Proposed Typical Section



PROPOSED TYPICAL SECTION FROM WIS 78 TO CTH K



PROPOSED TYPICAL SECTION FROM CTH K TO US 12

- Benefits of Wider Shoulders
 - Provides more space for farm equipment and other oversized loads
 - Increased safety for those deciding to pass these vehicles
 - Increased safety for cars turning left or right
 - Increased safety for bicyclists, pedestrians and motorists.
 - Provides a safe area for broken down cars to pull over
 - Provides a safe area for police to pull over speeding motorists

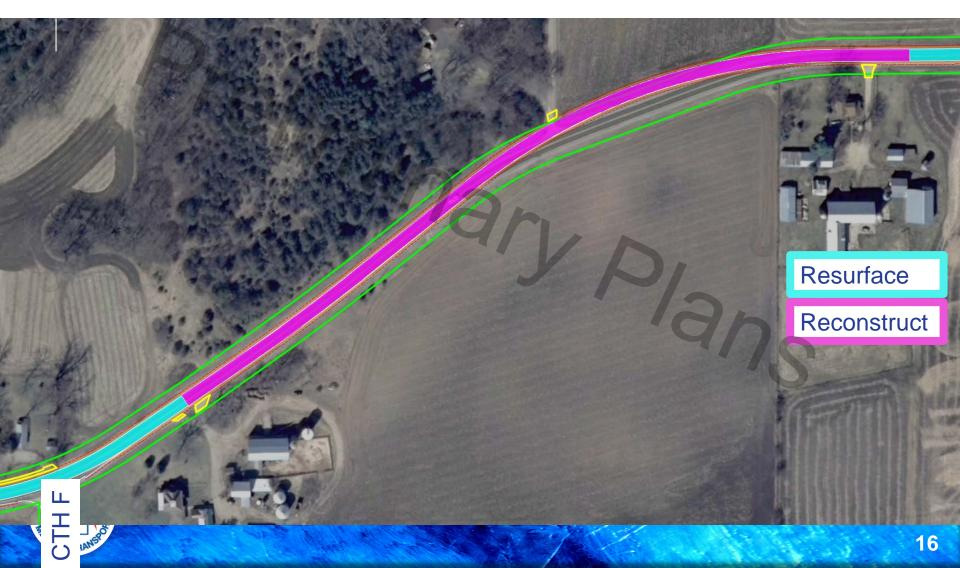


WIS 78/WIS 19 Intersection





Vertical and Horizontal Improvements Near CTH F




Marxville Reconstruct




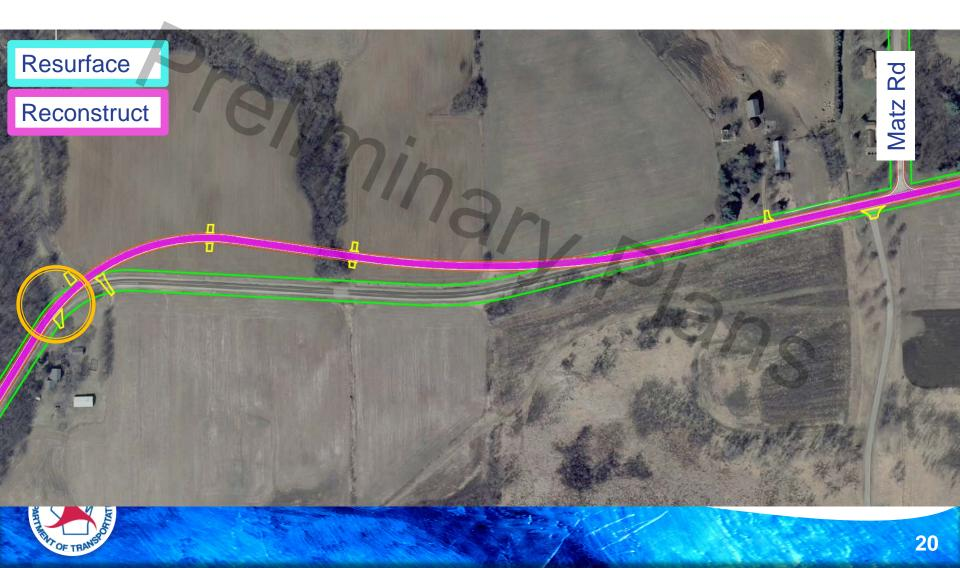
Horizontal Improvements Near Indian Lake Park



Horizontal Improvements Near Indian Lake Park




















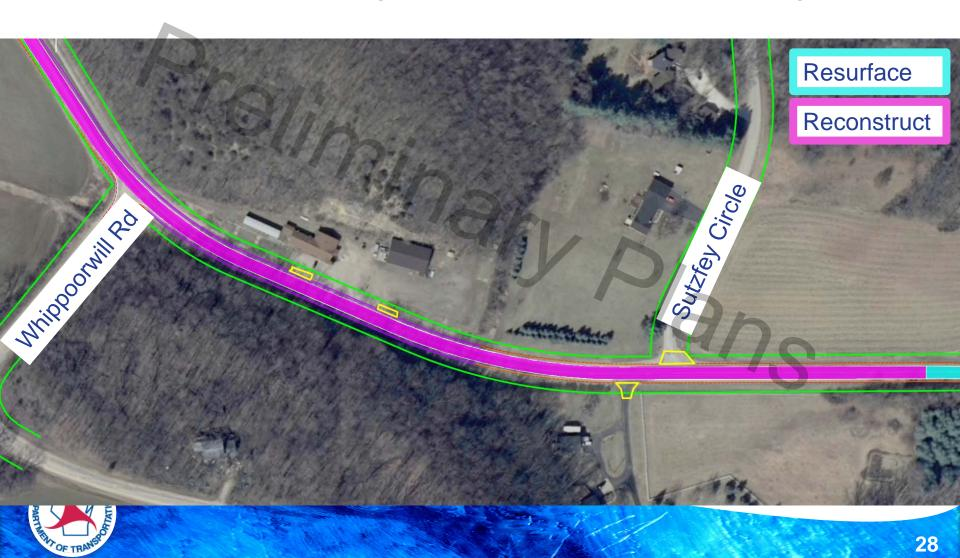


Vertical, Horizontal, and Drainage Improvements









WIS 19/US 12 Intersection





Upcoming Schedule

Soil Testing

Fall 2018

Environmental Report Submittal

February 2019

Survey, Plat

May 2019

Public Involvement Meeting #2

Tentatively May 2019

Real Estate Acquisition

Fall 2019

Final Plans

May 2021

Construction

Spring 2022

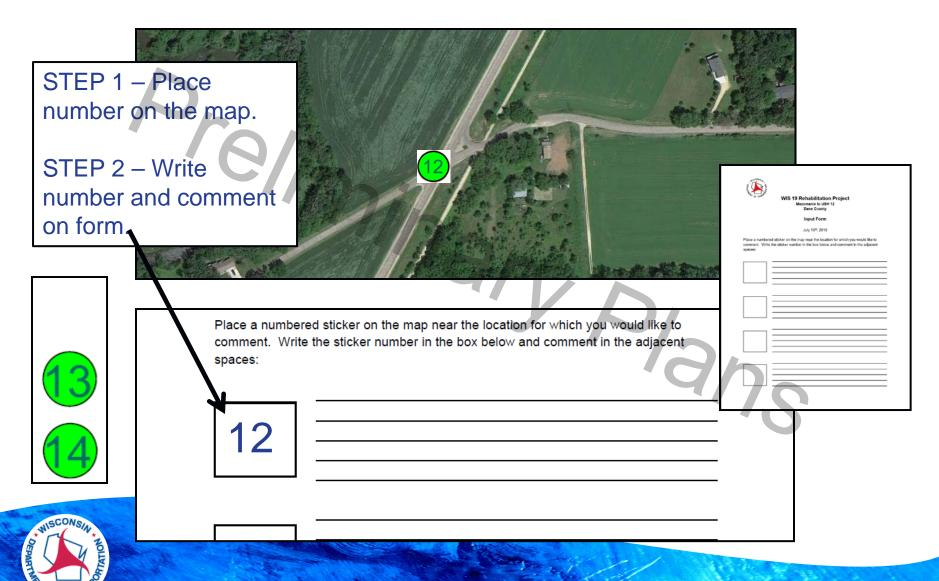


Input Requested

- Drain Tile Locations
- Septic Tank Locations
- Drainage Issues
- Sensitive Installations, Trees, or Heirlooms



Input 'Dot' Exercise



Thank you for your time

Please fill out a comment form if you have any questions or stop by and talk to us.

