
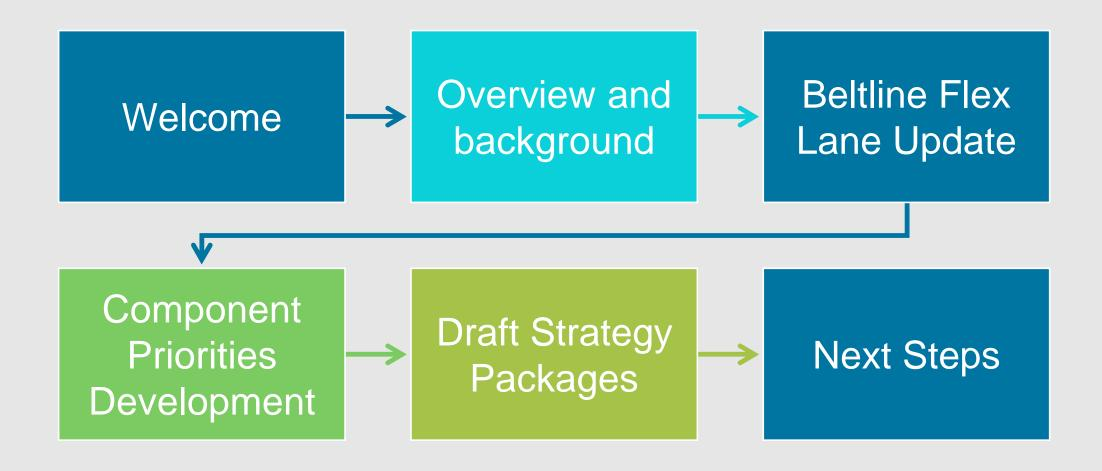
Madison Beltline Planning and Environment Linkages (PEL) Study

Public Involvement Meetings

June 6 and 7, 2023



Meeting agenda
















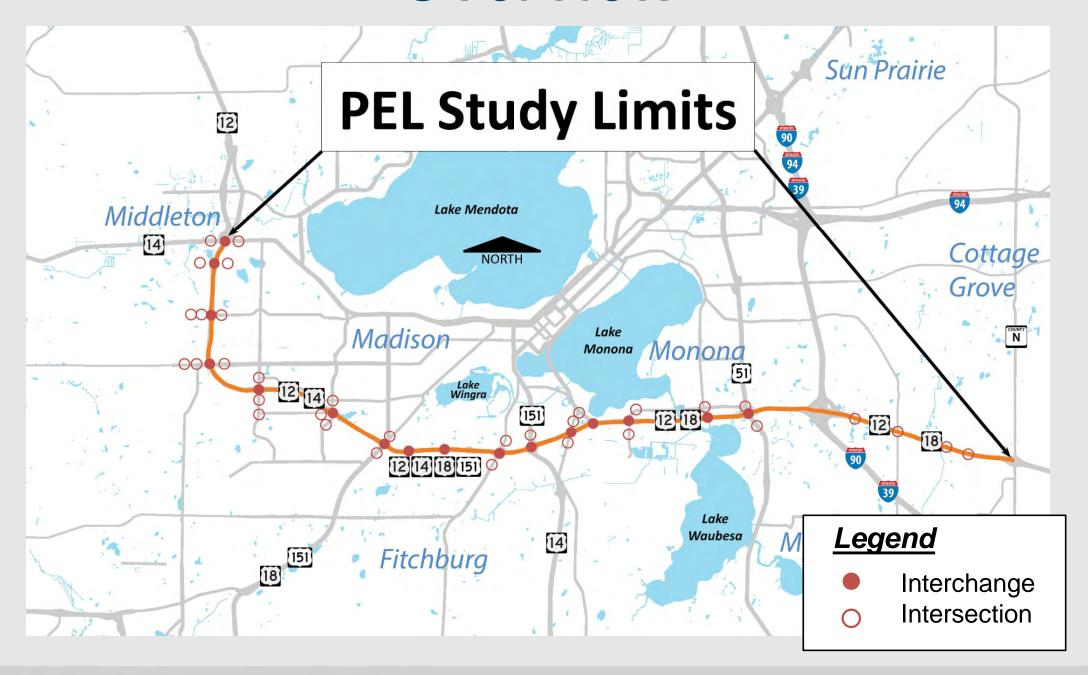








Overview


















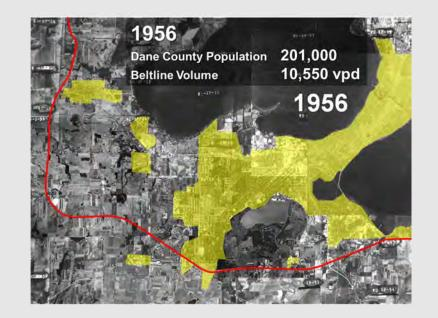


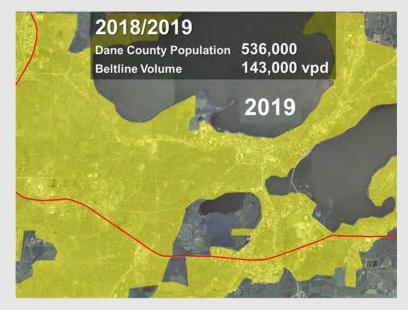




Beltline PEL goal

- Improve safety and multimodal travel along and across the Madison Beltline corridor in a way that:
 - Supports economic development
 - Acknowledges community plans
 - Contributes positively to the area's quality of life
 - Limits adverse environmental and social effects to the extent practicable













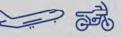














12 Beltline PEL objectives

Improve safety for all travel modes

Address infrastructure conditions and deficiencies

Address system mobility (congestion) for all travel modes

Limit adverse social. cultural and environmental effects to the extent practicable

Increase system travel time reliability

Improve connections across/adjacent to the Beltline

Enhance efficient regional multimodal access

Decrease Beltline traffic diversion impacts

Enhance transit ridership and routing Improve pedestrian and bicycle accommodations

Complement other major transportation initiatives/studies

Support infrastructure and other measures encouraging alternatives to SOV travel





















What is being studied?

- Long term solutions to/for:
 - High crash rate
 - Motor vehicle congestion
 - Bicycle/pedestrian accommodation needs
 - Transit needs
 - Deteriorating physical conditions
 - Few alternate routes


























Beltline PEL process

Engage agencies and stakeholders Develop goals and objectives Develop screening criteria We are Develop and evaluate (screen) strategies here Identify strategies to bring forward into NEPA
























Beltline Flex Lane





Source: Strand Associates Inc

Beltline Flex Lane Performance July - December 2022



- In 2019, it took 25 to 38 minutes to travel westbound between I-39/90 and Verona Road in the morning.
- · In 2022 with the Flex Lane in operation, the same westbound trip between I-39/90 and Verona Road took 12 to 15 minutes, a reduction of up to 60 percent.



Total Number of Crashes (Average per Month)	
2015-2019	2022 w/Flex Lane
53	43

Total Number of Fatal/Injury Crashes (Average per Month)	
2015-2019	2022 w/Flex Lane
4.7	3.8

Note: Reported crash information is from July 1 through December 31 of each year shown.



Note: Safety and Operations comparisons noted are from pre-pandemic (2019) and post-pandemic (2022) timeframes.




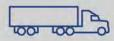


















Travel Lanes Interchanges Weaves

New street



Components





Example: Transit Signal Priority, Source: Madison Metro Transit



crossings and connections Road Crossings and Connections





Pedestrian & Bicycle



Park & Ride


























interchange

Mainline and Interchange Component Priorities

Travel Lanes




Weaves



Source: Mobility 35, Texas Department of Transportation

Interchanges



Example: US 51/Stoughton Rd Interchange at the Beltline, Source: Google 2023

























Component Priorities

- PEL objectives screening
- Composite TAC/PAC, PIMs, EJ feedback
- Preliminary estimated impacts
- Accessibility analysis























Beltline PEL Draft Strategy Packages

SP1 **Preserve and Maintain**

SP2 **Higher Priority Components**

Mid-to-High Priority Components SP3

SP4 All Retained Components




















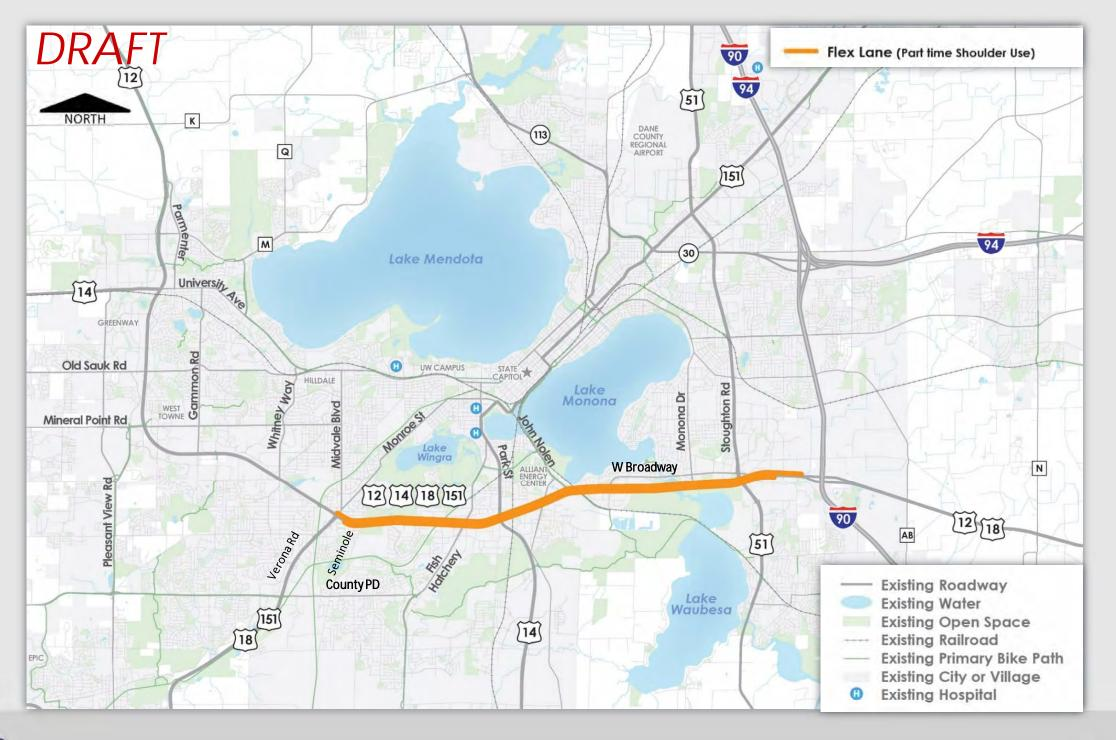


a) Draft Strategy Package 1 (SP1)



SP1: Preserve & Maintain

Travel Lanes


















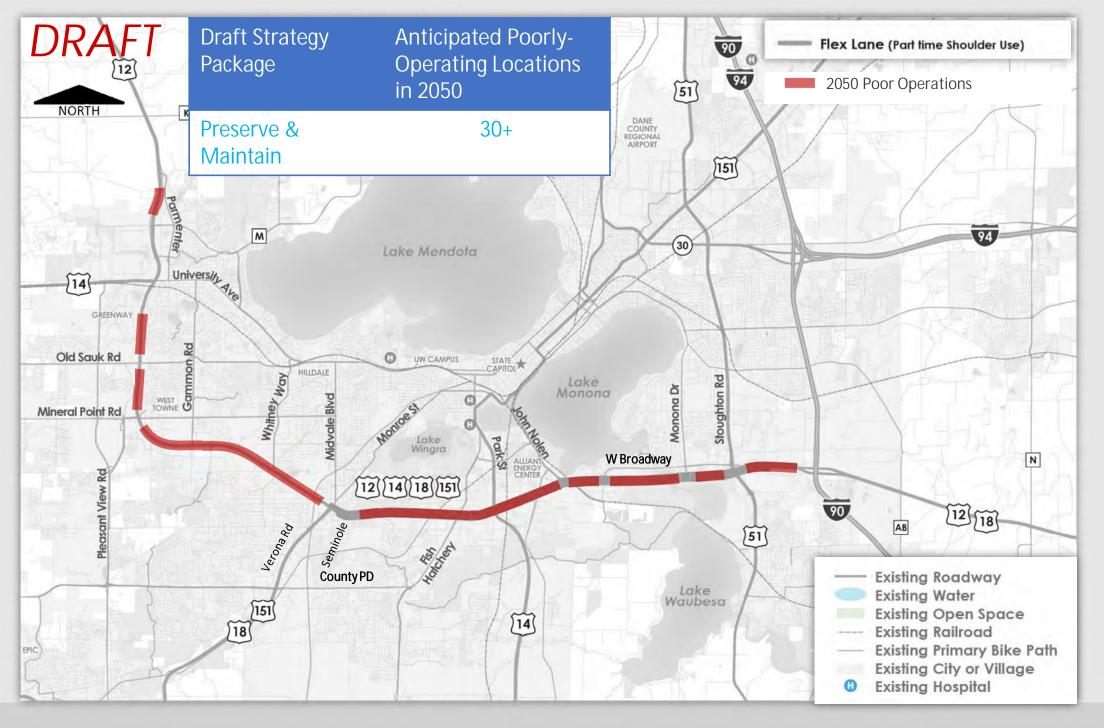






SP1: Preserve & Maintain

Travel Lanes (LOS Map)


















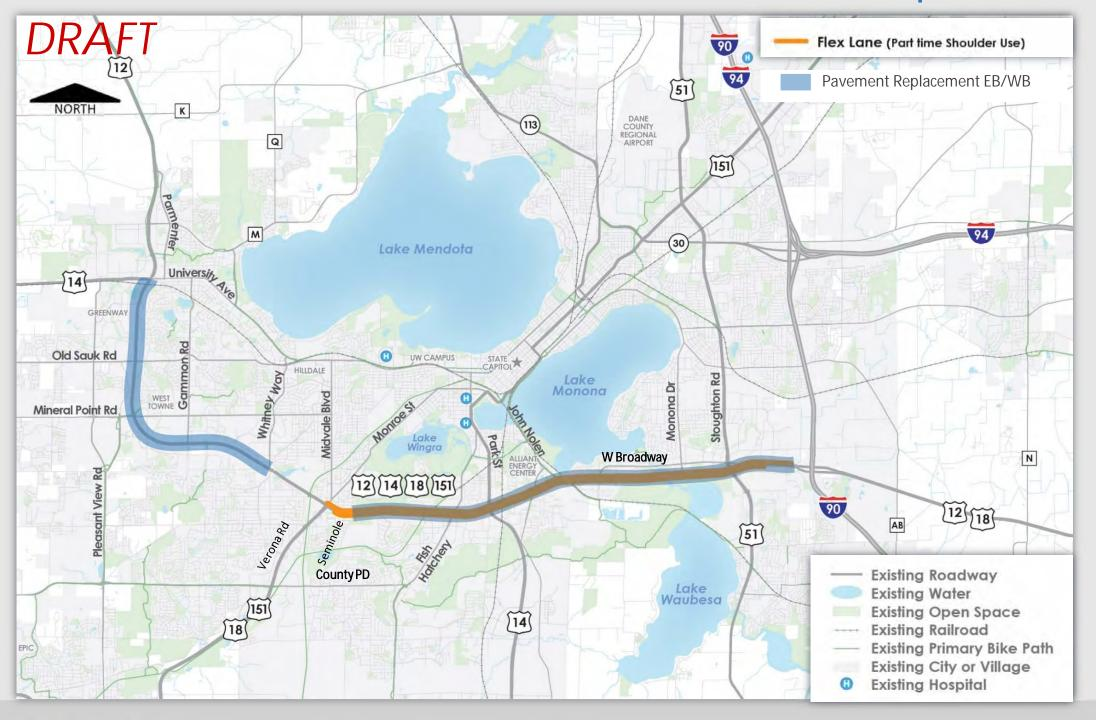








SP1: Preserve & Maintain Pavement Replacement














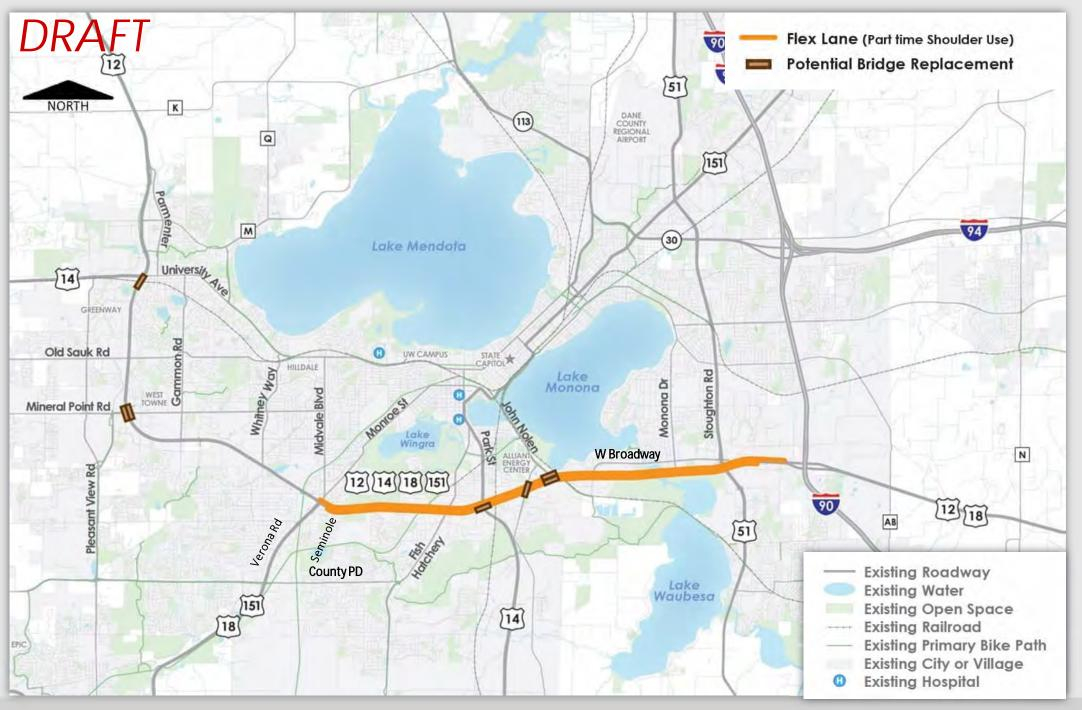








SP1: Preserve & Maintain Bridge Replacement















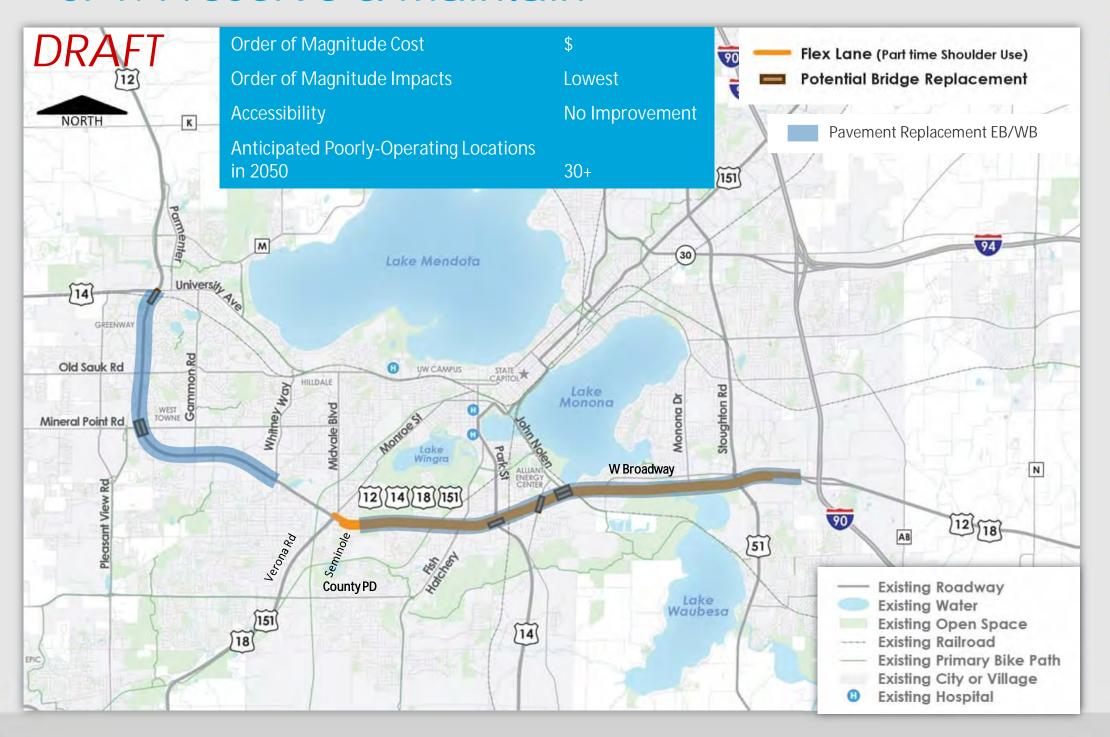








SP1: Preserve & Maintain



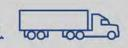
















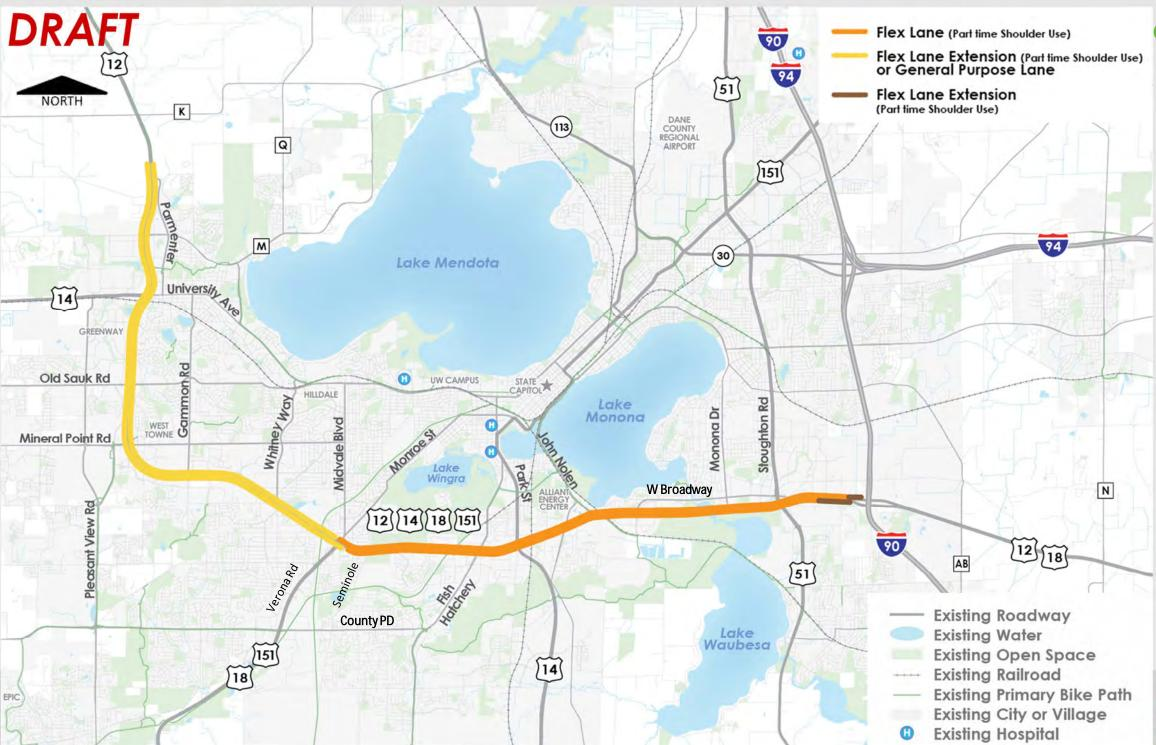


STRATEGY PACKAGE

b) Draft Strategy Package 2 (SP2)



Travel Lanes

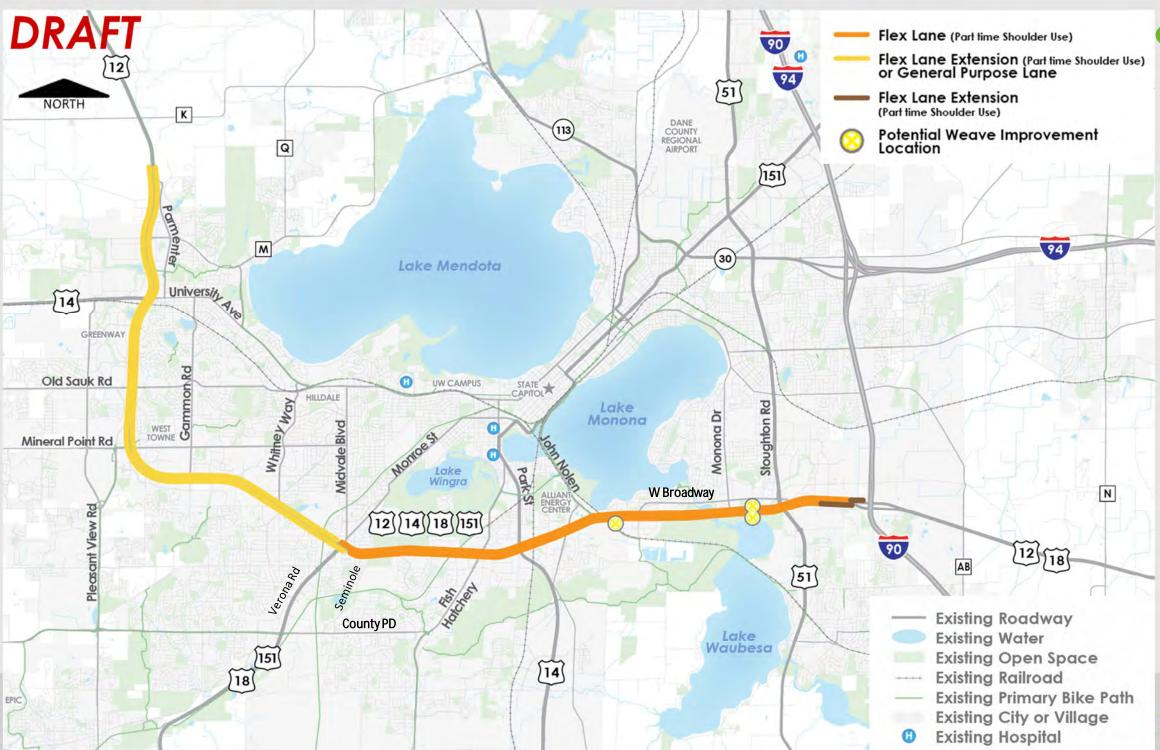









Weaves



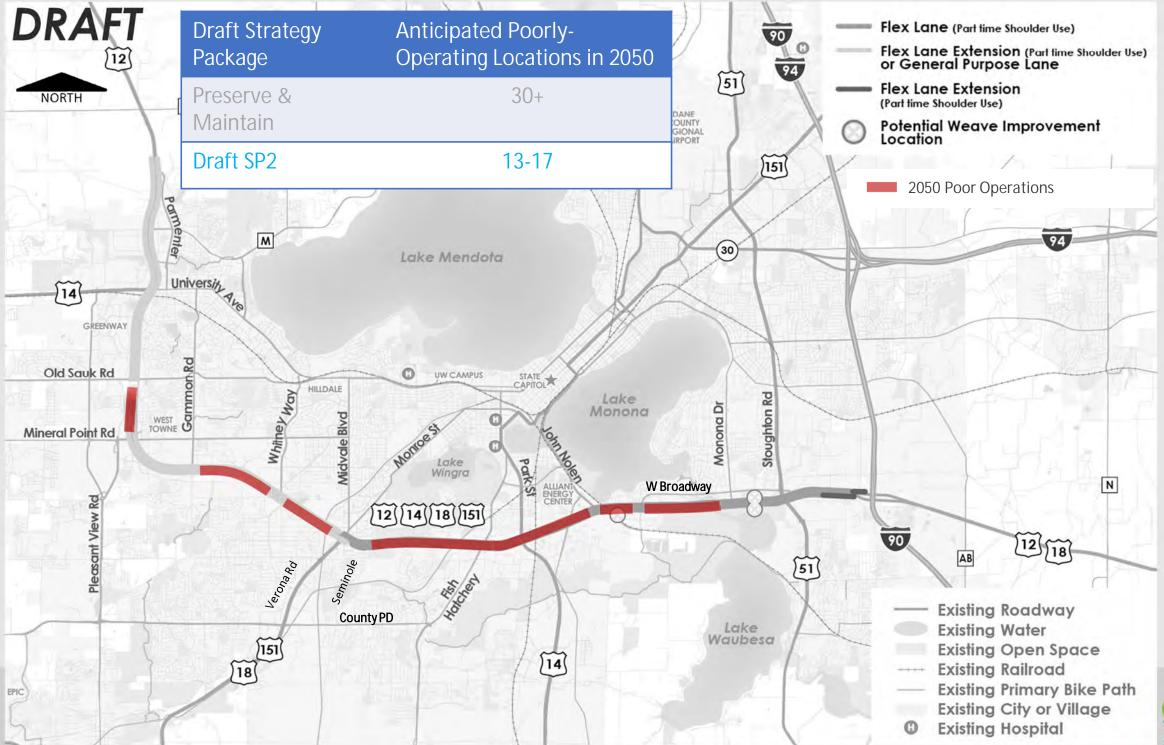




interchange improvements



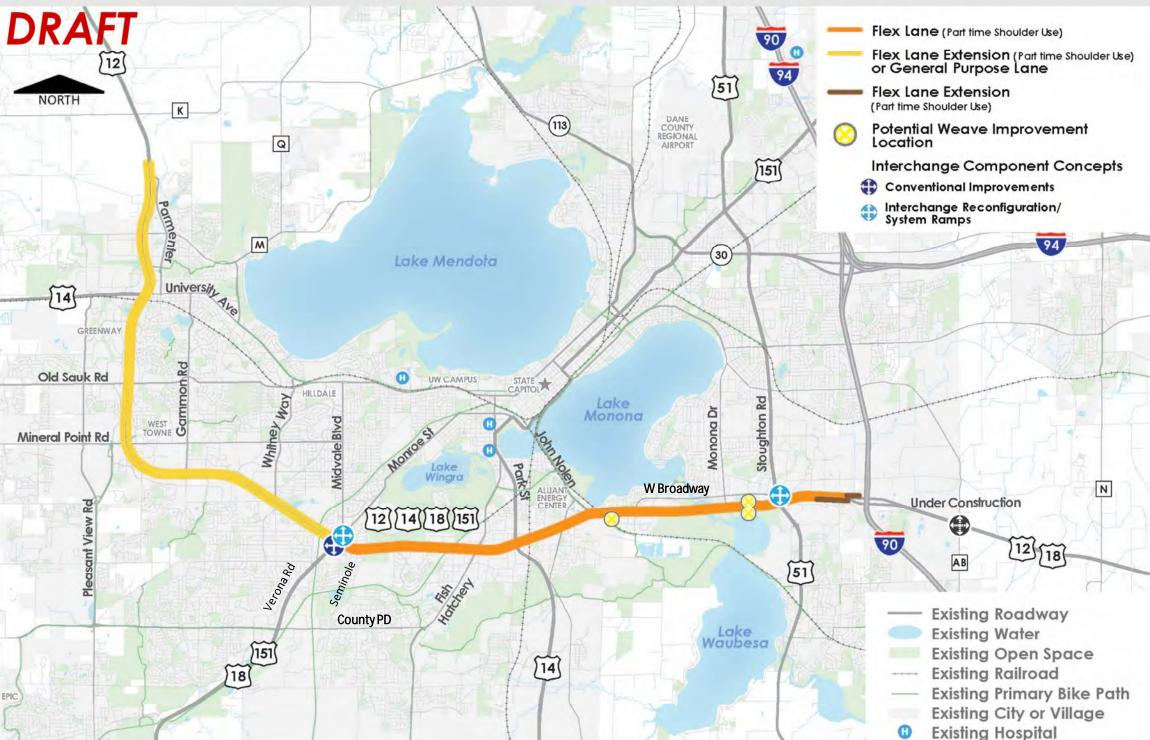
Travel Lanes & Weaves (LOS Map)







Interchanges



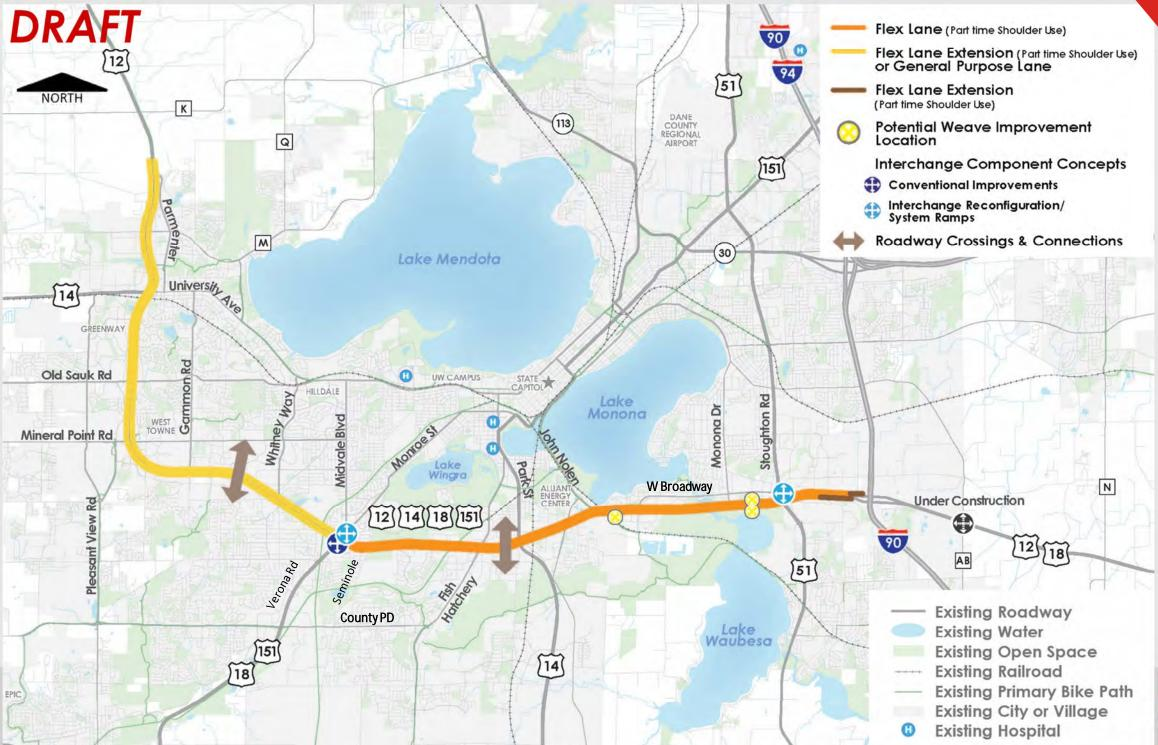




Wainline and interchange

Road Crossing

New street crossings and connections







Ped & Bicycle Crossing

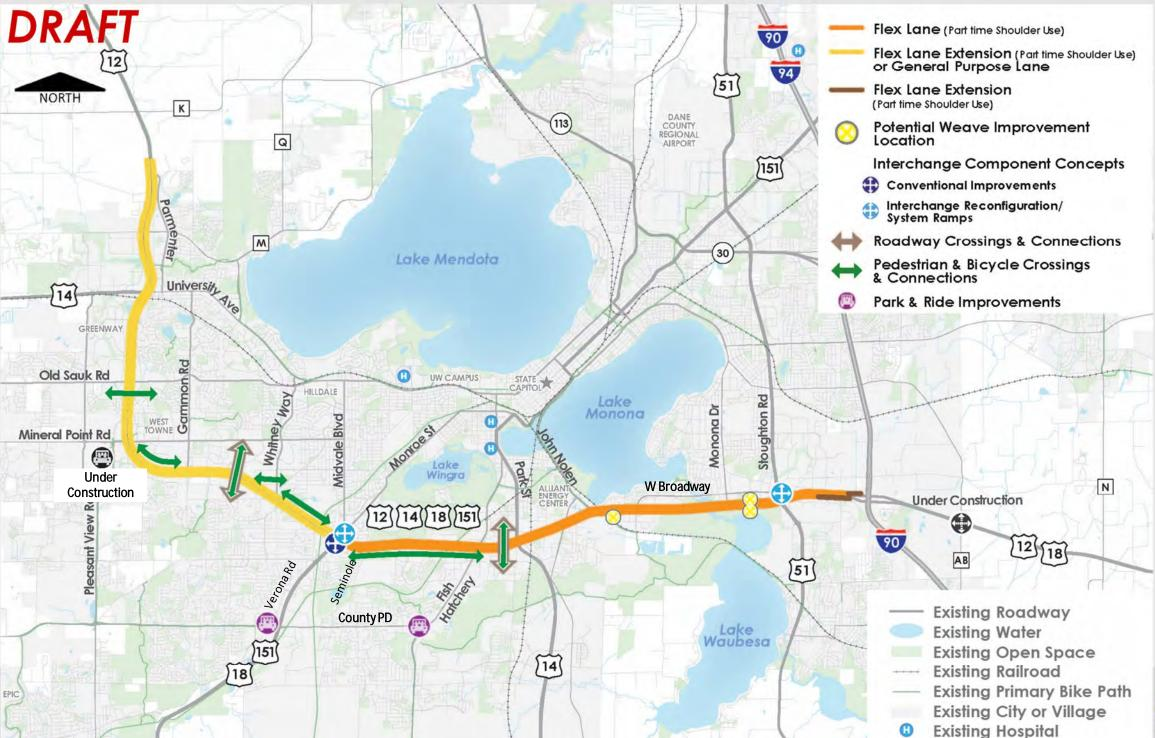








Park & Ride

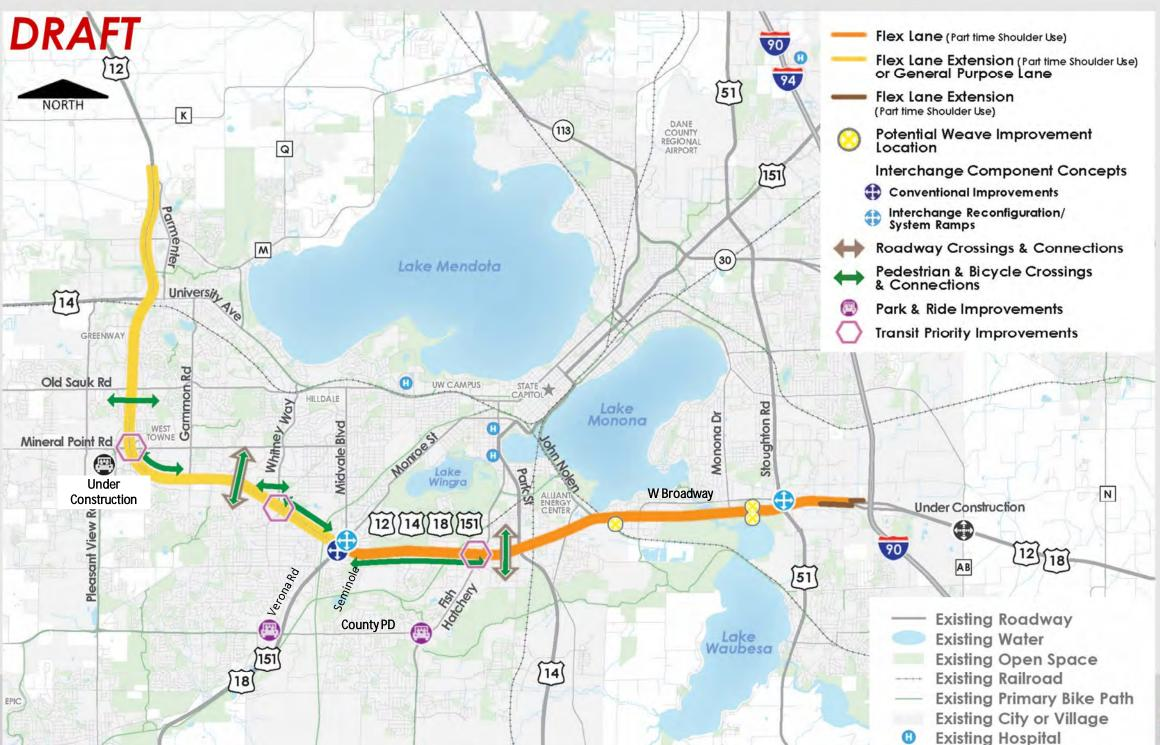








Transit

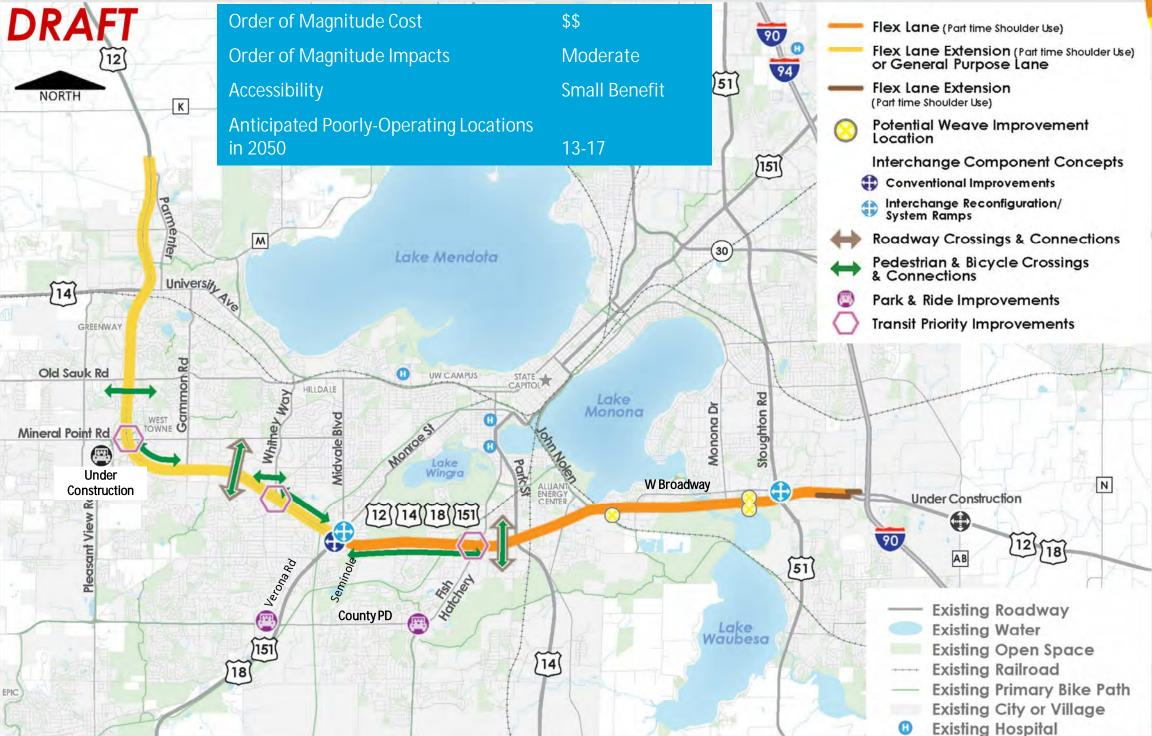








SP 2: Higher Priority Components Overall Package







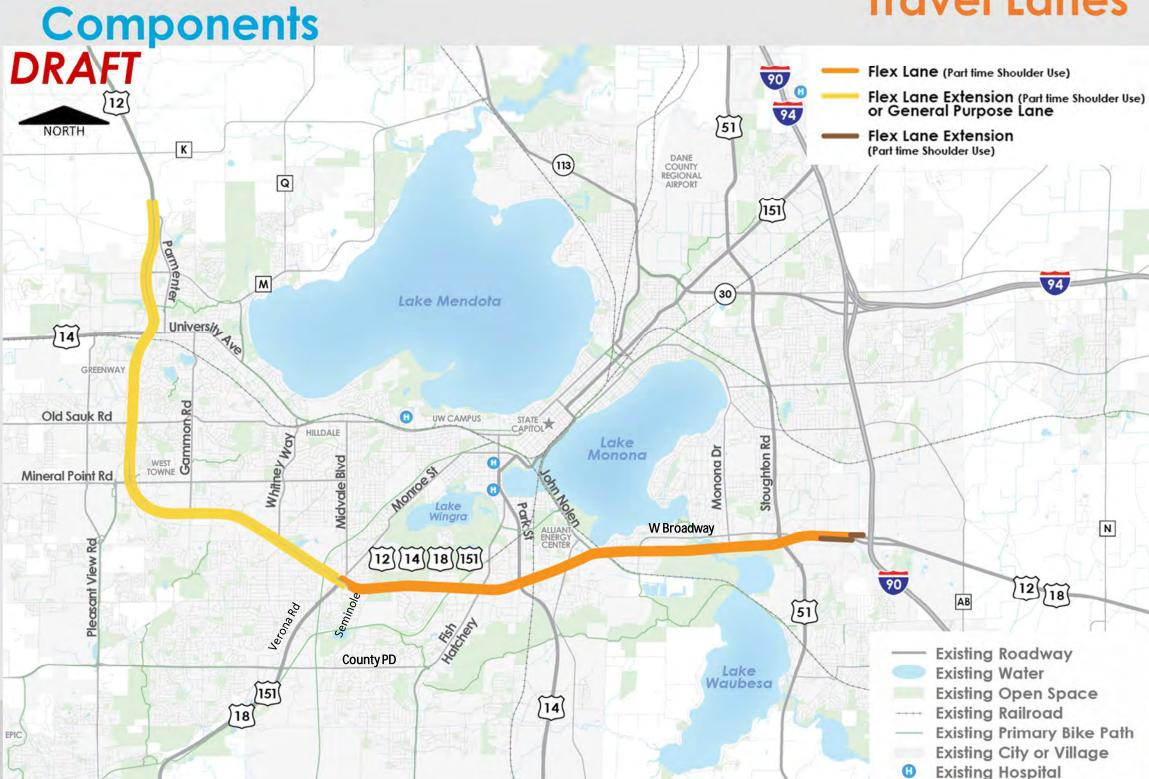
STRATEGY

c) Draft Strategy Package 3 (SP3)



SP 3: Mid-to-High Priority

Travel Lanes

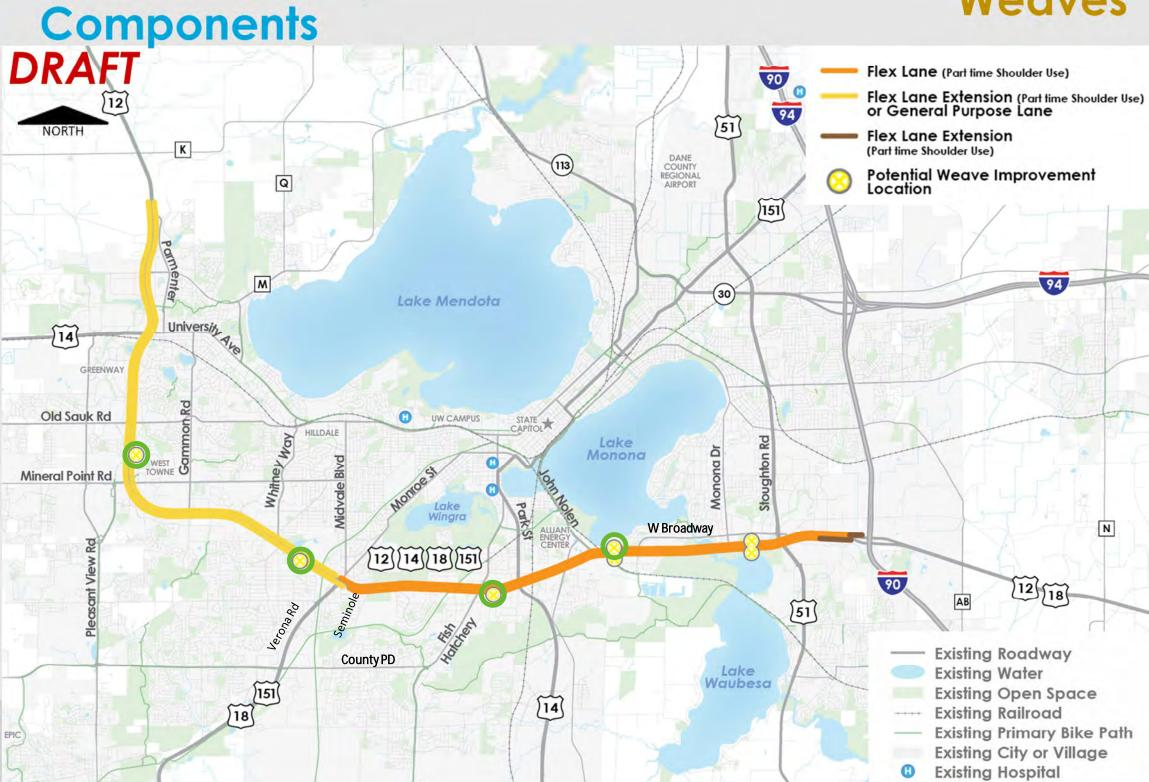






interchange improvements SP 3: Mid-to-High Priority





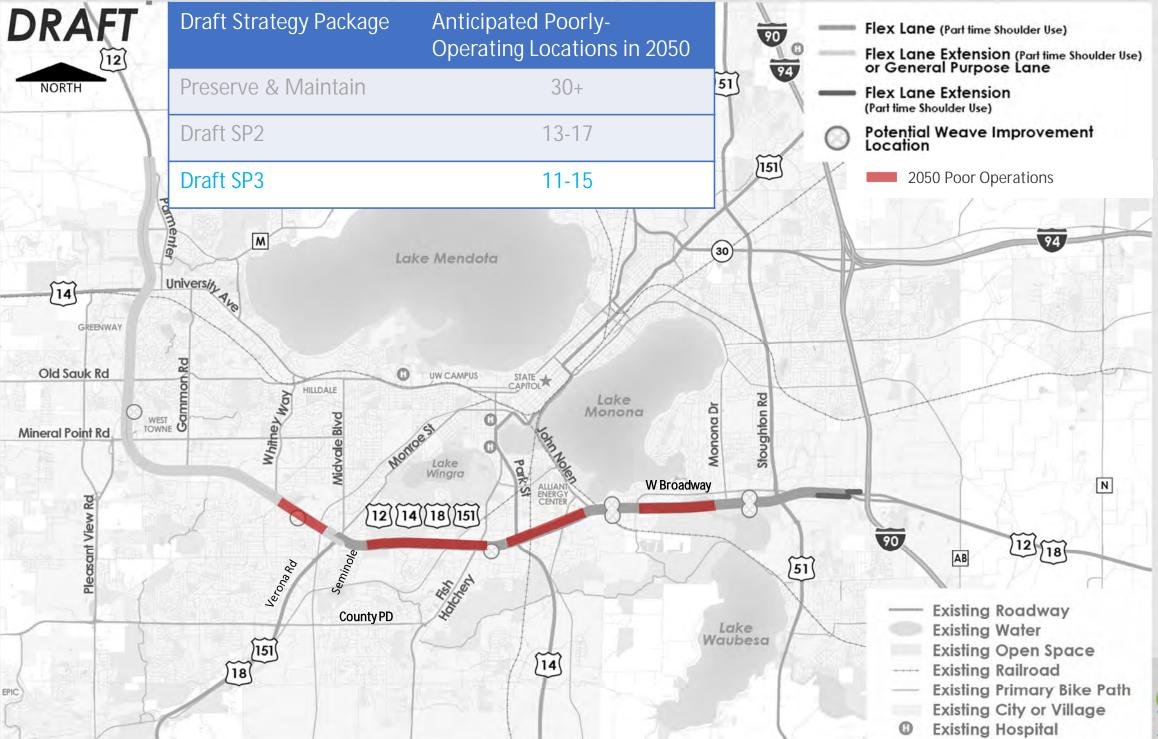




interchange improvements

SP 3: Mid-to-High Priority Components

Travel Lanes & Weaves (LOS Map)







SP 3: Mid-to-High Priority Components
DRAFT K

Interchanges

Flex Lane (Part time Shoulder Use) Flex Lane Extension (Part time Shoulder Use) or General Purpose Lane

Flex Lane Extension (Part time Shoulder Use)

90

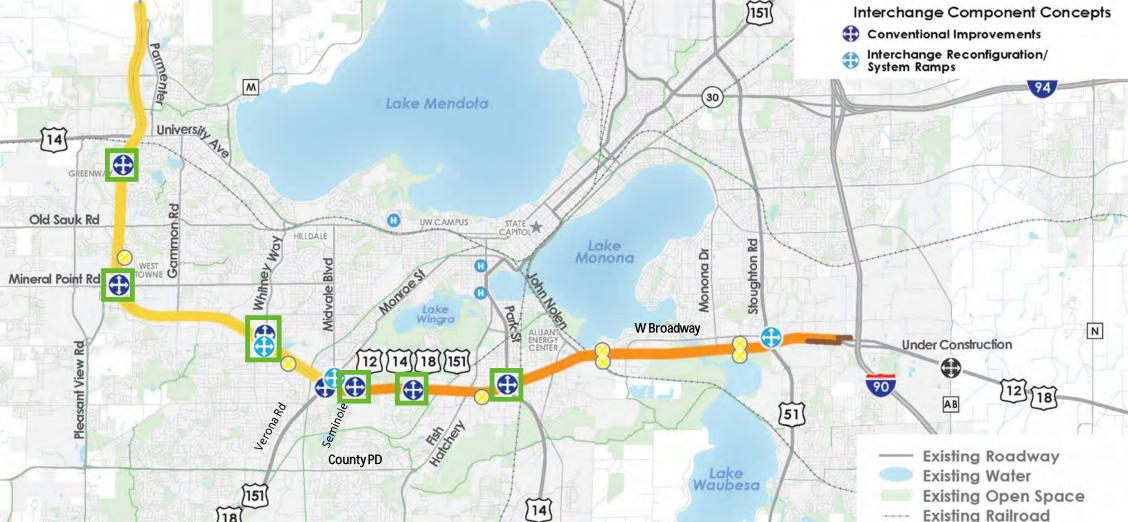
[51]

Potential Weave Improvement Location

Interchange Component Concepts

Existing Primary Bike Path Existing City or Village

Existing Hospital







interchange improvements

SP 3: Mid-to-High Priority Road Crossing Components
DRAFT Flex Lane (Part time Shoulder Use) 90 Flex Lane Extension (Part time Shoulder Use) or General Purpose Lane [51] NORTH Flex Lane Extension K (Part time Shoulder Use) **Potential Weave Improvement** Location [151] Interchange Component Concepts Conventional Improvements Interchange Reconfiguration/ System Ramps **Roadway Crossings & Connections** (30) Lake Mendota University ALO [14] GREENWAY Old Sauk Rd UW CAMPUS STATE CAPITOL HILLDALE Lake Monona Mineral Point Rd Lake Wingra N W Broadway **Under Construction** [12][14][18][151] 12 [18] [51] **Existing Roadway** County PD Lake **Existing Water** Waubesa **Existing Open Space** 114 **Existing Railroad Existing Primary Bike Path Existing City or Village Existing Hospital**





New street crossings and connections

SP 3: Mid-to-High Priority Ped & Bicycle Components
DRAFT Crossing Flex Lane (Part time Shoulder Use) 90 Flex Lane Extension (Part time Shoulder Use) or General Purpose Lane [5] NORTH Flex Lane Extension K (Part time Shoulder Use) (113) **Potential Weave Improvement** Q [151] Interchange Component Concepts Conventional Improvements Parmenter . Interchange Reconfiguration/
System Ramps Roadway Crossings & Connections (30) Lake Mendota Pedestrian & Bicycle Crossings & Connections University ALD [14] • Old Sauk Rd UW CAMPUS STATE CAPITOL HILLDALE Lake Monona Mineral Point Rd W Broadway N **Under Construction** [12][14][18][151] 12/18)51 **Existing Roadway** County PD Lake **Existing Water** Waubesa **Existing Open Space** 14 **Existing Railroad** Existing Primary Bike Path **Existing City or Village Existing Hospital**





SP 3: Mid-to-High Priority

Q

Components
DRAFT

K

NORTH

Park & Ride

Flex Lane (Part time Shoulder Use) Flex Lane Extension (Part time Shoulder Use) or General Purpose Lane



90

[151]

[5]

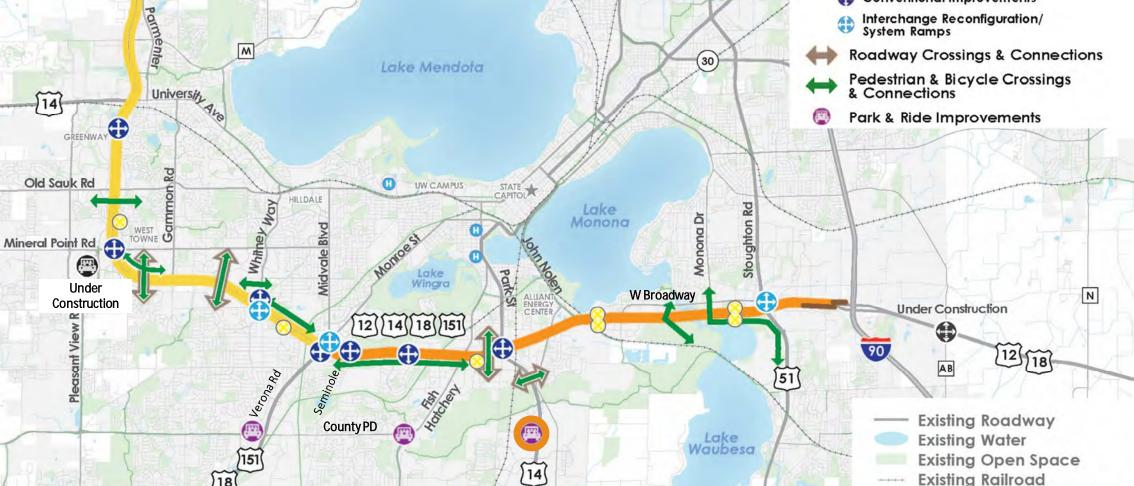
Potential Weave Improvement Location

Interchange Component Concepts

Existing Primary Bike Path Existing City or Village

Existing Hospital

- Conventional Improvements
- Interchange Reconfiguration/
 System Ramps



(113)





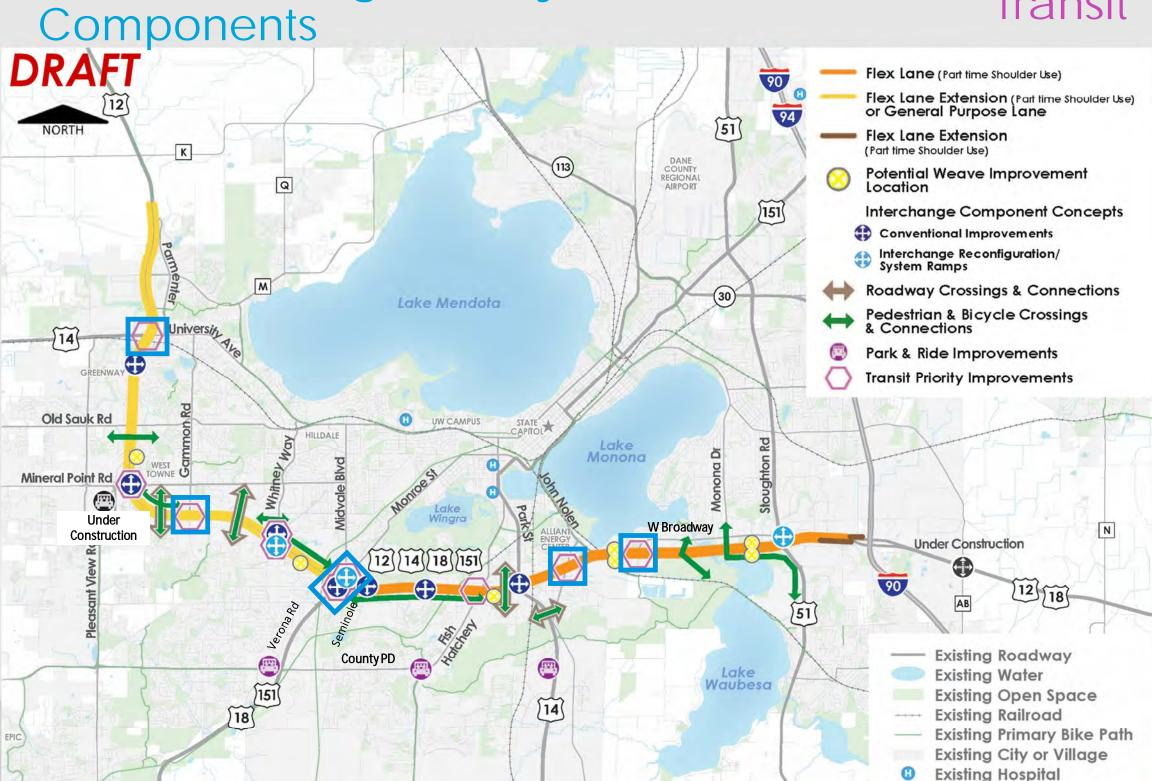


Park

SP 3: Mid-to-High Priority



Improved transit

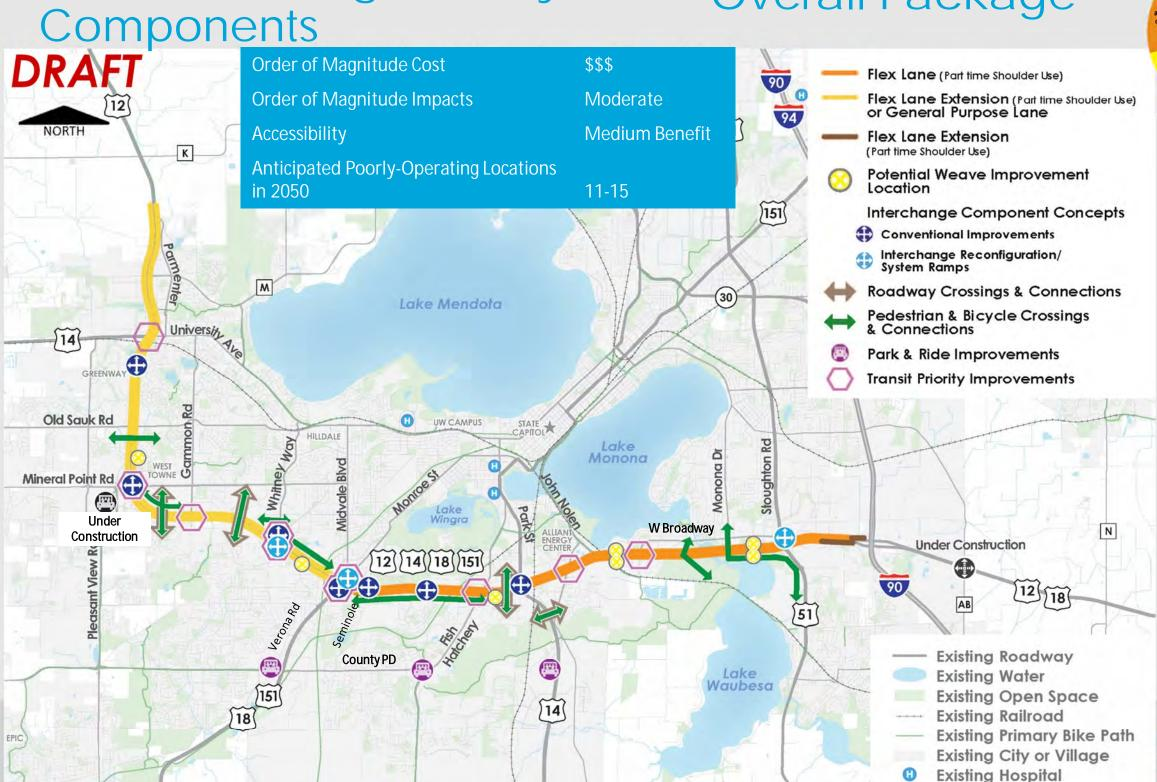






SP 3: Mid-to-High Priority Components

Overall Package





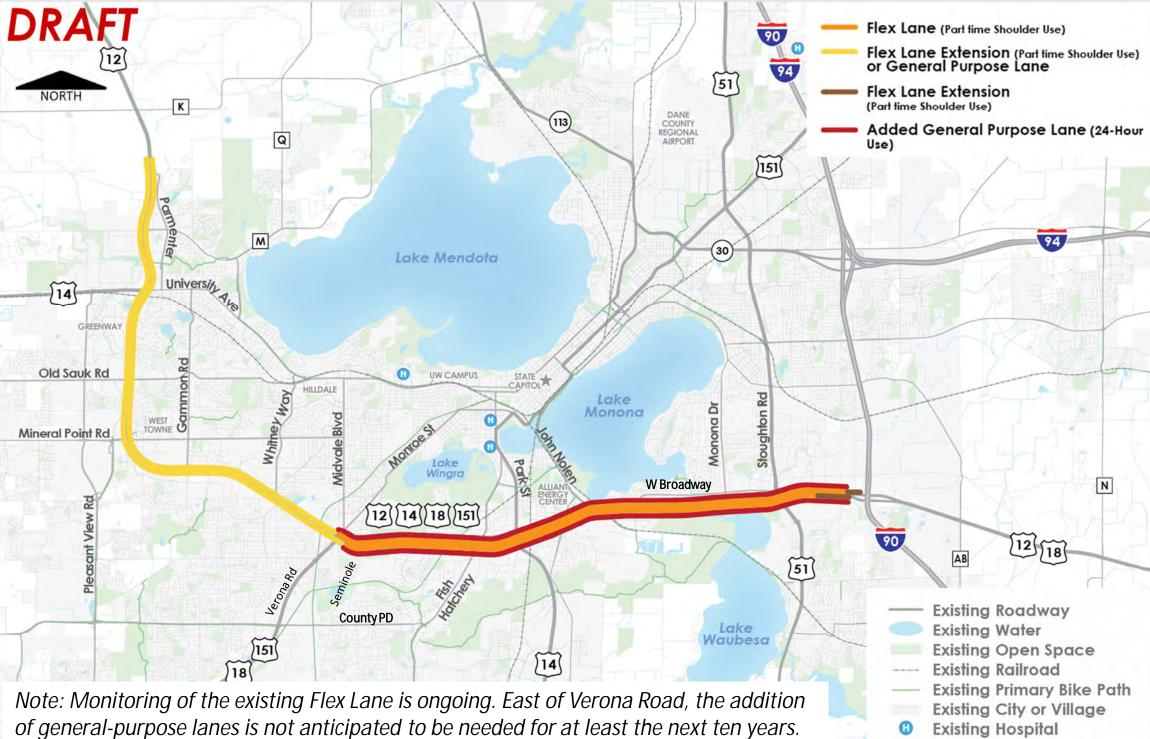


STRATEGY PACKAGE

d) Draft Strategy Package 4 (SP4)



Travel Lanes

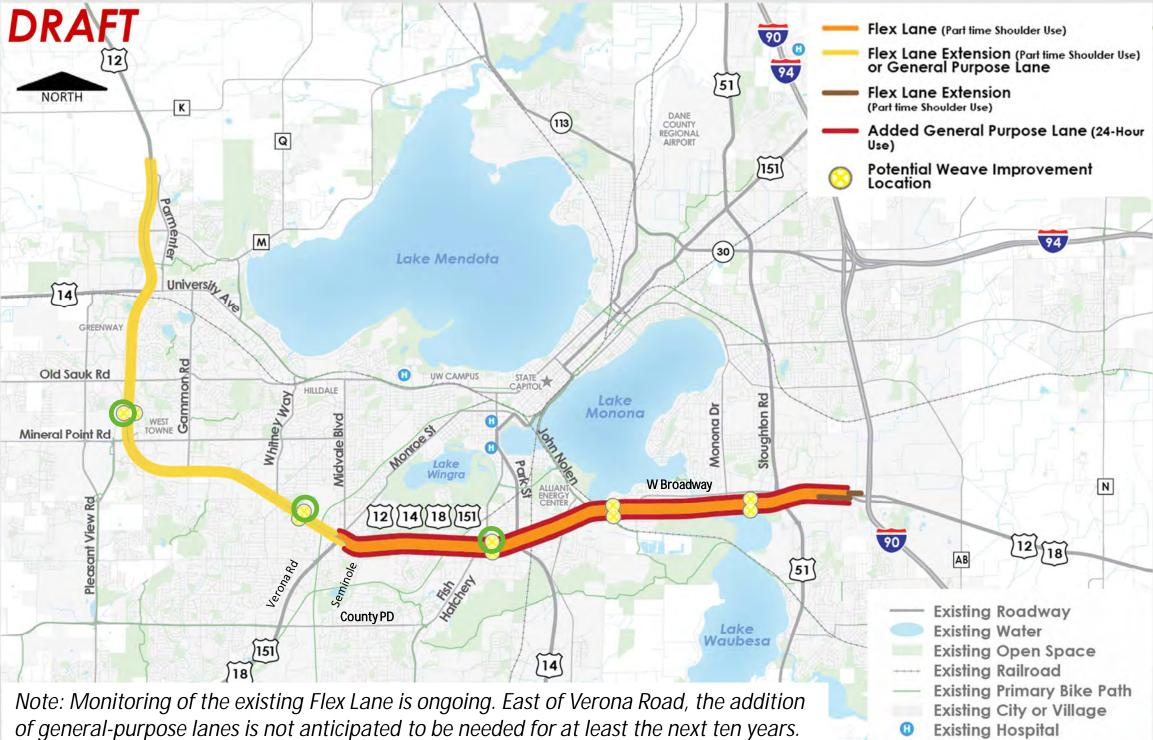






interchange improvements

Weaves

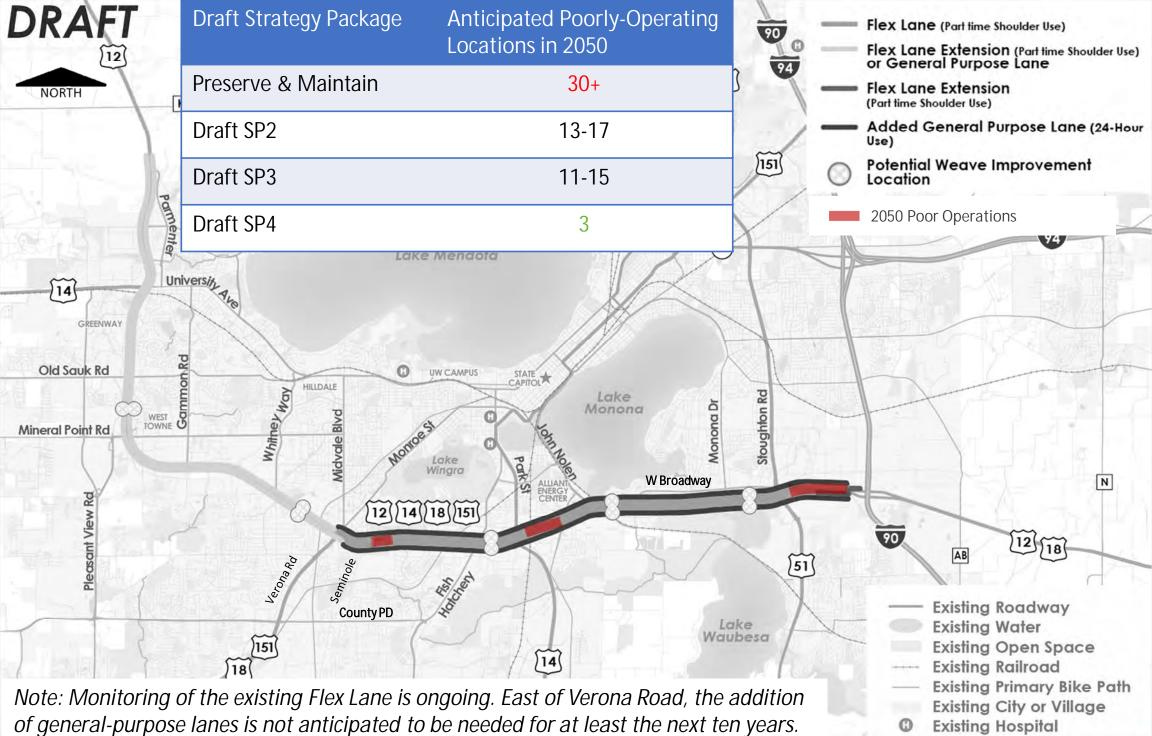






interchange improvements

Travel Lanes & Weaves (LOS Map)







Interchanges







interchange

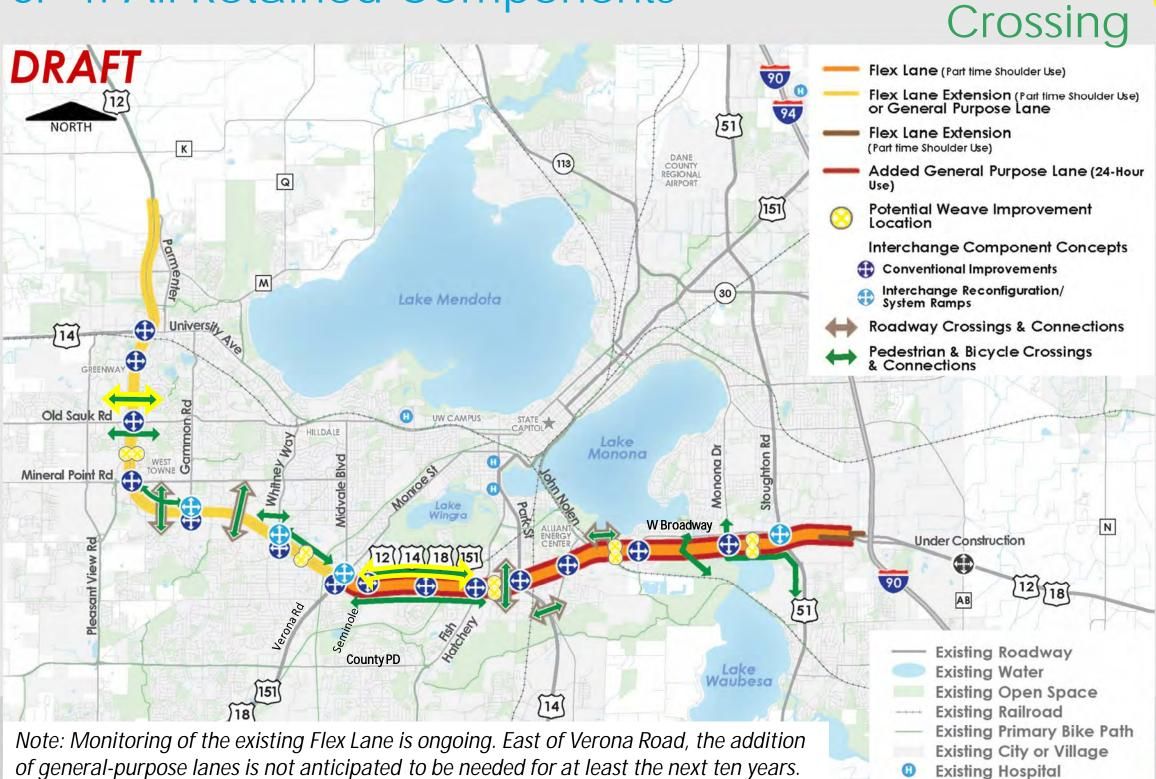
Road Crossing

New street crossings and connections









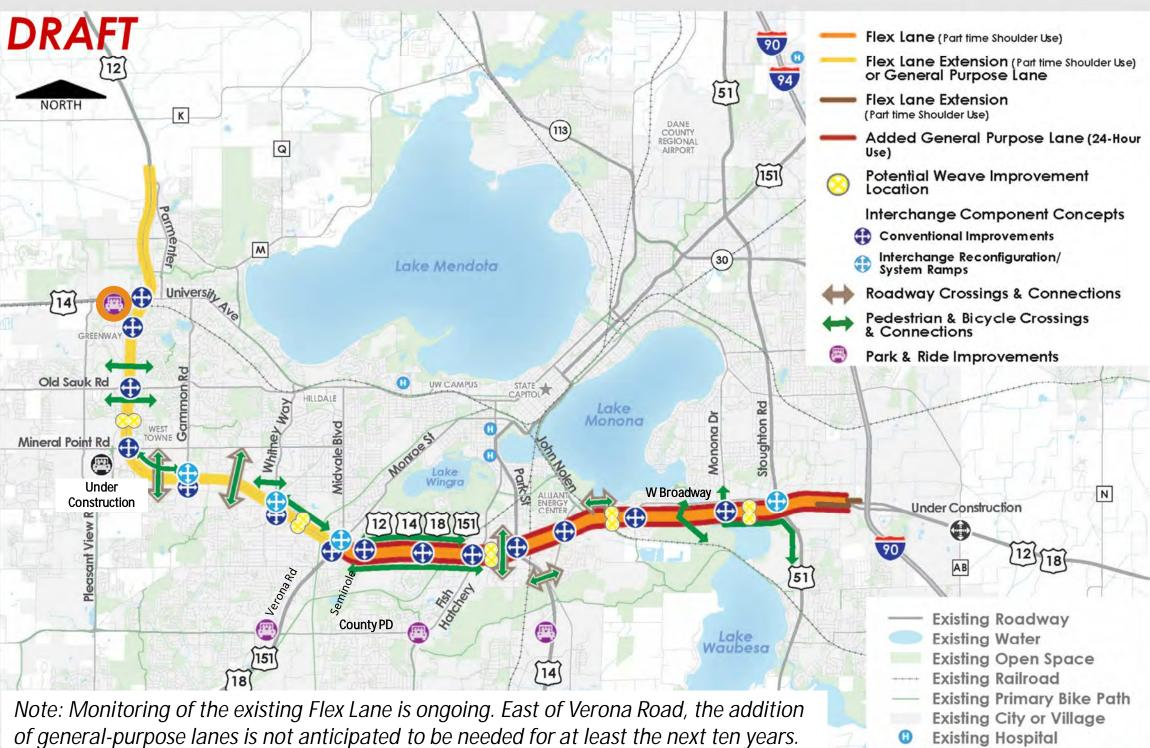




Ped & Bicycle

Existing Hospital

Park & Ride

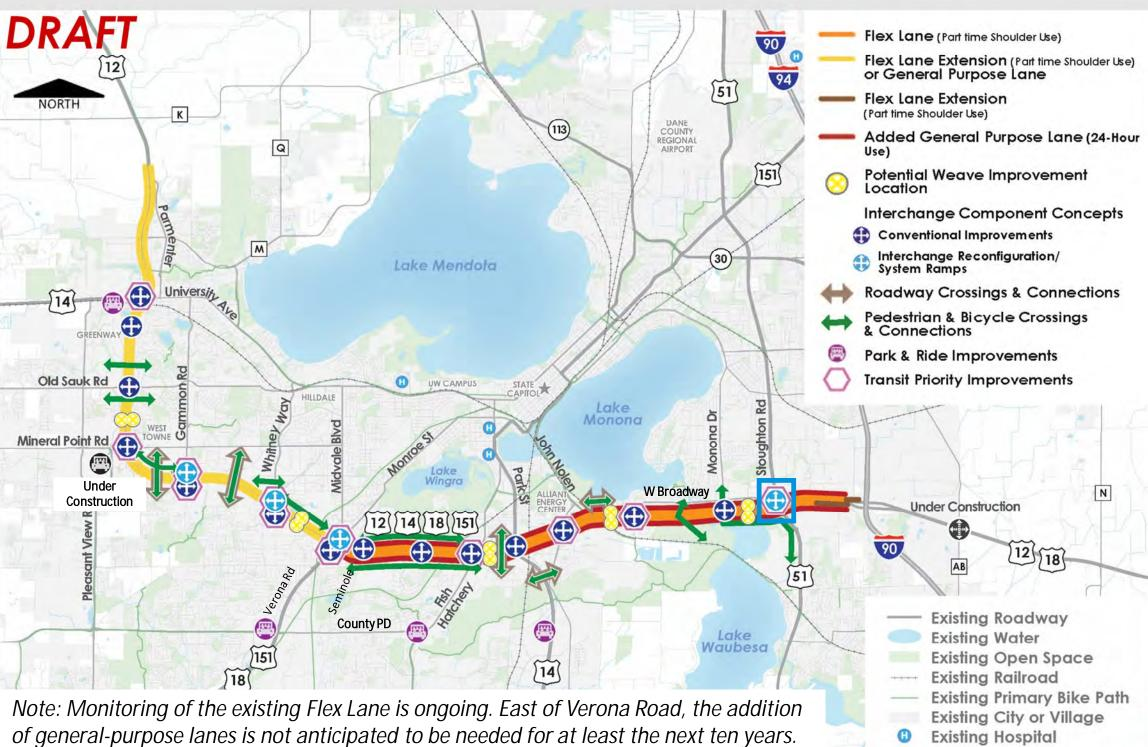








Transit

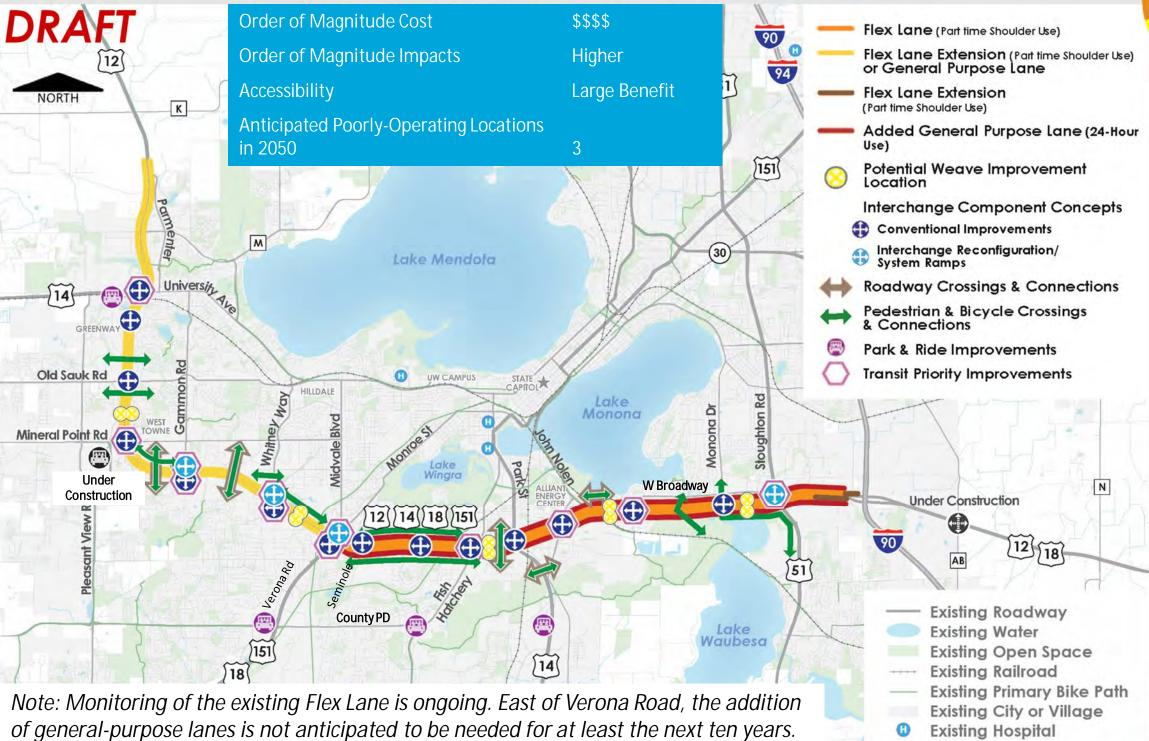








Overall Package








STRATEGY PACKAGE

7. Next Steps

























Major milestones ahead

- Select Preferred Strategy Package(s)
 - Summer 2023
- Present Preferred Strategy Package(s)
 - Fall 2023
- PEL Summary Report and completion
 - Early 2024
- NEPA (Detailed Study), Design, Construction
 - **2**024+



















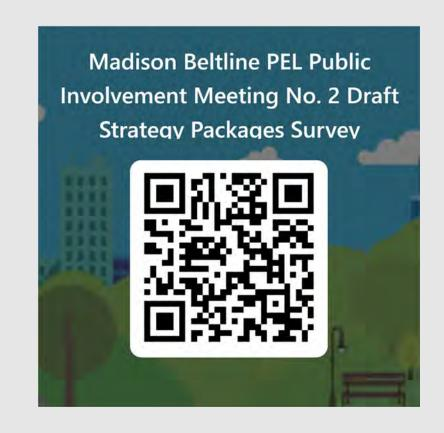






Opportunities to provide input

- Comment form
 - Online form on study website
- Draft Strategy Package Online Survey
 - Scan QR code
 - Online survey on study website
- Contact WisDOT Project Manager Jeff Berens
 - Information on website
- Please provide feedback by July 7, 2023



https://forms.office.com/r/rPsTtCgPD9























Ouestions and Answers

WisDOT Contact Information

- Jeff Berens, WisDOT Beltline PEL Study Project Manager
- Email: Jeff.Berens@dot.wi.gov
- Phone: 608-245-2656
- Project Website: https://wisconsindot.gov/Pages/projects/by- region/sw/madisonbeltline/default.aspx











