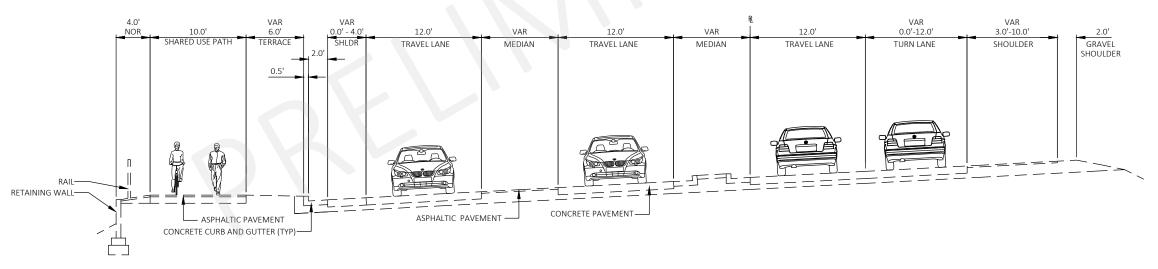


TYPICAL EXISTING SECTION

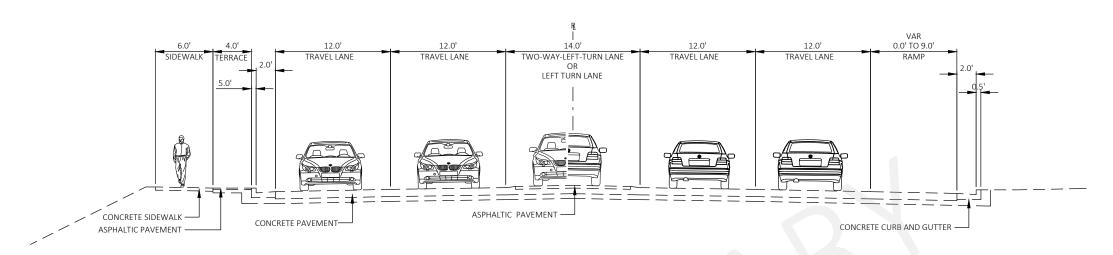
WIS 35
LA CROSSE CO LINE TO SUNNYSIDE DRIVE



TYPICAL EXISTING SECTION

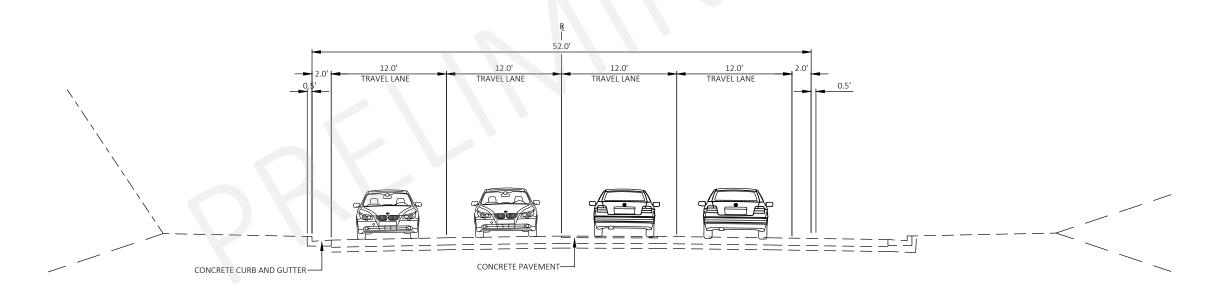
WIS 35 SUNNYSIDE DRIVE TO US 14/US 61

WIS 35 LA CROSSE CO LINE TO GARNER PLACE LA CROSSE COUNTY



TYPICAL EXISTING SECTION WIS 35

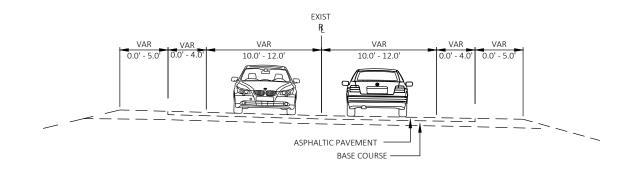
WIS 35 NORTH OF US 14/US 61



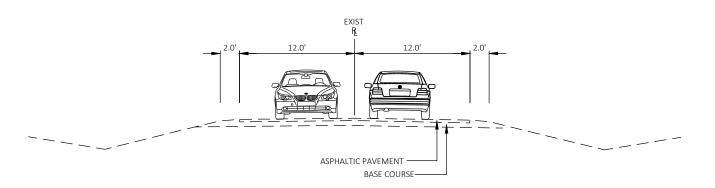
TYPICAL EXISTING SECTION

US 14/US 61

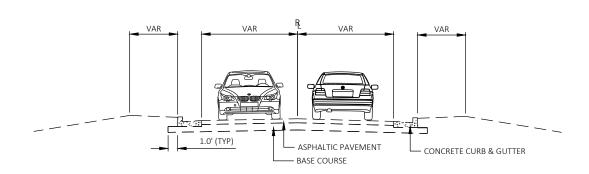
WIS 35 LA CROSSE CO LINE TO GARNER PLACE LA CROSSE COUNTY



TYPICAL EXISTING SECTION COUNTY GI



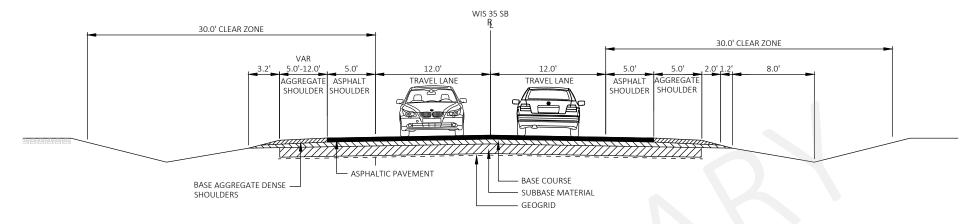
$\frac{\text{TYPICAL EXISTING SECTION}}{\text{COUNTY K}}$



TYPICAL EXISTING SECTION - SIDE ROADS

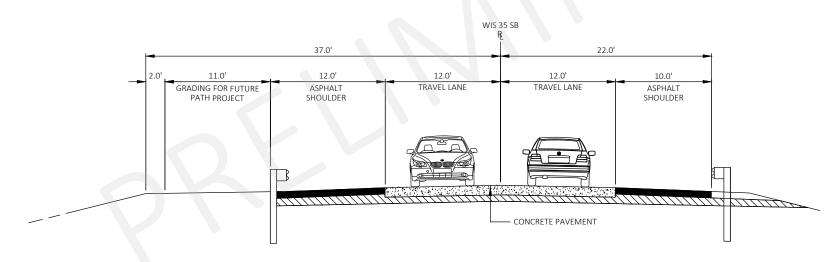
CALVERT RD
FIRECLAY CT
GARNER PL
OLD TOWN HALL RD
RIVERVIEW DR

WIS 35 LA CROSSE CO LINE TO GARNER PLACE LA CROSSE COUNTY



TYPICAL FINISHED SECTION

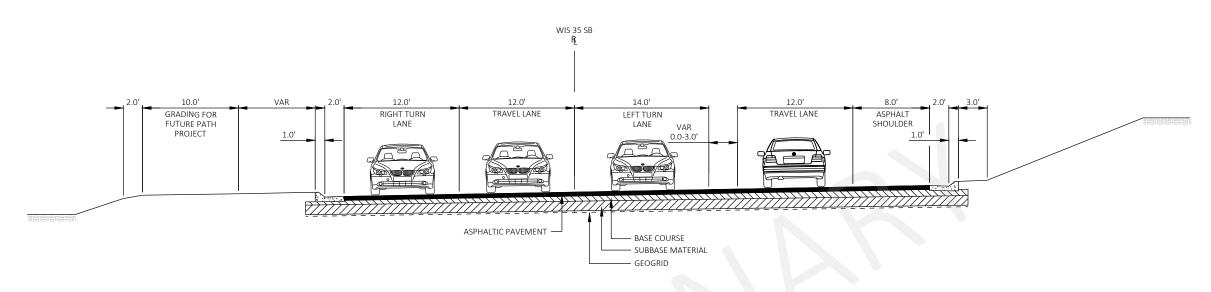
WIS 35 LA CROSSE CO LINE TO COUNTY K



TYPICAL FINISHED SECTION

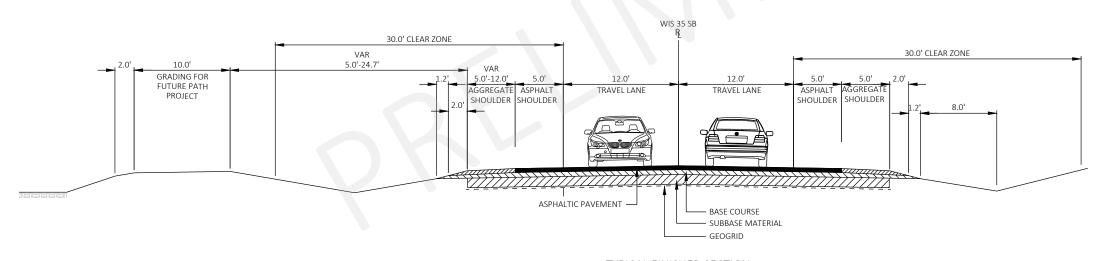
WIS 35 BEAMGUARD BY BRIDGE OVER MORMON CREEK

WIS 35 LA CROSSE CO LINE TO GARNER PLACE LA CROSSE COUNTY



TYPICAL FINISHED SECTION

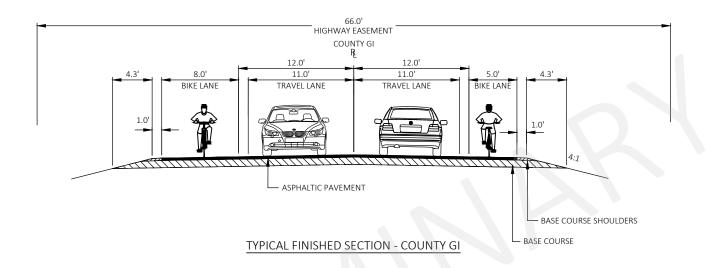
WIS 35 TURN LANES AT COUNTY K

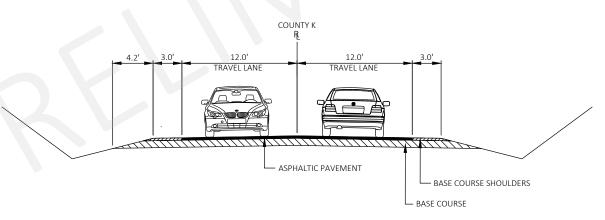


TYPICAL FINISHED SECTION

WIS 35 COUNTY K TO SUNNYSIDE DR

WIS 35 LA CROSSE CO LINE TO GARNER PLACE LA CROSSE COUNTY





TYPICAL FINISHED SECTION - COUNTY K

WIS 35 LA CROSSE CO LINE TO GARNER PLACE LA CROSSE COUNTY

