

WIS 69 Wittenwyler Rd & County C intersections

Green County

Public Involvement Meeting

April 12th, 2023

Presentation outline

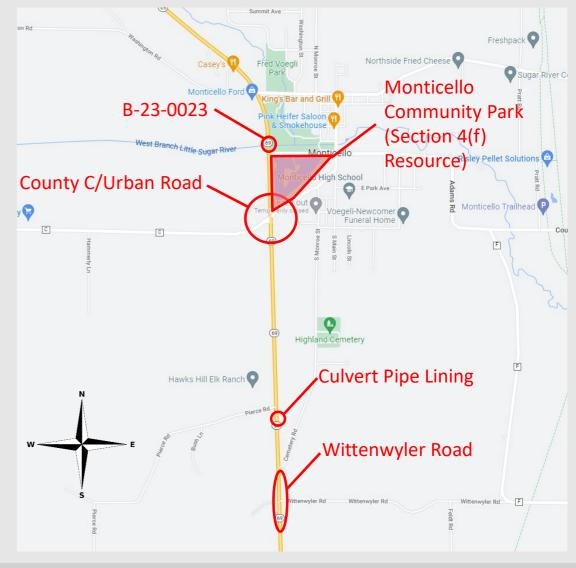
- 1. Project overview
- 2. Other projects
- 3. Bridge
- 4. Wittenwyler Road
- 5. County C/Urban Road
- 6. Business coordination
- 7. Project schedule
- 8. Contact information





Project overview

- West Branch Little Sugar River Bridge (B-23-0023)
- County C/Urban Road intersection
- Culvert pipe improvement
- Wittenwyler Road intersection















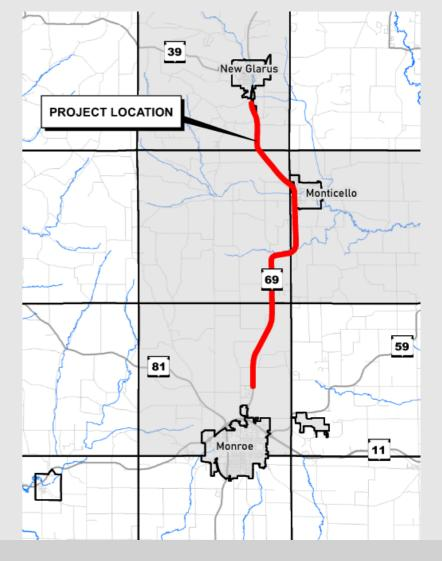




Other projects

Mill and overlay project:

- Monroe New Glarus
- Bushnell Creek to Cow Path Lane
- Construction scheduled 2026
- Advanceable to 2024 (if funding becomes available)

















Bridge

West Branch Little Sugar River Bridge (B-23-0023)

- Two 12-foot lanes
- 8-foot asphalt shoulder
- Cracking and staining
- Heavy rust and support loss
- Spalling on concrete




















Bridge

West Branch Little Sugar River Bridge (B-23-023)

- Deck replacement
- Paint girders
- Concrete surface repairs on abutments
- Add concrete approach slabs













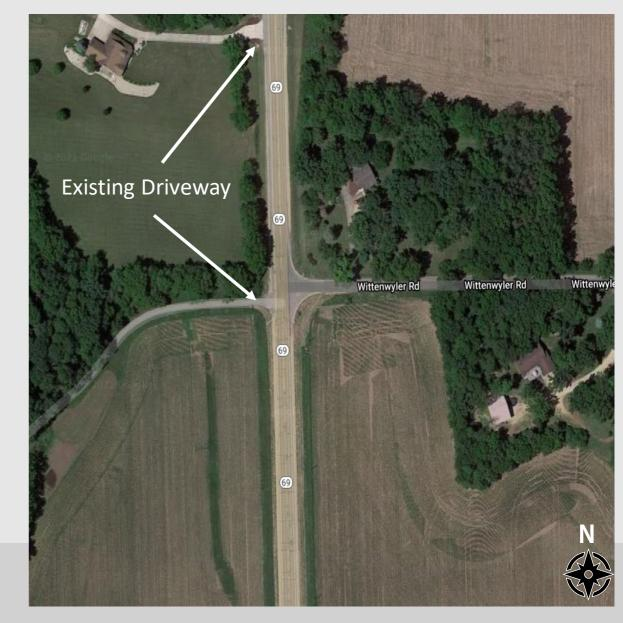






Wittenwyler Road

- T-intersection
- Two 12-foot lanes
- Varying asphalt shoulder width
- 3-foot gravel shoulder





















Wittenwyler Road







Wittenwyler Road

Add southbound left-turn lane

- 12-foot wide with paved shoulder
- Allows southbound traffic to pass vehicles turning left onto Wittenwyler Road
- Improves traffic flow and safety





County C/Urban Road intersection

- 10 crashes from 2016 to 2020
 - 8 angle
 - 1 rear-end
 - 1 sideswipe
- Highest crash rate in Green County
- One of the top 25 intersections in Wisconsin ranked by fatal and serious injury crash rate
 - 6 injury crashes
 - 1 fatal crash





- Highway Safety Improvement Program (HSIP)
 - Program goal –achieve significant reduction in traffic fatalities and serious injuries on public roads
 - Requires a data-driven, strategic approach to improve the safety of the road while maintaining performance for years to come
 - Federal-aid program that funds projects with quick timeframes and smaller budgets





- Highway Safety Improvement Program (HSIP)
 - Several improvement alternatives studied during the application process
 - Alternatives for County C and Urban Road were presented to the public virtually in November 2021
 - Roundabout was selected as WisDOT preferred alternative























Alternatives

- Offset T-Intersections
 - Improves sight lines
 - 18 conflict points
 - Reduces rear end and sideswipe crashes (2 of the 10)
 - Does not eliminate potential for serious accident crashes
 - Public comments divided
 - 18 responses in support























Alternatives

- Urban Road Closure with Cul-de-Sac
 - Improves sight lines
 - 9 conflict points
 - Reduces rear end and sideswipe crashes (2 of the 10)
 - Reduces some angle crashes with the roadway removal (3 of the 10)
 - Does not eliminate potential for serious accident crashes
 - Public comments divided
 - 16 responses in support























Alternatives

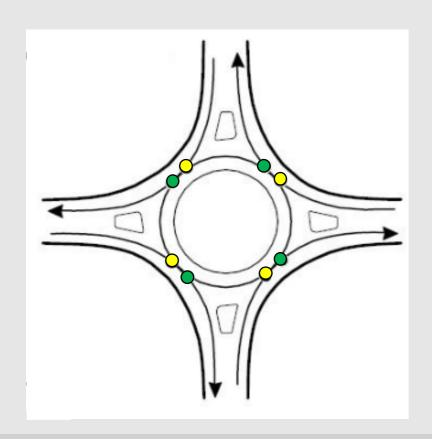
- Roundabout (Preferred)
 - Reduces vehicle speed
 - Simplifies drivers' decision making
 - Significant operational improvement
 - 8 conflict points
 - Decreases the severity of crashes (8 of the 10)
 - Public comments divided
 - 19 responses in support







Vehicle conflict points – Single lane roundabout



Conflict points

- Diverge:
- Merge:
- Crossing:
- Total:















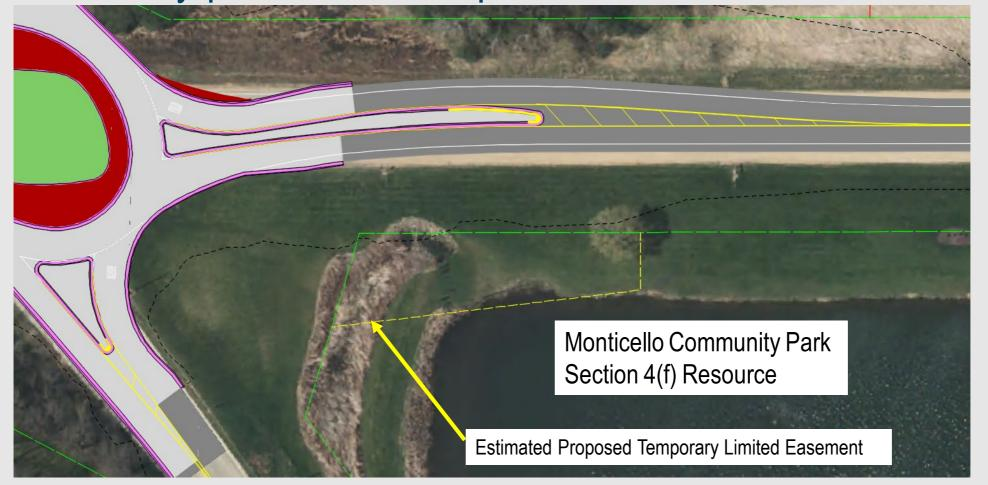






Monticello Community Park - Section 4(f)

 Proposed roundabout will have temporary impacts to the Monticello Community park and will require 0.22 acres of real estate



Monticello Community Park - Section 4(f)

 Proposed roundabout will have temporary impacts to the Monticello Community park and will require 0.22 acres of real estate



Traffic during construction

- B-23-023
 - Motorists can expect temporary signals reduction to one lane of traffic
- County C/Urban Road intersection
 - Motorists can expect lane shifts
 - Sideroad closures
- Wittenwyler Road intersection
 - Motorists can expect flagging and reduction to one lane of traffic





Preliminary real estate needs

- Permanent right of way is anticipated
- Temporary Limited Easements are anticipated





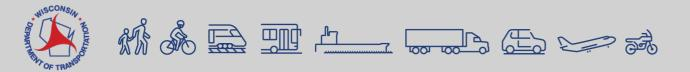
Project schedule

Public involvement meeting April 2023

Real estate acquisition begins Fall 2023

Final design plans
 August 2025

Construction
 2026



Business coordination We're in this together!

- Visit wisconsindot.gov/together
 - Tips, tools and resources
 - New (2021) business coordination guide
- Project team is here to help
 - What information would help you...
 - Inform customers about the project?
 - Coordinate with suppliers?
 - Communicate with employees?

















Contact information

Chad Wagner, P.E. WisDOT Consultant Project Manager **MSA Engineering** Pankratz Drive cwagner@msa.com (608) 242-6651

Anthony Johnson WisDOT Project Leader WisDOT Southwest Region 2101 Wright St Madison, WI 53704 anthonyr.johnson@dot.wi.gov (608) 246-3884

Project website: wisconsindot.gov/Pages/projects/by-region/sw/wis69-monticello/default.aspx

QR code to website:

















