

February 2, 2024

#### Division of Transportation Systems Development

Bureau of Project Development 4822 Madison Yards Way, 4<sup>th</sup> Floor South Madison, WI 53705

Telephone: (608) 266-1631 Facsimile (FAX): (608) 266-8459

# NOTICE TO ALL CONTRACTORS:

Proposal #02: 1646-08-72 C Westby, N Main Street Project High Echo Lane to Locust Street USH 14 Vernon County

# Letting of February 13, 2024

This is Addendum No. 01, which provides for the following:

# Special Provisions:

Added Special Provisions					
Article	Description				
No.	Description				
53	Research and Locate Existing Land Parcel and Right of Way Monuments, Item SPV.0060.015				
54	Verify and Replace Existing Land Parcel and Right of Way Monuments, Item SPV.0060.016				

## Schedule of Items:

Added Bid Item Quantities							
Bid Item	Item Description	Unit	Proposal Total Prior to Addendum	Quantity Added	Proposal Total After Addendum		
SPV.0060.015	Research and Locate Existing Land Parcel and Right of Way Monuments	EACH	0	123	123		
SPV.0060.016 Verify and Replace Existing Land Parcel and Right of Way Monuments		EACH	0	123	123		

# Plan Sheets:

Revised Plan Sheets					
Plan Sheet	Plan Sheet Title (brief description of changes to sheet)				
568 – 569	Plan and Profile (revised slope intercepts)				
574 – 575	Plan and Profile (revised slope intercepts)				

Added Plan Sheets				
Plan Sheet	Plan Sheet Title (brief description of why sheet was added)			
510 A	Miscellaneous Quantities (new R/W items)			
569 A	Plan and Profile (revised slope intercepts)			

The responsibility for notifying potential subcontractors and suppliers of these changes remains with the prime contractor.

Sincerely,

Mike Coleman

Proposal Development Specialist Proposal Management Section

# ADDENDUM NO. 01 1646-08-72 February 2, 2024

#### **Special Provisions**

# 53. Research and Locate Existing Land Parcel and Right of Way Monuments, Item SPV.0060.015.

#### **A** Description

This special provision describes researching and locating existing land parcel or boundary monuments and Right of Way monuments, as depicted on the transportation project plat(s) or traditional plat sheet(s) located in permanent easements, temporary easements, or construction permit areas, which may be lost or disturbed by construction operations.

#### **B** (Vacant)

#### **C** Construction

Perform work by, or under the direction of, a professional land surveyor licensed in the State of Wisconsin.

Prior to construction, research, locate and document monuments located in permanent easements, temporary easements and construction permit areas. Establish coordinate ties to the monuments accurate to current minimum state survey standards.

Prepare a monument location map showing the type of monuments found and their coordinates. The transportation project plat (TPP) is acceptable as a base map for the monument location map. Provide a copy of the monument location map to the engineer and region right-of-way plat coordinator.

Verify and reset monument locations after construction is complete under the item titled Verify and Replace Existing Land Parcel and Right of Way Monuments.

#### **D** Measurement

The department will measure the Research and Locate Existing Land Parcel and Right of Way Monuments bid item by each unit acceptably completed.

#### E Payment

The department will pay for measured quantities at the contract unit price under the following bid item:

ITEM NUMBERDESCRIPTIONUNITSPV.0060.015Research and Locate Existing Land Parcel and Right of Way MonumentsEACH

Payment is full compensation for all research, field survey, locating, and data recording necessary to locate and establish coordinates for existing monuments within the construction limits prior to construction; furnishing a professional land surveyor; preparing, annotating and delivering the monument location map.

## 54. Verify and Replace Existing Land Parcel and Right of Way Monuments, Item SPV.0060.016.

#### A Description

This special provision describes verifying the final location of, and replacing existing land parcel or boundary monuments and Right of Way Monuments, previously located under the item Research and Locate Existing Land Parcel and Right of Way Monuments, that are lost or disturbed by construction operations.

This provision does not relinquish the contractor's responsibility of standard spec 107.11.

#### **B** Materials

Provide minimum sized replacement monuments as follows:

- Locations outside of pavement areas:
  - 1-inch inside diameter by 24 inch long iron pipe
  - 3/4-inch diameter by 24 inch long rod or rebar
- Locations in asphalt pavement areas:
  - Survey spike
  - Mag nail
- Locations in concrete pavement areas:
  - Drilled hole
  - Chiseled mark

#### **C** Construction

Perform work by, or under the direction of, a professional land surveyor licensed in the State of Wisconsin.

After construction is completed, verify the location of all monuments previously located with the item Research and Locate Existing Land Parcel Monuments. Replace any monuments that were disturbed or destroyed to current minimum state survey standards.

Prepare a monument location map showing the type of monuments originally found, the type of replacement monuments used to replace the disturbed or destroyed monuments, and monument coordinates. The transportation project plat (TPP) is acceptable as a base map for the monument location map. Create the location map with a PDF editing tool such as Adobe or Bluebeam. The monument location map shall explicitly state that the replaced monuments are not being certified as actual land parcel or boundary monuments, only that evidence of monuments were found and replaced. Attach a cover letter to the location map that contains a brief synopsis of the work completed. The cover letter shall be signed, stamped, and dated by a professional land surveyor. Provide a copy of the monument location map and cover letter to the engineer, the county surveyor, and the region plat coordinator.

#### D Measurement

The department will measure the Verify and Replace Existing Land Parcel and Right of Way Monuments bid item by each unit acceptably completed.

#### E Payment

The department will pay for measured quantities at the contract unit price under the following bid item:

ITEM NUMBER	DESCRIPTION	UNIT
SPV.0060.016	Verify and Replace Existing Land Parcel and Right of Way Monuments	EACH

Payment is full compensation for all survey work necessary to verify the location of all monuments previously located under the item Research and Locate Existing Land Parcel Monuments; replacing monuments that were disturbed or destroyed from their original location; furnishing monuments or other necessary tools; furnishing a professional land surveyor; preparing, annotating and delivering the monument location map and cover letter.

#### Schedule of Items

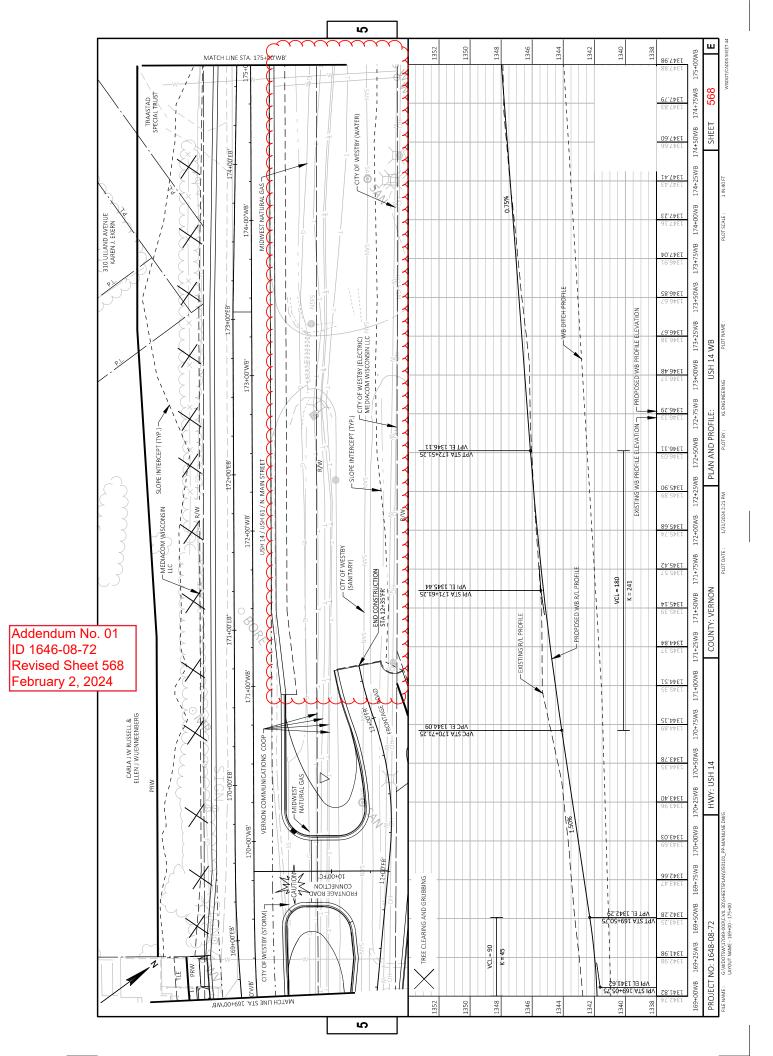
Attached, dated February 2, 2024, are the revised Schedule of Items Page 17.

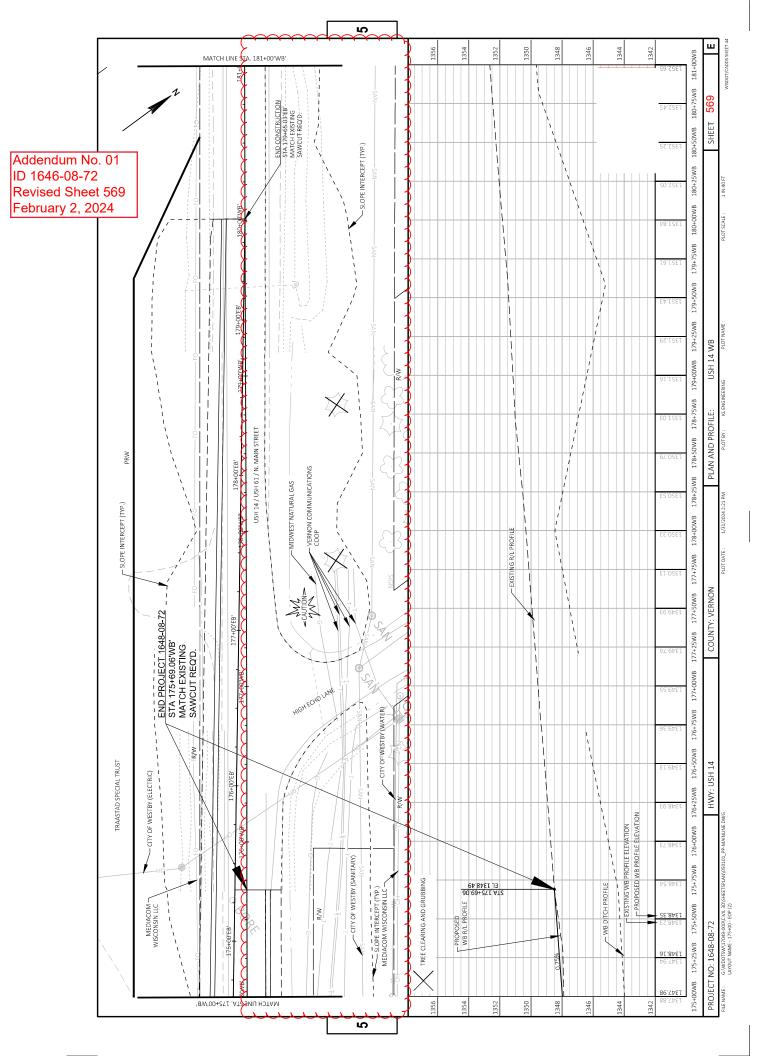
#### **Plan Sheets**


The following  $8\frac{1}{2} \times 11$ -inch sheets are attached and made part of the plans for this proposal: Revised: 568 – 569, and 574 – 575. Added: 510A and 569A.

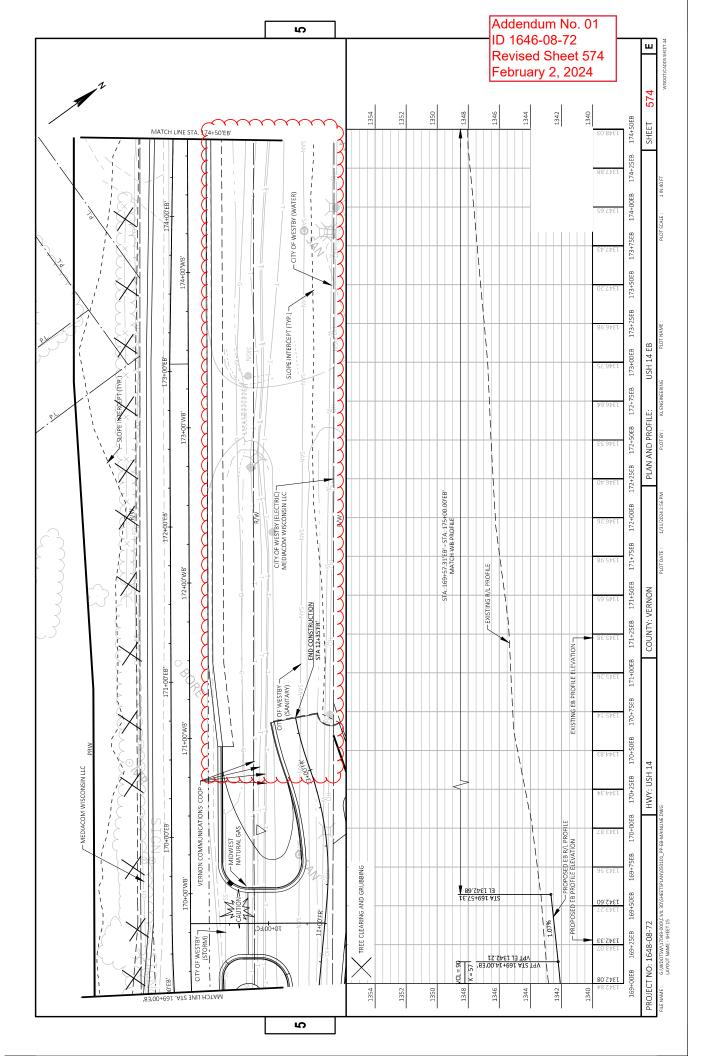
END OF ADDENDUM

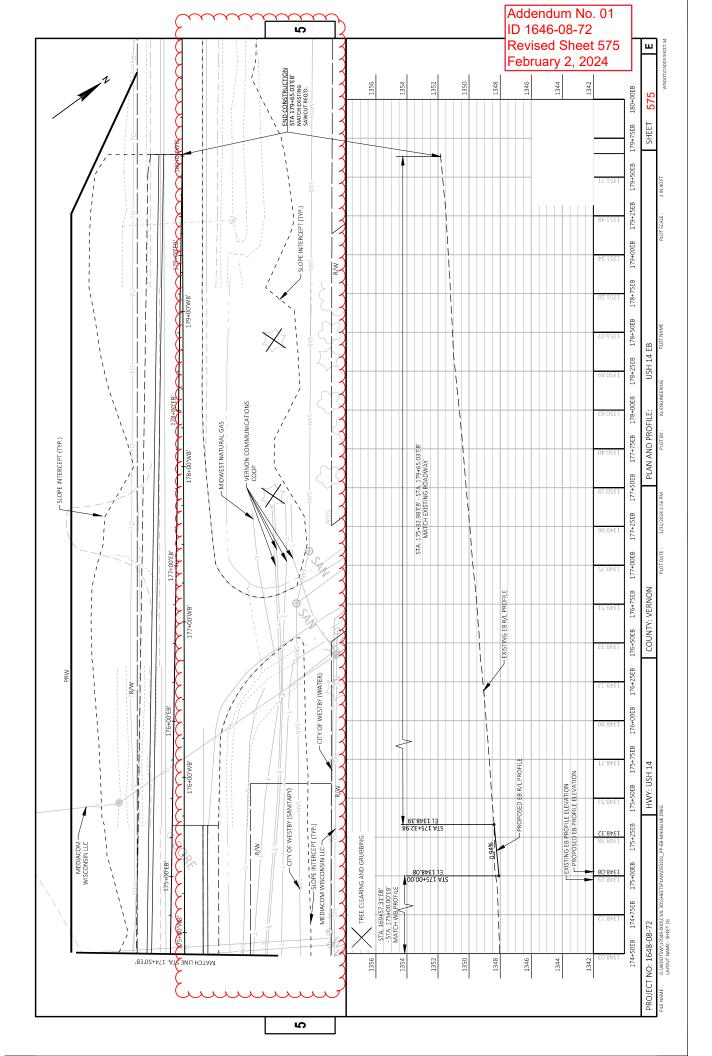
~ ~ ~ ~ ~ ~ ~ ~ ~ ~ ~ ~ ~ ~ ~ ~ ~ ~ ~ ~	(* * * * * * * * * * * * * * * * * * *		YYYYY	$\gamma\gamma$	YYY	٢Y	$\boldsymbol{\gamma}$	x YYYY			r Y
									Addendum No ID 1646-08-72 Added Sheet 5 February 2, 20	510A	anuary 31, 2024
			SPV 0060.016 VERFY AND REPLACE EXISTNG LAND PARCEL ANTS AND RIGHT OF WAY MONUMENTS (EACH)		1 5 5 6 3 1 2 5 4 6	23 7	123	123		MISCELLANEOUS OUANTITIES	REV. DATE:
		LAND PARCEL AND RIGHT OF WAY MONUMENTS	SPV.0060.015 RESEARCH AND LOCATE EXISTING LAND PARCEL AND RGHT OF WAY MONUMENTS / STATION-STATION (EACH)		90+28/WB-108+12/WB' 3 E RD 108+12/WB-108+12/WB' 10 MERAVE 119+35/WB-148+64/WB' 57 GTONST 148+64/WB' 156+21/WB' 12 150-821 148+64/WB' 163+080/WB' 11	53+08'WB' - 169+80'WB' 59+80'WB' - 180+01'WB'	ATEGORY 0010 TOTAL	123		COUNTY: VERNON	
		5	PROLECT CATEGORY LOCATION	1646-08-72 0010	BOP - SOUTH ST 9 SOUTH ST - COON PRARE RD 10 COON PRARE RD - BLACK RIVER AVE 11 BLACK RIVER AVE - WASHINGTON ST 14 WASHINGTON ST - STH 270 VI 21	STH 27 - FRONTAGE F FRONTAGE RD - EOF		PROJECT 1646-08-72 TOTAL		HWY: USH 14	ORIGINATOR: KL ENGINEERING, INC.
	6									PROJECT NO: 1646.08.72	













# **Proposal Schedule of Items**

Page 17 of 17

Proposal ID: 202402130	02 Project(s):	1646-08-72
	Federal ID(s):	N/A
<b>SECTION:</b> 0001	Contract Items	
Alt Set ID:	Alt Mb	r ID:

Proposal Line Number	Item ID Description	Approximate Quantity and Units	Unit Price	Bid Amount
0484	SPV.0090	110.000		
	Special 002. Concrete Curb & Gutter 3- Inch Sloped 36-Inch Type R	LF		
0486	SPV.0090	24.000		
	Special 003. Remove and Replace Vinyl Fencing	LF	·	
0488	SPV.0090	300.000		
	Special 004. Temporary Aerial Cable	LF	·	·
0490	SPV.0090	1,253.000		
	Special 100. Pipe Underdrain (6-Inch) with Geotextile Fabric and Aggregate	LF		·
0492	SPV.0165	2,405.000		
	Special 001. Wall Modular Block Mechanically Stabilized Earth R-62-25	SF		·
0494	SPV.0165	477.000		
	Special 002. Wall Modular Block Mechanically Stabilized Earth R-62-26	SF		
0496	SPV.0170	180.000		
	Special 001. Pavement Cleanup Project 1646-08-72	STA		·
0498	SPV.0170	5.000		
	Special 100. Trimming Tree	STA		
0500	SPV.0195	500.000		
	Special 001. Excavation, Hauling, and Disposal of Contaminated Soil	TON		·
0502	SPV.0060	123.000		
	Special 015. Research and Locate Existing Land Parcel and Right of Way Monuments	EACH		·
0504	SPV.0060	123.000		
	Special 016. Verify and Replace Existing Land Parcel and Right of Way Monuments	EACH		·
	Section: 000	01	Total:	. <u></u>

Total Bid: