

# Public Involvement WIS 80

## From Juneau County Line to WIS 173 (north)

**Wood County** 

October 18, 2021 to November 8, 2021

More information is available for review on the project website: https://wisconsindot.gov/Pages/projects/by-region/nc/wis80/default.aspx Deaf, hard-of-hearing, deaf-blind, and speech-disabled persons should contact the Wisconsin Relay Service by dialing 711.

### Purpose of Public Involvement

- Our objective is to obtain your input on the following:
  - Identified needs
  - Proposed improvements
  - Traffic control
  - Real estate needs





### **Project Location**

















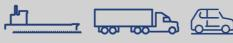


### **Project Needs**

- The following project needs have been identified:
  - Roadway surface on WIS 80 is deteriorating
  - Safety concerns due to sharp curve in Babcock
  - Multiple locations of beam guard require upgrades
  - Several culvert pipe crossings are in need of maintenance
  - Undersized storm sewer system in Babcock

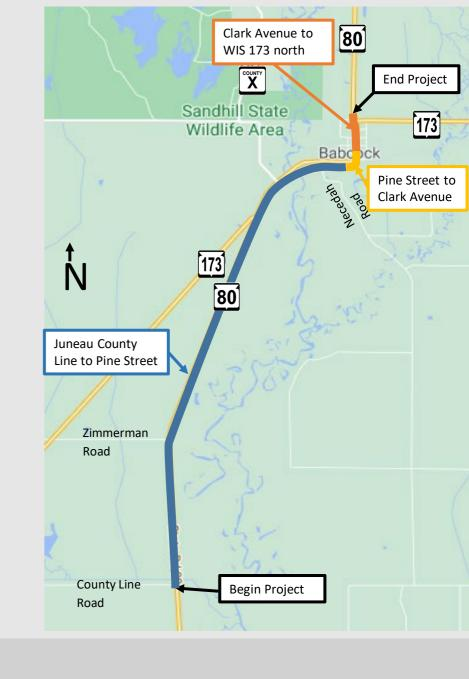








- Proposed improvements to 4.8 miles of WIS 80
- The project consists of three segments:
  - Juneau County line to Pine Street
  - Pine Street to Clark Avenue
  - Clark Avenue to WIS 173 north









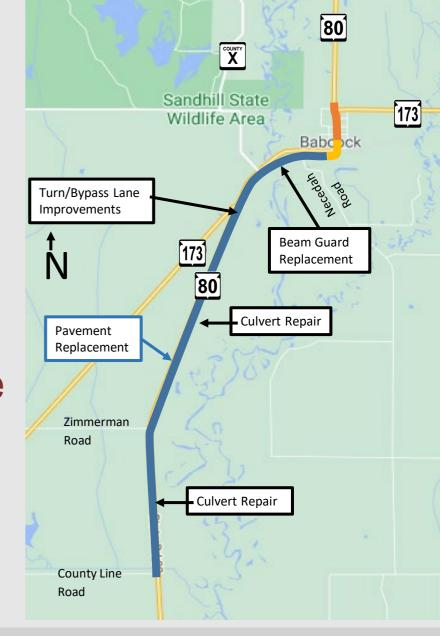








- Juneau County Line to Pine Street
  - Replace asphalt with new asphalt over existing base course
  - Replace beam guard over Yellow River Bridge
  - Rehabilitate several culvert pipes
  - Lengthen and widen turn and bypass lanes at WIS 173 south
  - Install new centerline rumble strips



















- Pine Street to Clark Avenue
  - Reconstruct WIS 80 with urban section, realign curve.
  - Construct new storm sewer and outfall under north ditch to Yellow River
  - Replace angle parking with parallel parking
  - Add a new crosswalk and ADA compliant curb ramps at Clark Avenue







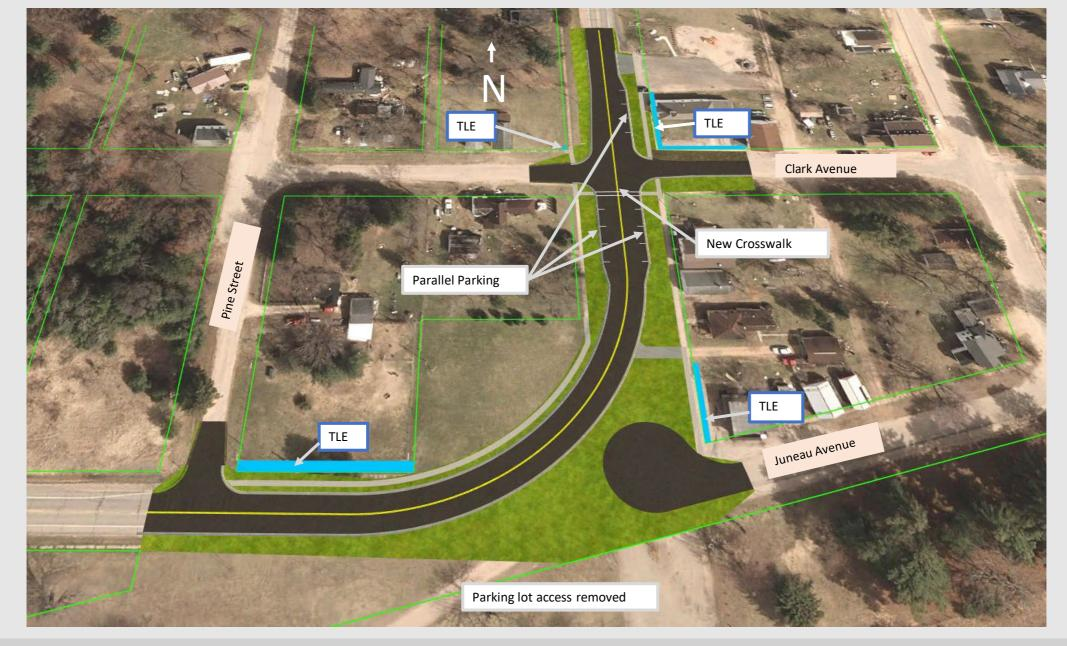




















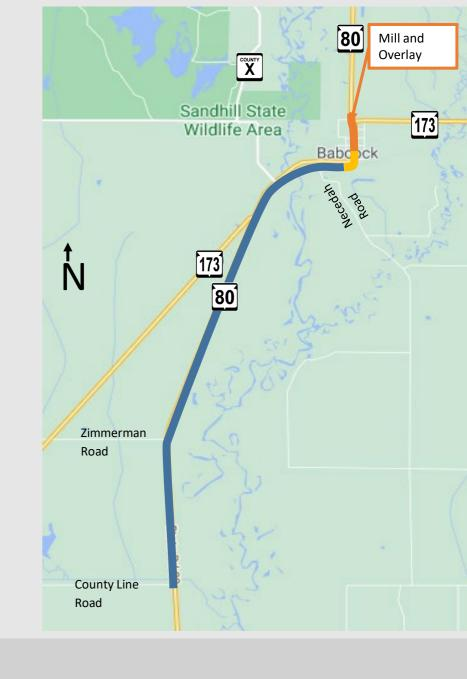








- Clark Avenue to WIS 173 north
  - Mill 2 inches of asphaltic pavement and overlay with 2 inches of asphalt

















#### **Proposed Traffic Impacts**

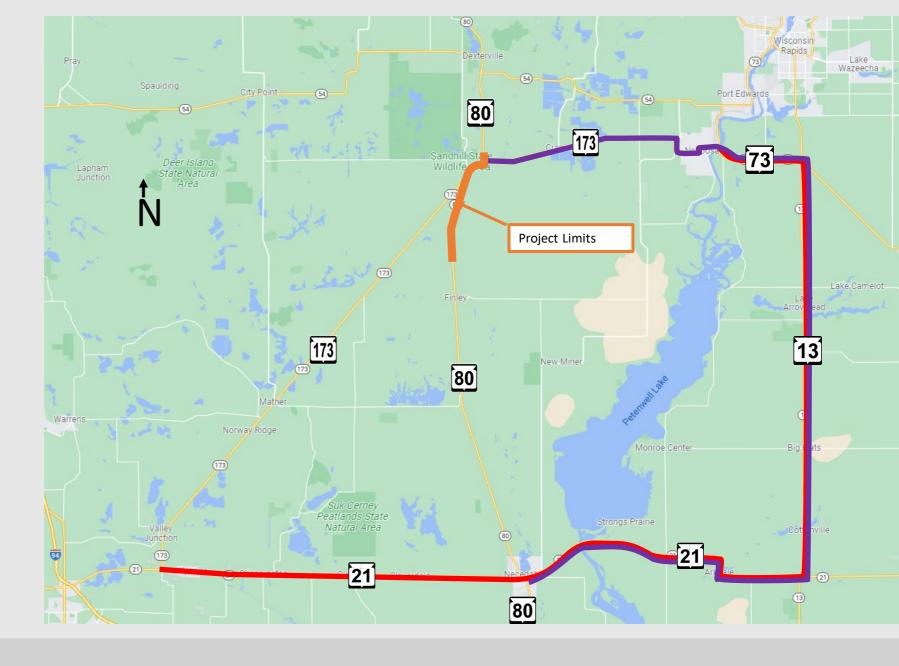
- WIS 80 and WIS 173 will be closed to thru traffic and detoured
  - WIS 80 detour: WIS 21, WIS 13, WIS 73 and WIS 173 north
  - WIS 173 detour: WIS 21, WIS 13, and WIS 73
- Project will be staged to allow access to Babcock either from the east or west during construction
- Project schedule will take cranberry harvest into consideration





#### **Detour Map**

- WIS 173 Detour
- WIS 80 Detour



















#### Real Estate

- Minor temporary easements are needed for sidewalk construction and curb ramp upgrades between Pine Street and Marathon Avenue
- Preliminary impacts are shown on the curve relocation exhibit available on the project website
- WisDOT expects to begin real estate acquisition in spring 2022
  - Individual property owner meetings will be held
  - Landowner rights brochure is available on the project website











### **Project Update/Next Steps**

- Preliminary design and plans: Fall 2021
- Right of way acquisition: Spring 2022 to Summer 2023
- Final Plans: Fall 2023
- Construction is currently scheduled to begin in 2026 but could occur as early as 2024





#### **Public Input & Comments**

- Provide input by November 8, 2021
  - Complete and mail comment form found in handout
  - Via online survey on project website
- https://wisconsindot.gov/Pages/projects/by-region/nc/wis80/default.aspx
  - Via email or phone
    - Jeff Stewart, Project Manager
    - Wisconsin Department of Transportation
    - 1681 Second Avenue South
    - Wisconsin Rapids, WI 54495
    - (715) 459-4525
    - Jeffrey.Stewart@dot.wi.gov

Deaf, hard-of-hearing, deafblind, and speech-disabled persons should contact the Wisconsin Relay Service by dialing 711.











