

Public Involvement US 10

Hunt Lane to Nelson Road

Trempealeau County

Feb. 9 to 23, 2023

More information is available for review on the project website: https://wisconsindot.gov/Pages/projects/by-region/nw/us10tc/default.aspx Deaf, hard-of-hearing, deaf-blind and speech-disabled persons should contact the Wisconsin Relay Service by dialing 711.

Purpose of Public Involvement

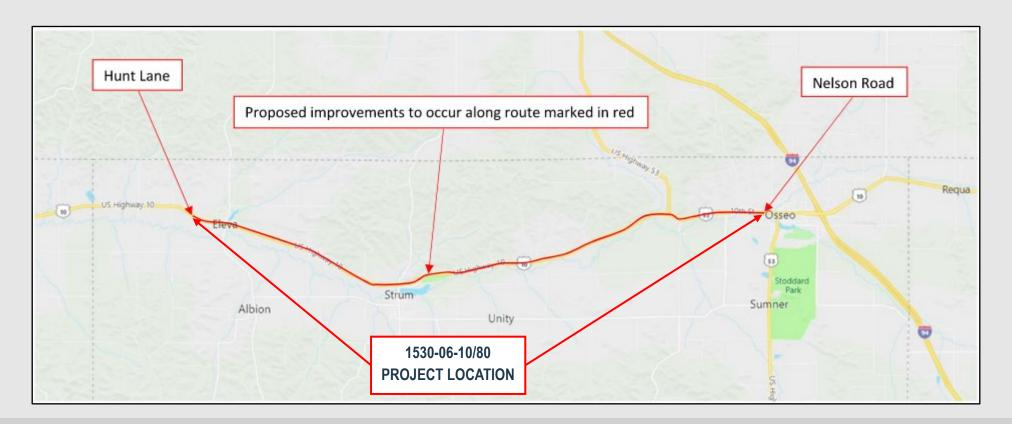
- Our objective is to obtain your input on the following:
 - Identified needs
 - Proposed improvements
 - Traffic control
 - Real estate needs





Project Location

- US 10
 - Hunt Lane west of Eleva to Nelson Road on west end of Osseo

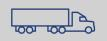
















Project Needs

- The following project needs have been identified:
 - The US 10 pavement is deteriorating.
 - Pedestrian curb ramps do not meet current Americans With Disabilities Act (ADA) standards.
 - Culvert ends are separated and leading to poor drainage.
 - Run-off-the-road crashes are occurring along the corridor.






- We are proposing to improve 13.3 miles of US 10 as follows:
 - Resurfacing the highway.
 - Widening paved shoulders.
 - Adding centerline and shoulder rumble strips.
 - Adjusting and/or replacing guardrail sections.
 - Upgrading curb ramps to meet ADA standards.
 - Improving culverts and adjacent ditches.
 - Repairing or replacing culverts.





 Existing asphalt pavement is showing signs of deterioration in the forms of longitudinal and traverse cracking.
















 Existing sidewalk curb ramps don't meet ADA standards.





















 Culvert ends are separated and leading to poor drainage.





















Proposed Traffic Impacts

- Proposed traffic impacts:
 - Staged single-lane closures using flaggers.
 - Shoulder closures.
 - Pedestrian staging during curb ramp work.
 - Temporary driveway closures.
 - No driveway access modifications are planned as part of this project.
 - Property owners will be notified before driveways are closed.
 - Local, business and emergency access will be maintained.





Real Estate

- No permanent real estate acquisition needs are expected; however, temporary use of properties through temporary limited easements (TLE) will be needed.
 - These areas are needed for proposed curb ramp improvements and associated grading and minor regrading at culvert ends to remove culverts from adjacent properties.
- Preliminary right-of-way impacts are shown on the exhibits available on the project website.



Project Schedule

- Public involvement February 2023
- Final environmental document March 2023
- Final right-of-way plat June 2023
- Right-of-way acquisition August 2023
- Final plans August 2024
- Construction Summer 2025





Public Input

- Provide input by Feb. 23, 2023
 - Complete and mail comment form found in handout.
 - More information, including the handout and comment form, can be found at https://wisconsindot.gov/Pages/projects /by-region/nw/us10tc/ default.aspx
 - Call or email WisDOT Project Manager Kyle McLean
 - Phone: (715) 225-9442
 - Email: Kyle.McLean@dot.wi.gov



