
#### US 12 Freeway Conversion Local Officials Meeting

WisDOT Project ID: 5300-05-00 (WIS 19 West – Parmenter Street)

April 29, 2015



## **Project Team**

- Wisconsin Department of Transportation
  - Tom Koprowski Project Manager
  - Dale Oestreich– Planning Supervisor
  - Mark Westerveld Study Engineer
- MSA Professional Services, Inc.
  - Mike Statz Project Manager
  - Kevin Ruhland Traffic Engineer
  - Loren Kugler Highway Engineer



#### **Purpose and Need**

- Purpose:
  - To identify and preserve the right of way for future designation and conversion of this section of US 12 from expressway to freeway
- Need:
  - Long-term highway corridor preservation through official mapping
  - Manage growing traffic volumes
  - Improve safety
  - Important regional connection in statewide plan
  - Coordinated land use planning



### **Past Meetings**

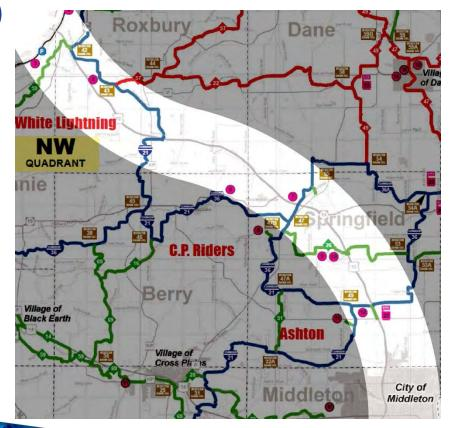
- City of Middleton Planning Dept. (Nov. 2007)
- Dane County Planning Division (Jan. 2008)
- Town of Springfield Meeting (Jan. 2008)
- Middleton Emergency Response & School Meeting (Feb. 2008)
- Snowmobile Club Meeting (June 2008)
- Local Officials Meeting (Sept. 2008)
- Public Involvement Meeting (Oct. 2008)
- Phase 2 Kick-Off Meeting (Dec. 2009)
- Emergency Responders (Jan/Feb 2013)
- Town of Springfield Meeting (Oct. 2013 & Feb. 2015)
- Dane County Highway Department Meeting (Feb. 2015)



### Progress

- Value Engineering Study (Oct. 2010)
- Agency Bus Tour (Oct. 2012)
- Trans75 Updates
- Snowmobile Trail Coordination





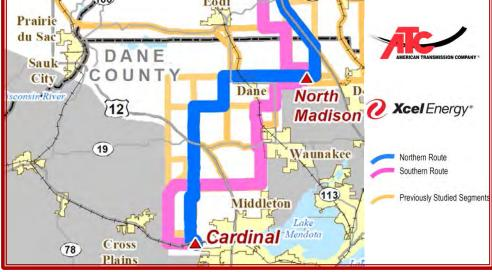
**Snowmobile Trail Crossings** 



## Progress, Cont'd.

- Emergency Responders
- Utility Coordination
- Archaeological/ Historical Surveys
- Over Size / Over Weight Trucks
- Environmental Documentation








# **Other Corresponding Projects**

- North Mendota Parkway (NMP)
  - Dane County Planning Study
- Madison Beltline Study

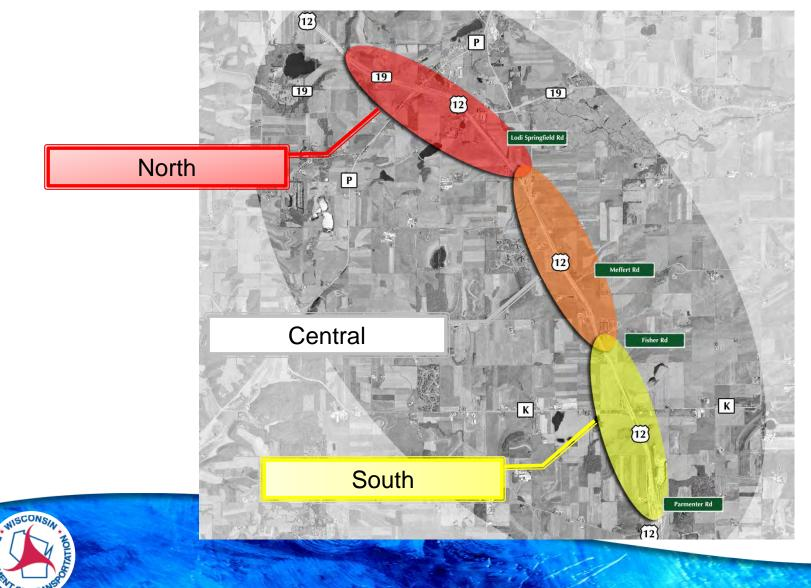


- WisDOT Planning and Environmental Linkages (PEL) Study
- WIS 19 Corridor Study
  - US 12 to WIS 89





#### **Project Area**



#### What's Next?

- Property Owner Meetings
- Public Involvement Meeting
- Finalize Alternatives
- Finalize Environmental Report
- Map Proposed Right-of-Way (2016-2017)
- Wis SS 84.295 Plat Map

