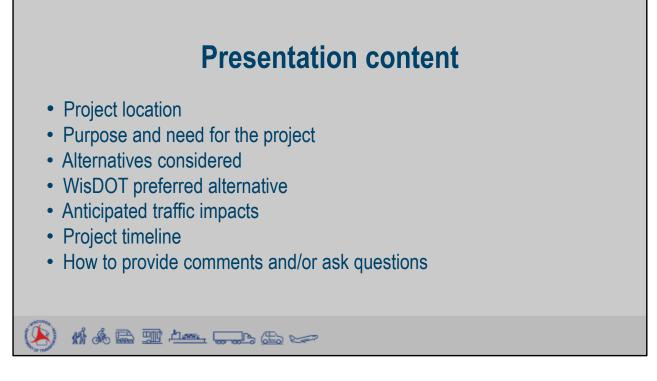
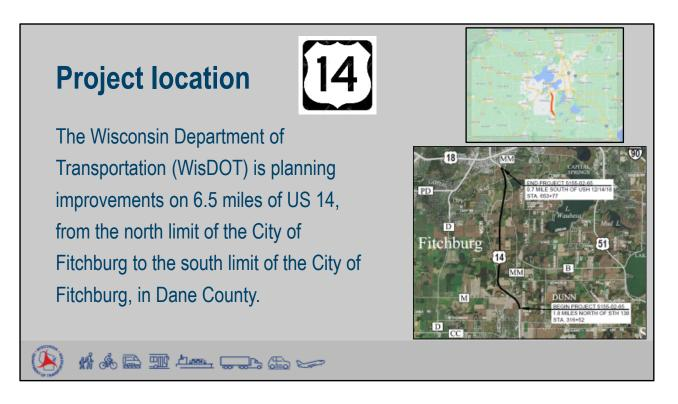


Hello and welcome to the virtual public involvement presentation for proposed improvements to US 14 south of the City of Madison.



This presentation will cover topics summarized in the eight bullet points noted above.



The project will complete improvements to 6.5 miles of US 14 within the limits of the City of Fitchburg.



The project will address deficiencies before they become severe and require substantially more effort and dollars to repair.



The pavement is the main roadway feature that will be addressed by the project. It was last resurfaced in 2011 and as of 2022 the pavement is considered in fair condition.



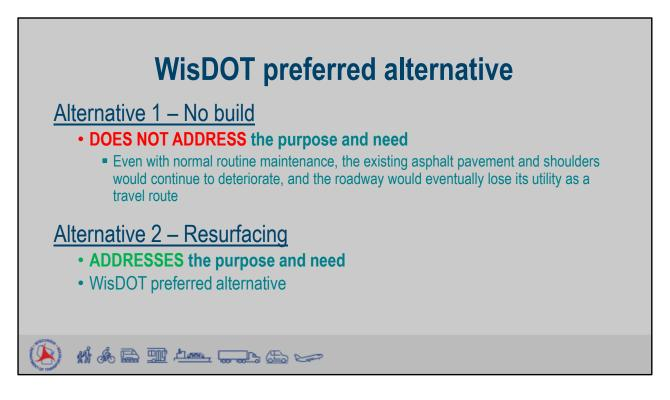
The bridges and box culverts were originally constructed in 1969. Some along this section of US 14 require routine maintenance to maintain their function.



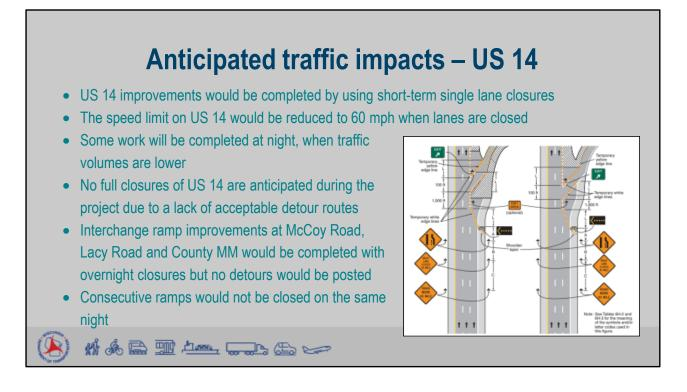
There are other ancillary features of the roadway that require repairs to prevent small issues from becoming more significant. These include drainage pipes, guardrail and curb ramps.

Alternatives considered
<u>Alternative 1 – No build</u> • Do nothing beyond routine maintenance
<ul> <li><u>Alternative 2 – Resurfacing</u></li> <li>Mill and resurface the asphalt pavement and shoulders</li> <li>Complete maintenance work on five structures</li> <li>Complete drainage, safety and curb ramp improvements</li> <li>No new right of way will be acquired</li> </ul>

As part of the environmental process, two alternatives were considered for this project. The first, the 'No Build' would only complete routine minor maintenance on the roadway. Doing so would result in the roadway continuing to deteriorate. The other alternative. 'Resurfacing', would complete additional work above and beyond routine maintenance to keep the roadway functional.



The 'No Build' alternative does not address the purpose and need of the project, which is why the 'Resurfacing' alternative was selected as the preferred option.



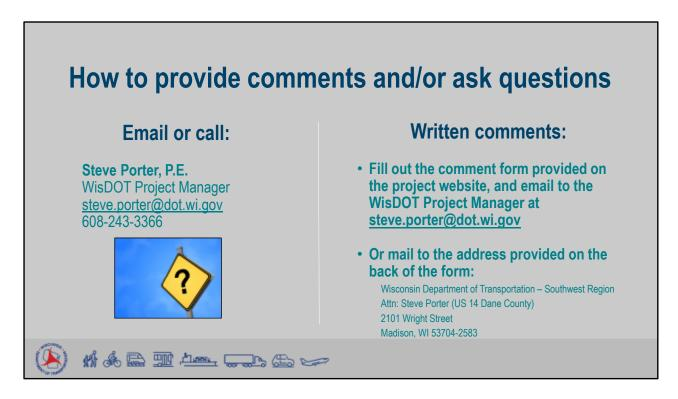
US 14 will remain open during construction work. Short-term single lane closures would be used. For the safety of the public and construction workers, the speed limit of US 14 would be reduced to 60 mph when lanes are closed. Ramps would be addressed by overnight closures, when traffic volumes are substantially lower.



Work will also occur on various side roads that pass over or under US 14. Traffic control on the side roads would vary from full closures to flagging operations.



Construction is currently scheduled for 2028, but advanceable to 2025 if funding is available. Preliminary plans and environmental documentation will be completed in 2022. Final plans would be completed in 2023 and 2024.



We encourage feedback from the public on the proposed improvements. You can provide comments via the comment form on the website or by contacting project the Wisconsin DOT project manager shown above. Additional information about the project can be found on the project website.