

US 51 – Segment 2A Stoughton – Madison Spring Road to Fifth Street



Public Involvement Meeting

May 4th, 2022

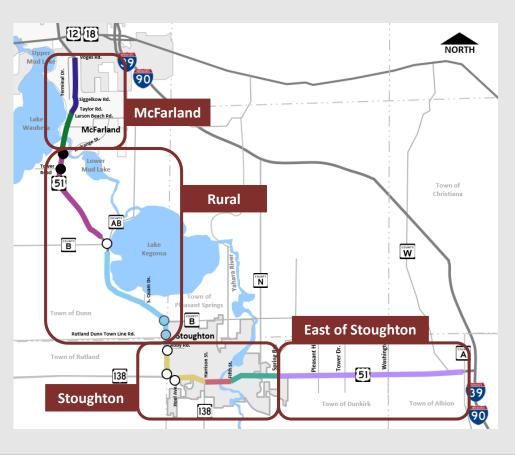
Presentation outline

- US 51 corridor overview
- Segment 2A project overview
- Proposed improvements
- Timeline for project delivery
- Current anticipated construction impacts
- Next steps





US 51 corridor overview



- 18.1 miles
- Split into 10 construction projects
- Four areas
 - E. of Stoughton I-39/90 to Spring Road
 - Stoughton Spring Road to Roby Road
 - Rural Roby Road to Exchange Street
 - McFarland Exchange Street to Terminal Drive/Voges Road

















US 51 corridor overview Stoughton area recap

Construction years



Note: Programmed years shown, earliest possible dates in parenthesis; all dates are subject to change depending on funding

















Segment 2A project overview Stoughton - Spring Road to Fifth Street



- Project highlights
 - Reconstruct existing 2-lane urban section
 - Improve pedestrian and bicycle accommodations
- Anticipated traffic control
 - Closed to thru traffic (US 51 detour)
- Construction year
 - **2025**

















Segment 2A project overview Existing facility characteristics

- 2-lane urban roadway
- Posted speeds
 - 25 mph west of CTH N
 - 35 mph between CTH N and Race Track Road
 - 45 mph between Race Track Road and Spring Road
 - 55 mph east of Spring Road
- On-street parking
- Sidewalks and crosswalks

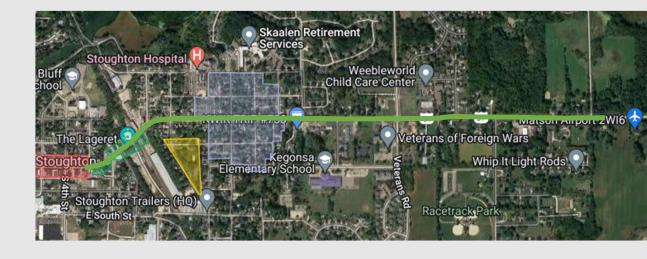






Segment 2A project overview **Existing facility characteristics**

- Environmentally sensitive resources
 - 3 Historic Districts
 - East Side
 - Depot Hill
 - Main Street
 - Archaeological sites
 - Wetland















Segment 2A project overview **Existing facility characteristics**

- Connecting Highway west of Chalet Drive
 - Locally owned street that carries state highway traffic
 - Maintained by local municipality
 - Access control by local municipality
 - WisDOT works closely with local municipality on final decisions














Segment 2A project overview **Project needs**

- Address existing safety conditions
 - Roadway deficiencies
 - Vertical profile curve lengths and grades
 - Horizontal curves near 5th Street, the railroad, and Hillside Ave.
 - Roadway cross slope east of 5th Street
 - Intersection geometrics
 - Hillside Avenue and Spring Road
 - 5th Street retaining wall deteriorating















Segment 2A project overview Project needs



- Accommodate travel demand
 - Current traffic volume within Segment 2A as high as 10,300 vehicles per day
 - Projected traffic volume as high as 11,500 vehicles per day by 2046
 - Approximately 5.4% of traffic volume is trucks





Segment 2A project overview Project needs

- Address existing pavement conditions
 - Typical Pavement Life: 20-30 years
 - Existing pavement within Segment 2A:









Segment 2A project overview Project Needs

- Improve bicycle and pedestrian accommodations
 - No existing bicycle accommodations
 - Inadequate or incomplete sidewalks
 - Unmarked pedestrian crossings

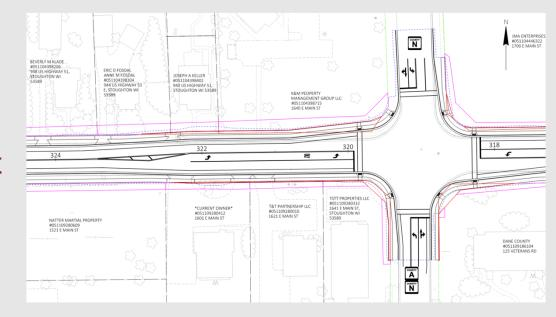
- Long-term planning and corridor preservation
 - Stoughton's population is anticipated to grow approximately 11.6% between 2010 and 2040 per the Wisconsin Department of Administration's Demographic Services Center





Proposed improvements Safety

- Improve roadway profile and cross slope east of 5th Street
- Improve intersection geometrics
 - Turn bay and layout enhancements at County N intersection
 - Adding WB right turn lane at Spring Road







Proposed improvements Safety



Aesthetics to be determined

- Reconstruct 5th Street retaining wall
 - Soldier Pile wall being investigated to minimize vibrations during construction
- Lighting
 - New decorative lighting anticipated between 5th Street and railroad
 - New standard lighting anticipated between railroad and County N


















Proposed improvements Operations



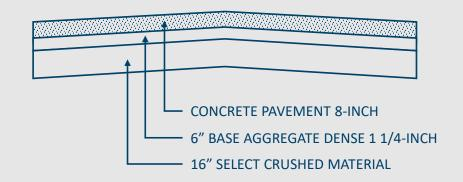
- County N intersection improvements
 - New signal equipment
 - Updated timing
 - Dedicated left turn phasing
- Mainline traffic meets desirable level of service





Proposed improvements Pavement

- Reconstruct the existing pavement with the following:
 - 8" of Concrete
 - 6" of Base Aggregate
 - 16" of Select Crushed Material
- Providing bike lanes and larger terraces







Proposed improvements Bike and pedestrian accommodations

- Consistent bike lane
- New or replaced sidewalk
 - South side of US 51: from 5th Street to Race Track Road
 - North side of US 51: from 5th Street to Ashberry Lane
- Curb ramp reconstruction
- Rectangular Rapid Flashing Beacons (RRFB) to enhance pedestrian awareness
- Short medians proposed for 2-stage pedestrian crossings at select crosswalks







Proposed improvements

Long-term planning and corridor preservation



 Improvements within Stoughton support the long-term travel demand and capacity needs throughout the corridor





Proposed improvements Impacts within Historic Districts

- Avoiding major impacts to environmentally sensitive resources
- Some real estate acquisition required, but no relocations
 - FEE permanent acquisition (purchasing the land)
 - TLE temporary limited easement (renting the land for construction)
 - Current anticipated right of way needs within Segment 2A:

Location	TLE (acres)	FEE (acres)
East Side Historic District	0.364	0.009
Depot Hill Historic District	0.192	0.050
Main Street Historic District	0.031	0.002
Non-Historic District	1.575	0.155
TOTAL	2.162	0.216





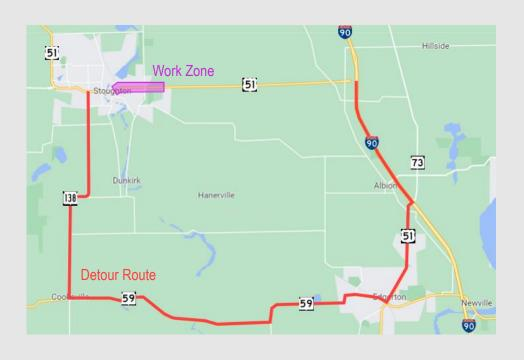
Timeline for Project Delivery

- Real Estate Begins Fall 2022
- PIM #2 2023/2024
- Final Plans August 1, 2024
- Project LET November 12, 2024
- Construction Spring/Summer/Fall 2025





Current Anticipated Construction Impacts Road Closure



- Project will be closed to through traffic/detoured during construction
 - Main project detour will utilize WIS 138, WIS 59, US 51 through Edgerton, and I-39/90
 - Contractor to maintain access to local residents and businesses during construction
- City is planning a local detour
 - 4th Street, South Street, Dunkirk Avenue, and Veterans Road





Current Anticipated Construction Impacts Work Zones



- Closures/work zones will be broken into 3 stages to limit long-term disruptions
 - Stage 1 western limits of County N intersection to eastern project limits
 - Stage 2 western limits of Academy Street intersection to western limits of County N intersection
 - Stage 3 western project limits to western limits of Academy Street intersection



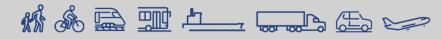


Business coordinationWe're In This Together!

- Visit wisconsindot.gov/together
 - Tips, tools and resources
 - New (2021) business coordination guide
- Project team is here to help
 - What information would help you....
 - Inform customers about the project?
 - Coordinate with suppliers?
 - Communicate with employees?







Next steps

- Submit public comments by June 3rd, 2022
- Public meetings and outreach will continue for each project
- Contact us with any questions or concerns:

David Schmidt, P.E.

WisDOT Project Manager

(608) 246-3867

David2.Schmidt@dot.wi.gov

Brad Groh, P.E.

Consultant Project Manager

(608) 216-8546

bradg@jt-engineering.com





Next steps

Stay involved and connected!





Project website



Project email sign up



















US 51 – Segment 2A Stoughton – Madison Spring Road to Fifth Street Thank you for your interest and comments!

Public Involvement Meeting

May 4th, 2021