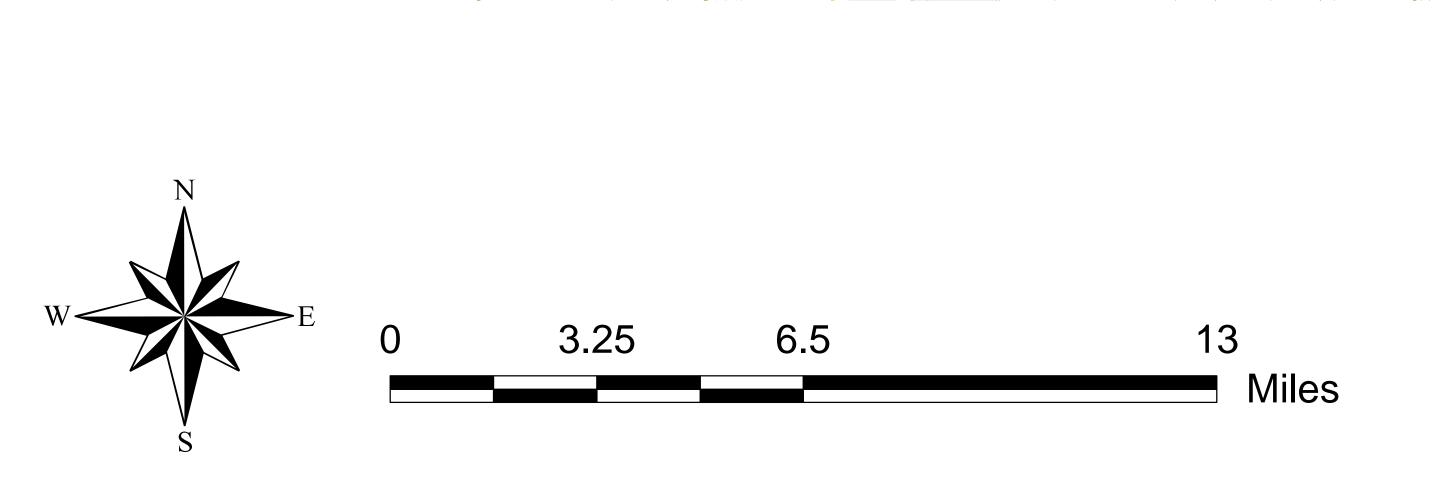


ADAMS



 Legend
 Other

 Existing
 Planned\*
 Other

 Principal Arterial
 Railroads

 Minor Arterial
 Lakes, Rivers, Streams

 Major Collector
 City/Village Boundary

 Minor Collector
 Urban(ized) Area

 Minor Collector classified using small community criteria and Local
 In urban(ized) areas, only urban connecting links of rural classified routes and urban non-connecting link principal arterials are shown.

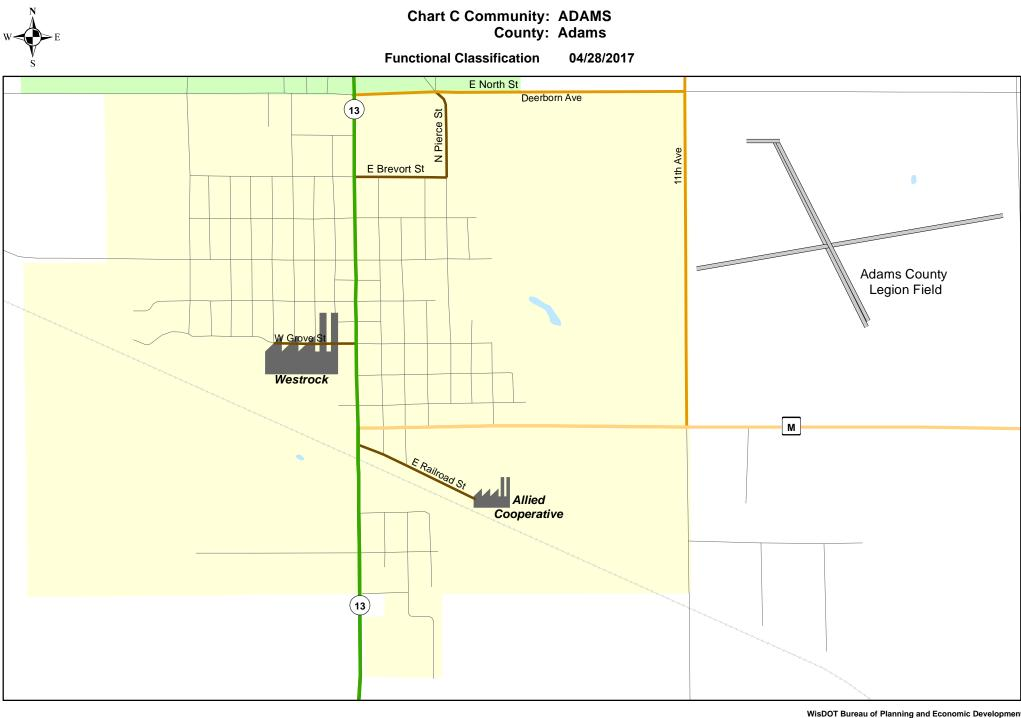
The information on these maps and produced from these maps was created for the official use of the Wisconsin Department of Transportation (WisDOT). Any other use, while not prohibited, is the sole responsibility of the user. WisDOT expressly disclaims all liability regarding fitness of use of the information for other than official WisDOT business. WisDOT Bureau of Planning and Economic Development FHWA Approval Date: 04/28/2017 PDF Created: 03/22/2017 ADAMS

# ADAMS

## Chart "C" Communities

### <u>Page</u>

- 3 Adams
- 4 Friendship



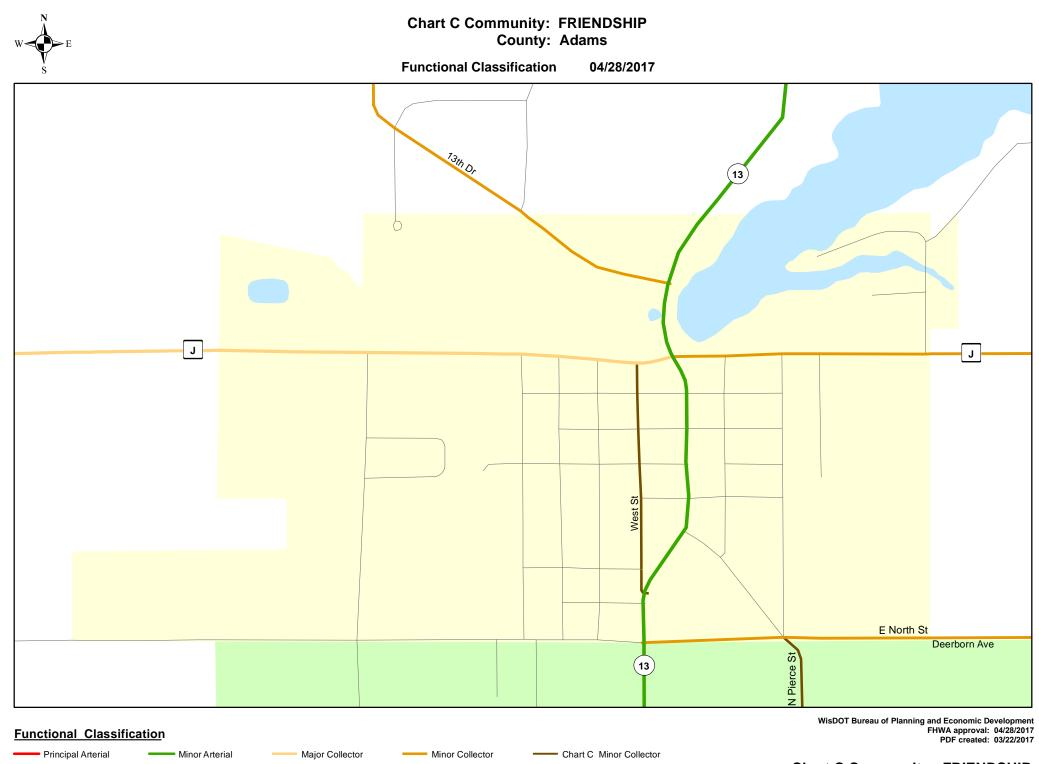
#### **Functional Classification**

#### Principal Arterial Minor Arterial Major Collector Minor Collector - Chart C Minor Collector

WisDOT Bureau of Planning and Economic Development FHWA approval: 04/28/2017 PDF created: 03/22/2017

Chart C Community: ADAMS **County: Adams** 

- - planned Principal Arterial - - planned Minor Arterial - - planned Major Collector - - planned Minor Collector



- - planned Principal Arterial - - planned Minor Arterial - planned Major Collector - - planned Minor Collector

Chart C Community: FRIENDSHIP County: Adams