

The information on these maps and produced from these maps was created for the official use of the Wisconsin Department of Transportation (WisDOT). Any other use, while not prohibited, is the sole responsibility of the user. WisDOT expressly disclaims all liability regarding fitness of use of the information for other than official WisDOT business.

WisDOT Bureau of Planning and Economic Development FHWA Approval Date: 11/30/2015 PDF Created: 07/02/2015 GREEN LAKE

AKE

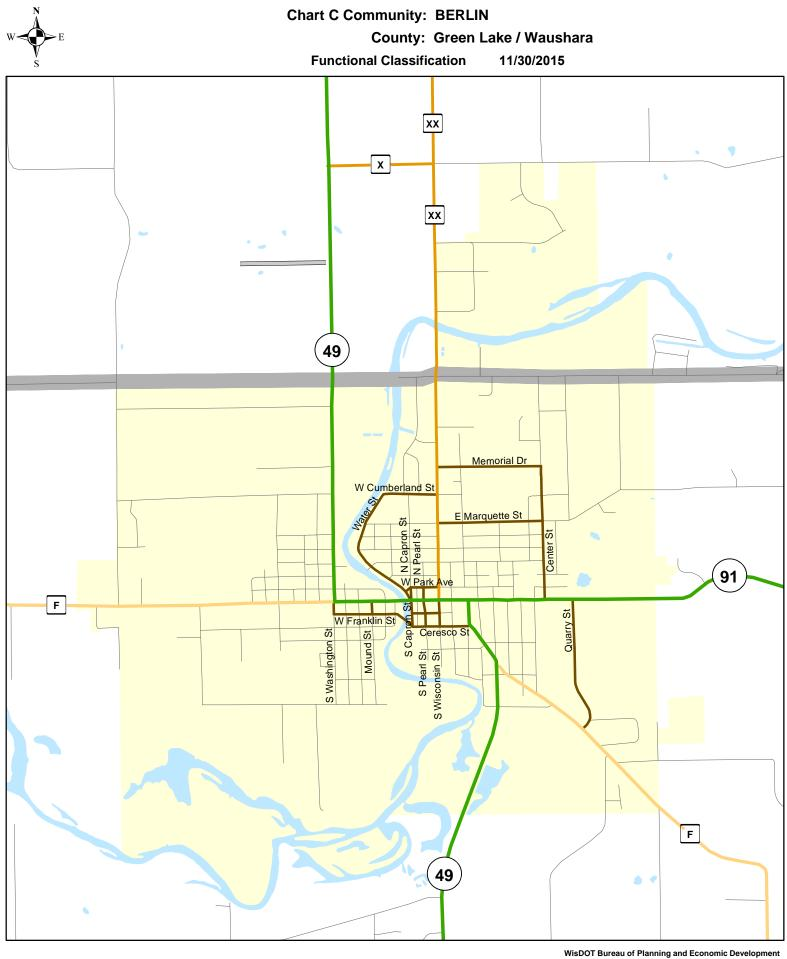
GREEN

GREEN LAKE CO

Chart "C" Communities

<u>Page</u>

- 3 Berlin
- 4 Green Lake
- 5 Princeton



Functional Classification

Principal Arterial Minor Arterial

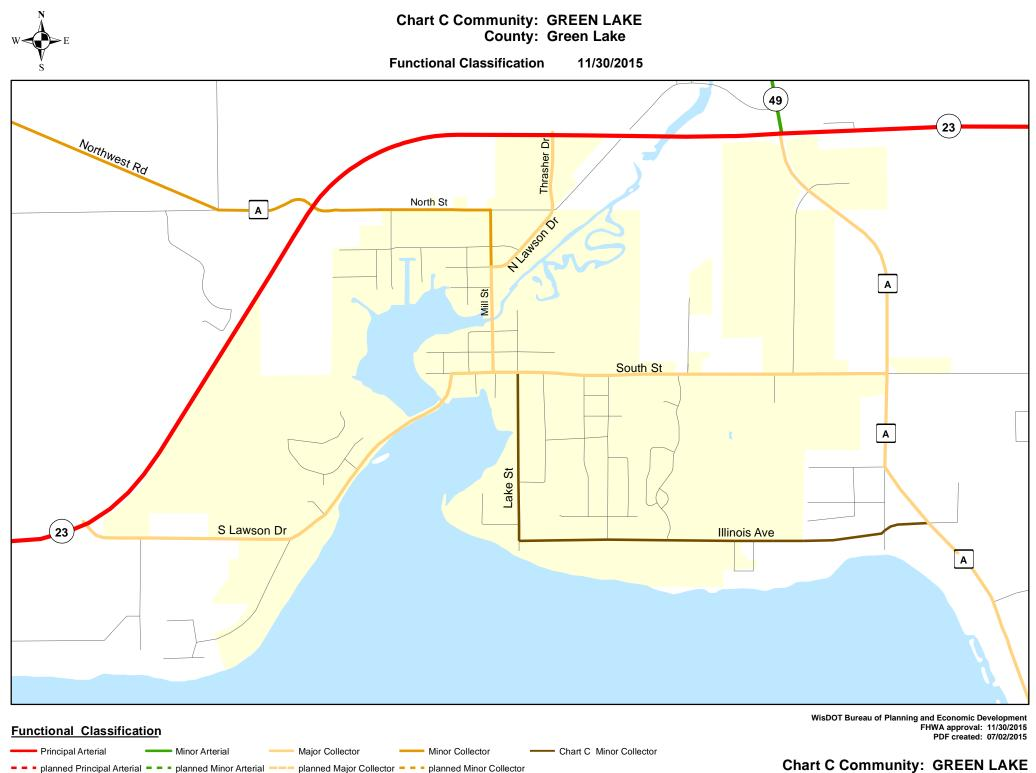
Major Collector planned Principal Arterial WisDOT Bureau of Planning and Economic Development FHWA approval: 11/30/2015 PDF created: 07/02/2015

Chart C Community: BERLIN

Chart C Minor Collector

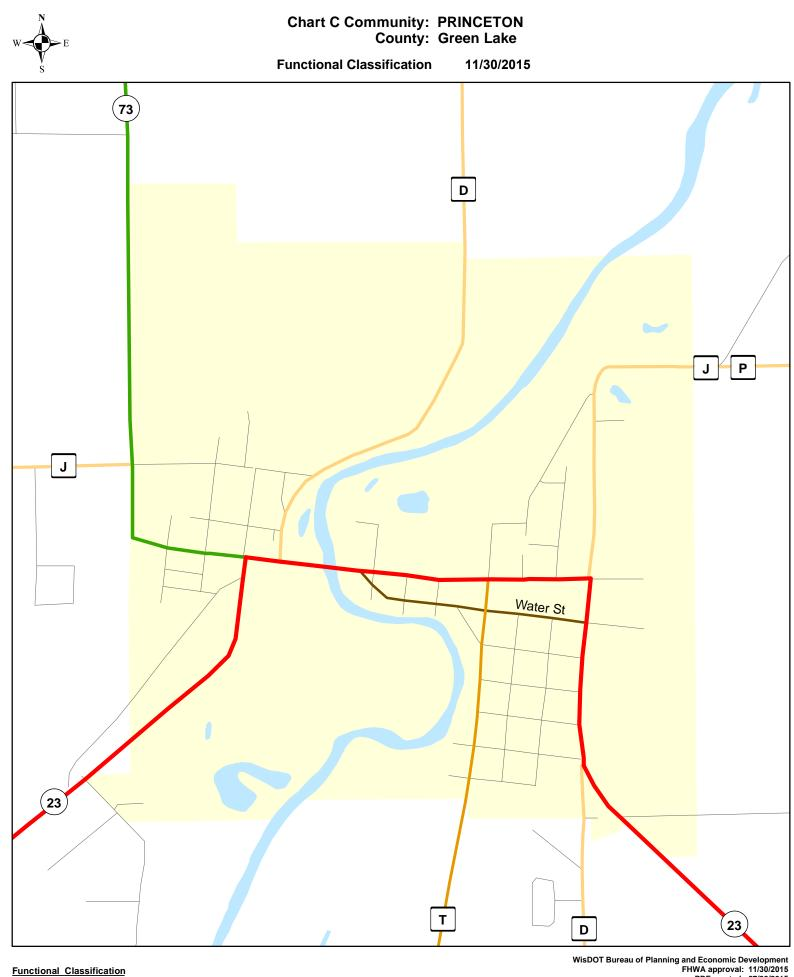
Minor Collector

County: Green Lake/Waushara



County: Green Lake

Image: second straight in the second straight is a second straight in the second straight in the second straight is a second straight in the second straight is a second straight in the second straight in the second straight is a second straight in the second straight planned Major Collector = = = planned Minor Collector



Major Collector - Chart C Minor Collector Principal Arterial Minor Collector Minor Arterial

planned Principal Arterial

WisDOT Bureau of Planning and Economic Development FHWA approval: 11/30/2015 PDF created: 07/02/2015

Chart C Community: PRINCETON County: Green Lake