

The information on these maps and produced from these maps was created for the official use of the Wisconsin Department of Transportation (WisDOT). Any other use, while not prohibited, is the sole responsibility of the user. WisDOT expressly disclaims all liability regarding fitness of use of the information for other than official WisDOT business.

WisDOT Bureau of Planning and Economic Development FHWA Approval Date: 02/08/2016 PDF Created: 01/28/2016 JEFFERSON

Lakes, Rivers, Streams

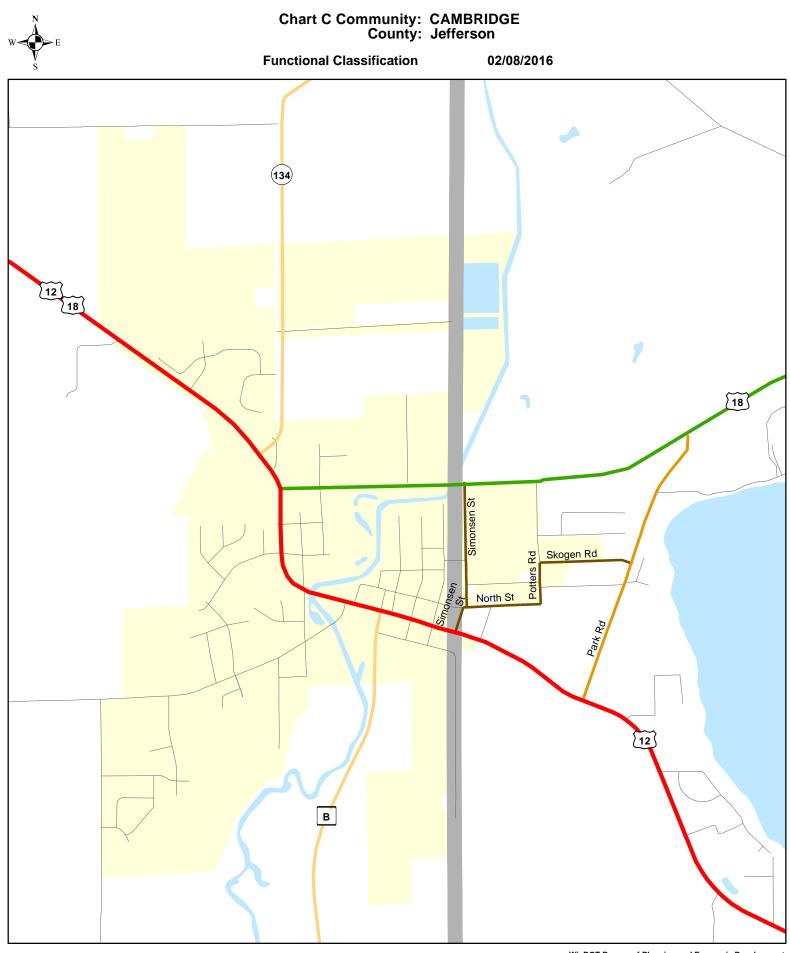
City/Village Boundary

Urban(ized) Area

Other

In urban(ized) areas,

Railroads



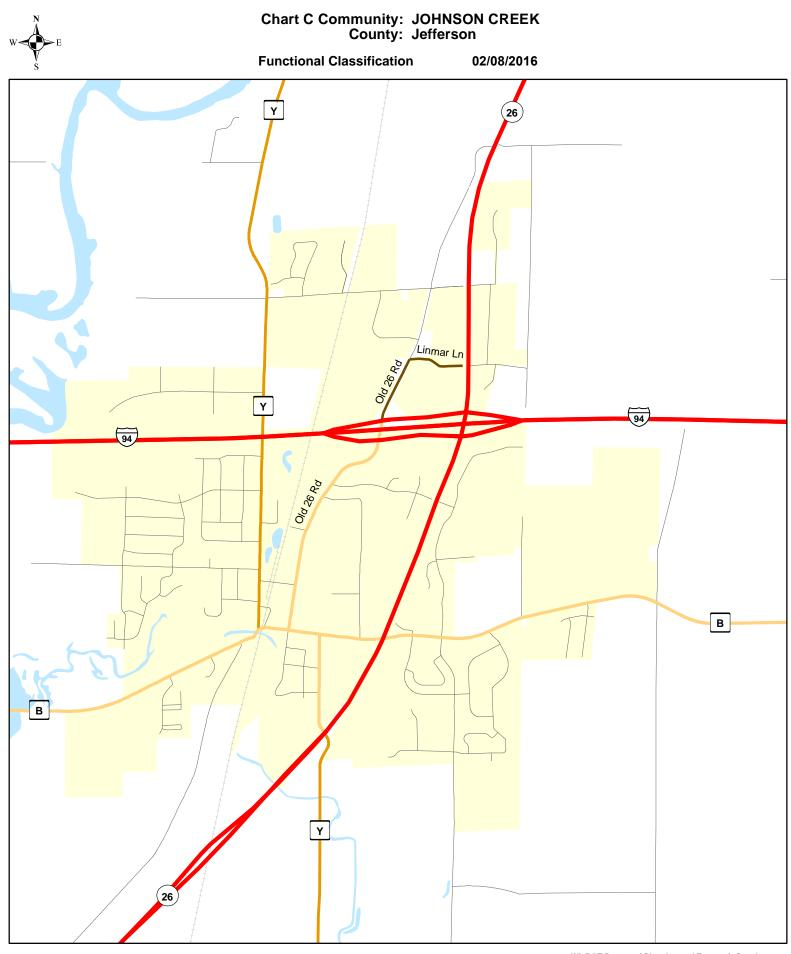
## Functional Classification

Principal Arterial — Minor Arterial — Major Collector — Minor Collector — Chart C Minor Collector

planned Principal Arterial

WisDOT Bureau of Planning and Economic Development FHWA approval: 02/08/2016 PDF created: 01/28/2016

Chart C Community: CAMBRIDGE County: Jefferson



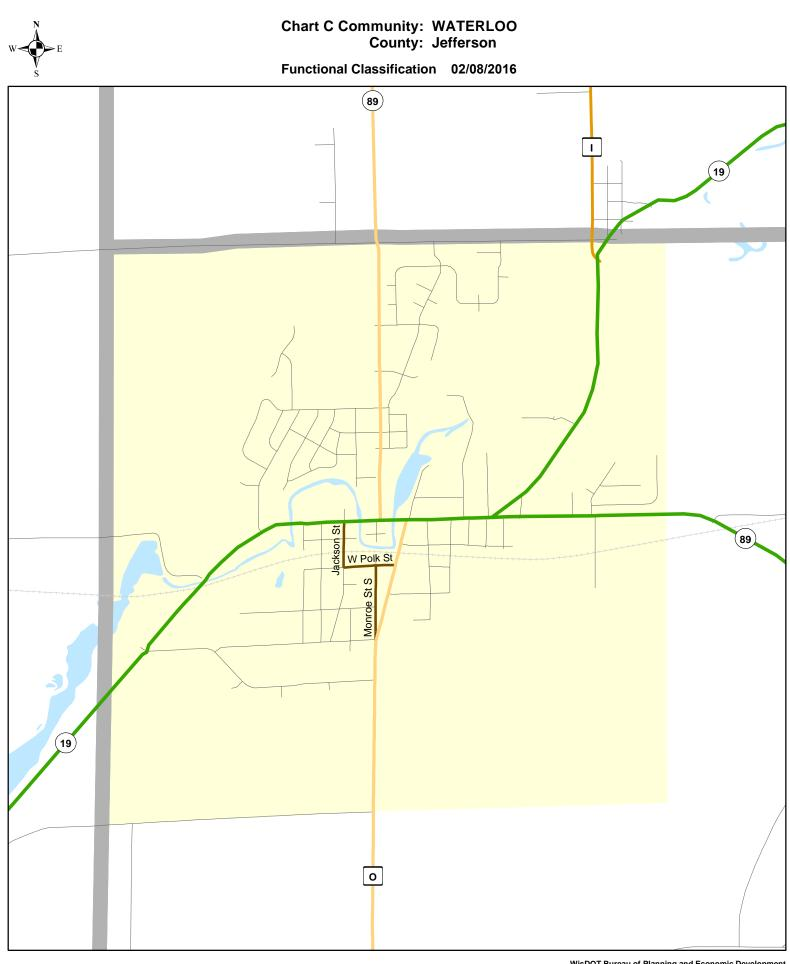
## Functional Classification

Principal Arterial Minor Arterial Major Collector Minor Collector Collector Collector

= planned Principal Arterial = planned Minor Arterial - planned Major Collector = planned Minor Collector

WisDOT Bureau of Planning and Economic Development FHWA approval: 02/08/2016 PDF created: 01/28/2016

# Chart C Community: JOHNSON CREEK County: Jefferson



## Functional Classification

Principal Arterial Minor Arterial Major Collector Minor Collector Collector Collector

planned Principal Arterial

WisDOT Bureau of Planning and Economic Development FHWA approval: 02/08/2016 PDF created: 01/28/2016

## Chart C Community: WATERLOO County: Jefferson