

The information on these maps and produced from these maps was created for the official use of the Wisconsin Department of Transportation (WisDOT). Any other use, while not prohibited, is the sole responsibility of the user. WisDOT expressly disclaims all liability regarding fitness of use of the information for other than official WisDOT business.



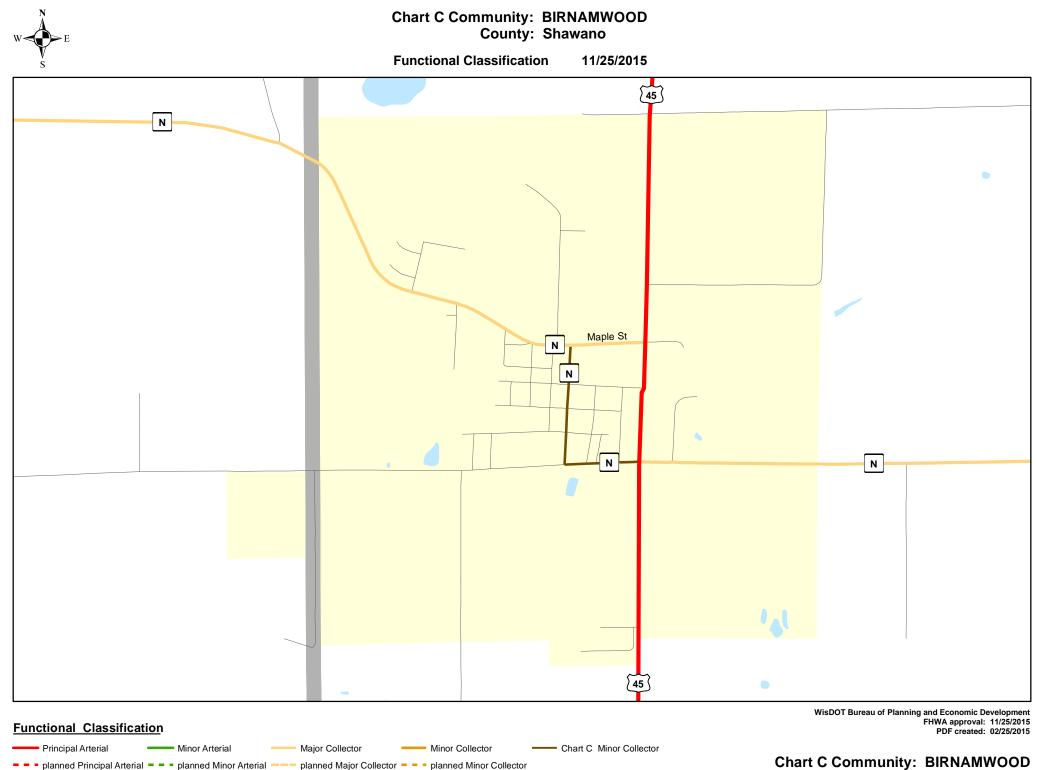
WisDOT Bureau of Planning and Economic Development FHWA Approval Date: 02/13/2017 PDF Created: 06/20/2016 SHAWANO

# SHAWANO CO

# **Chart "C" Communities**

## <u>Page</u>

- 3 Birnamwood
- 4 Bonduel
- 5 Gresham
- 6 Pulaski



County: Shawano

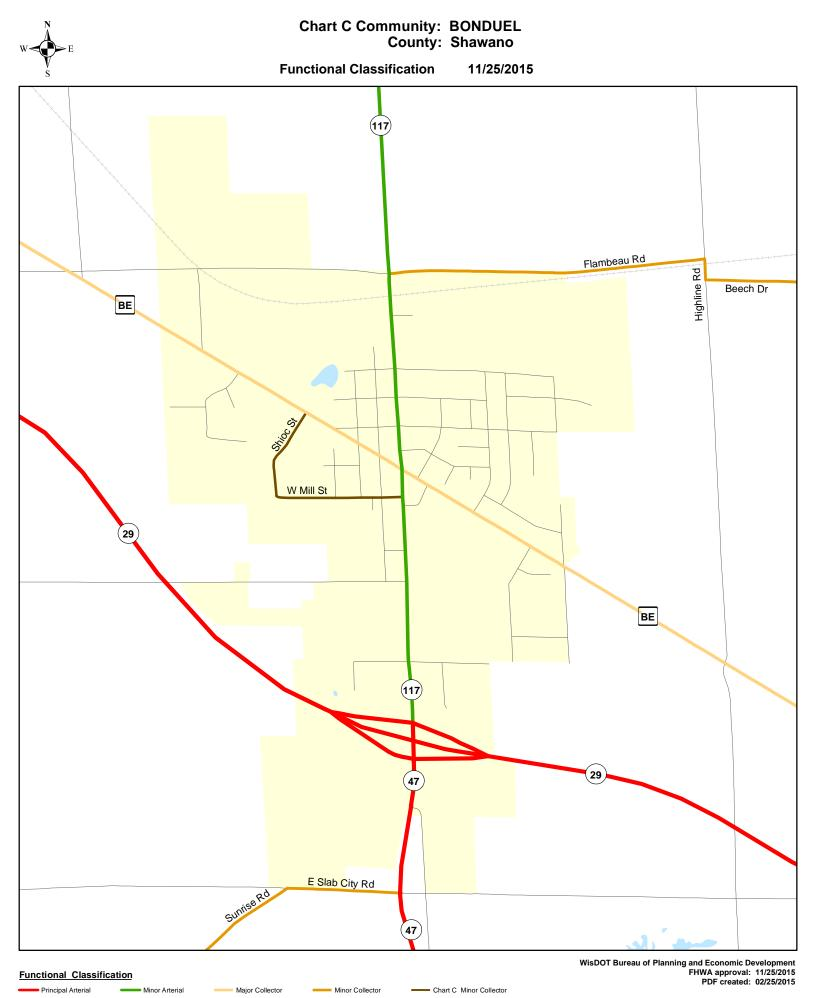
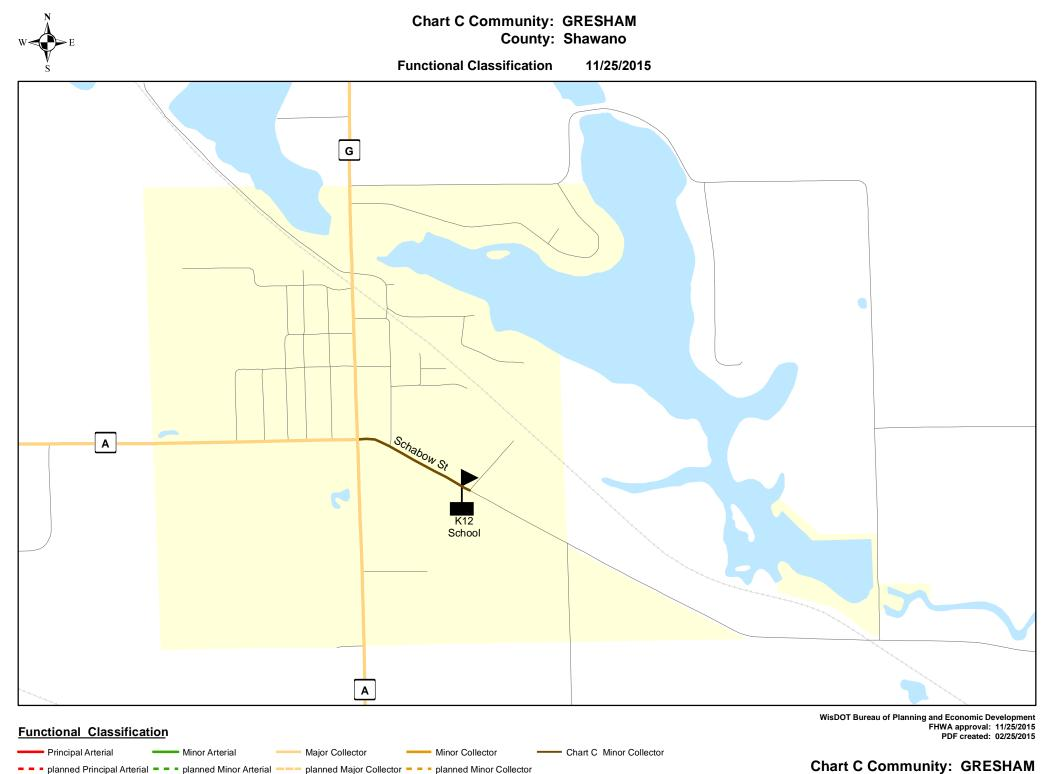


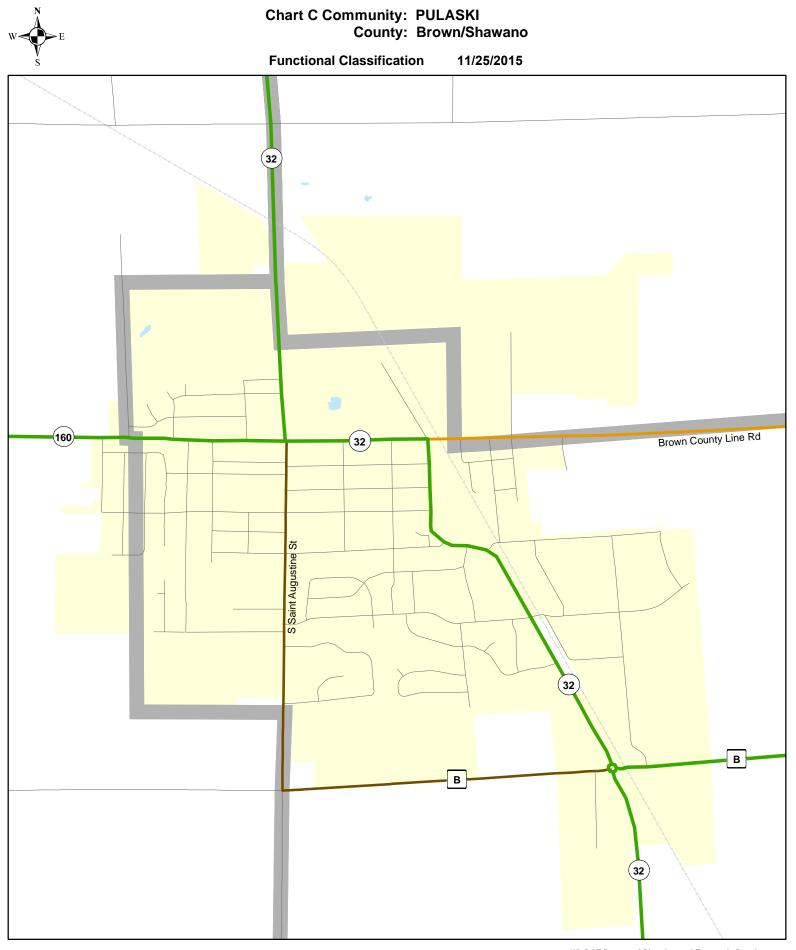
Chart C Community: BONDUEL County: Shawano

Planned Principal Arterial



County: Shawano

Image: second straight in the second straight is a second straight in the second straight in the second straight is a second straight in the second straight is a second straight in the second straight in the second straight is a second straight in the second straight planned Major Collector = = = planned Minor Collector



### Functional Classification

🗕 Principal Arterial 🛛 🔲 Major Collector 🦳 Minor Collector Chart C Minor Collector

Planned Principal Arterial

WisDOT Bureau of Planning and Economic Development FHWA approval: 11/25/2015 PDF created: 02/25/2015

Chart C Community: PULASKI County: Brown/Shawano