Dodge County GRS-IBS Showcase Agenda

Thursday, August 25th 2016 Juneau Community Center

- 8:00 Check-in, Coffee, and Conversation
- 8:30 Welcome and Logistics for the Day WisDOT - Scot Becker and James Luebke

8:45 **GRS-IBS Technology Overview**

- WisDOT General ABC Update WisDOT Bill Dreher ٠
- **GRS-IBS** Overview •
- FHWA Jennifer Nicks
- GRS-IBS Construction FHWA - Daniel Alzamora

9:30 Break

•

10:00 GRS-IBS Dodge County Projects

- Dodge County Perspective Dodge County - Peter Thompson •
- **Design Considerations** Design Engineer- Kristofer Olson (Omnni) •
- Lessons Learned

WisDOT Perspective

- Q&A and Field Trip logistics ٠
- WisDOT James Luebke Project Leader - Brad Abraham (R.A. Smith National, INC.)
- WisDOT James Luebke
- **11:30** Lunch (provided)

12:30 Field Trip to Site (bus transportation provided)*

- Safety protection will be required (shoes, vests, and hard hats) and will not be provided. •
- Site #1 CTH KW over Pratt Creek B-14-217 West Abutment (60% complete structure) •
- Site #2 CTH S over Shaw Brook B-14-216 East Abutment (90% complete structure)

2:30 **Q&A and Wrap-up Discussion**

- Future uses of GRS-IBS •
- Comments and questions about the project
- Closing Remarks
- 3:00 Adjourn

2016 Dodge County GRS-IBS Showcase Contacts

Brad A. Abraham Project Leader R.A. Smith National, Inc. (262) 317-3376 Brad.Abraham@rasmithnational.com

James D. Luebke, P.E. Structural Development Engineer WisDOT Bureau of Structures (608) 266-5098 james.luebke@dot.wi.gov

Kristofer Olson, P.E. Project Manager/Senior Bridge Engineer Omnni Associates, INC. (920) 830-6123 <u>Kris.Olson@omnni.com</u>

Peter Thompson Assistant Commissioner Dodge County (920) 386-3655 pthompson@co.dodge.wi.us




<section-header><list-item><list-item><list-item><list-item><list-item><list-item><list-item><list-item><list-item><list-item><list-item><list-item><list-item><list-item><list-item><list-item><list-item><list-item><list-item><list-item>

Additional Items


- Breaks slideshow, displays, talk to others...
- Site Visit Active site (safety first)
- > PDH's emailed after the showcase
- See BOS website for presentations and additional resources







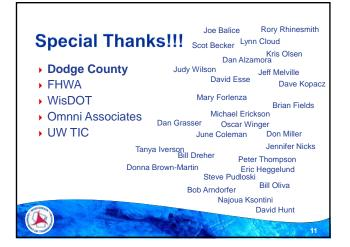

















Dodge County GRS–IBS SHOWCASE





William Dreher, PE Structures Design Chief WisDOT – Bureau of Structures

Why ABC in Wisconsin?

It Is Our Mission!

- Provide leadership in the development and operation of a safe and efficient transportation system.
- Finding innovative and visionary ways to provide better products and services...

Why ABC Now?

- There is a Need & Opportunity!
 - $^{\circ}$ Needs of our customers for less disruption and more safety.
 - The opportunity provided by our Partners at FHWA (Highways for Life, SHRP2, and EDC)
 - FHWA Accelerated Innovation Deployment (AID) Grant Todays Showcase!

WisDOT's ABC Goals

- Develop Accelerated Bridge Construction options to facilitate safe and efficient transportation systems that better serve the public.
 - Safer projects
- Shorter and less disruptive impacts to the traveling public
- Higher Quality
- Potential cost savings
- Opening up the field, more contractors may be able to build these types of bridges

WisDOT ABC Team

• The Team included:

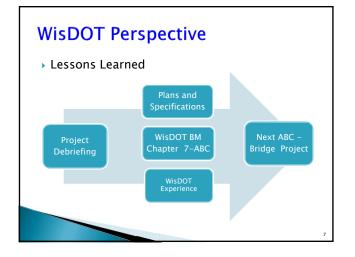
- Guidance State Trans. Innovation Council (STIC)
- Department Bridge, Geotech, and Contract
- Administration Experts
- FHWA Resources and Support
- Consultant, Contractor, and Fabricator Support

The Objective

 Develop the Policy, Guidance, Standards, and Provisions to implement ABC tools and solutions, and get out in front of projects.....

To Meet Project Needs





Future Objectives


- Development of Precast Abutment Standards
- Refinement of GRS-IBS Super Structure Options
- Precast Approach Slabs
- UHPC Applications (Connections & Decks)




- WisDOT SW Region's Local Program (Michael Erickson)
- $\,{}^{_\circ}$ And all of you for your interest in this technology

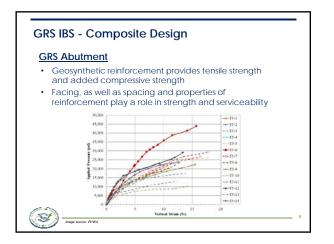









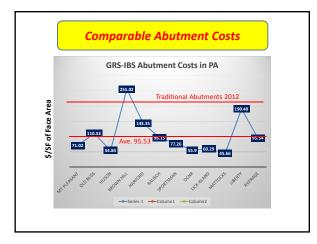




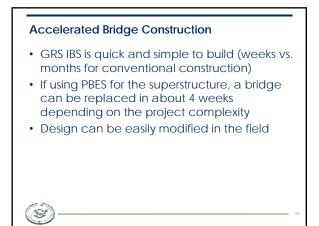


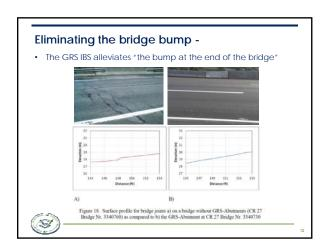












GRS IBS - Where should GRS IBS be considered?

- Water crossings (creeks, rivers, flood plains, tidal zones)
- Grade separations (at grade crossings of road, rail, trails)
- Low volume local roads (ADT less than 400)
- High volume and high loads (ADT in the thousands)
- · Load combinations (Seismic, lateral, thermal, uplift)
- Unusual geometries (Skew, longitudinal grades, transverse grades)
- Superstructure types (Adjacent concrete boxes to steel girders with semi-integral abutment)
- Material selection (Facing, geosynthetic reinforcement, fill)

GRS IBS - Where should GRS IBS <u>not</u> be Considered?

- GRS IBS should not be considered at:
- High water velocities?
 - Deep Scour?
- Excessive Settlement?

I)

• Obstacles or design considerations?

GRS IBS – Example Projects

S

Y

- Different types of crossings
- Different types of superstructures
- Different roadway geometries
- Different types of facings
- Different types of fill materials
- Different types of geosynthetics
- Different designers, from in-house to consultant
- Different construction delivery method, inhouse to contracted
































































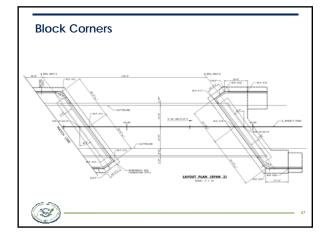














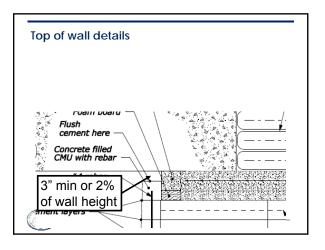










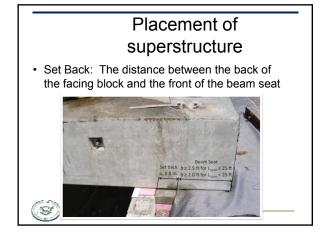




























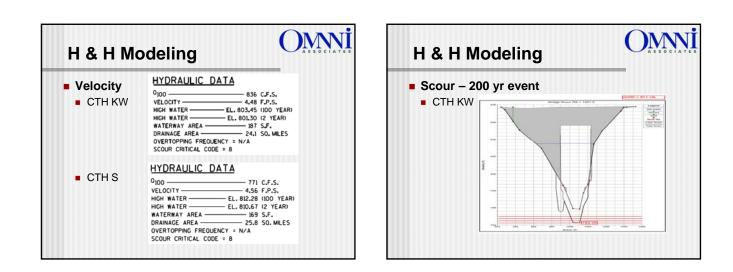


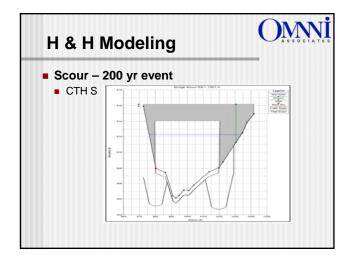



Design Process • Data Gathering • Hydrologic & Hydraulic Modeling • Subsurface Investigation • Planning Meeting/Agency Coordination • Preliminary Design • Permitting/Reports • Final Design & PS&E




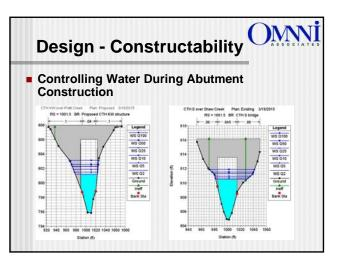


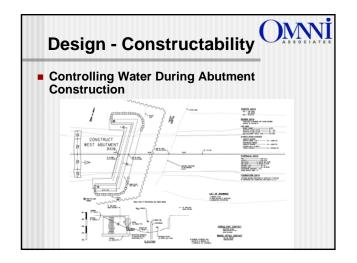


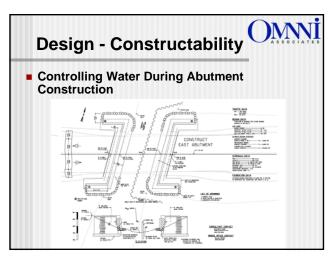


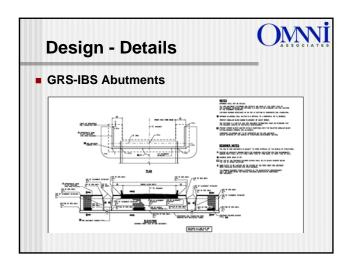


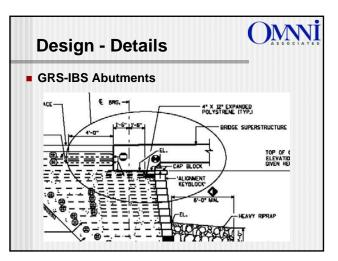


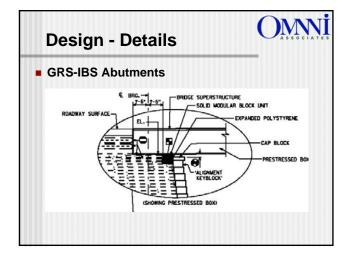


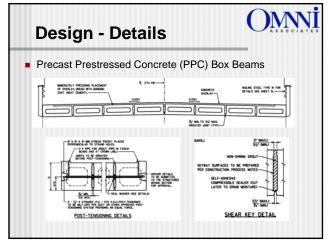







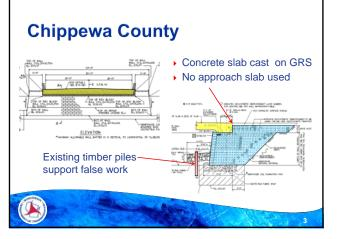







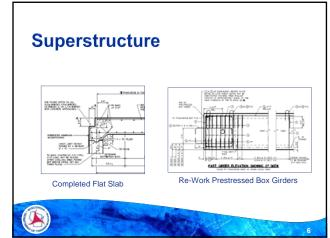



<section-header><section-header><list-item><list-item><list-item><list-item><section-header><list-item><list-item> ORS Abutments • ORS History (2011 – Current) • PHVA - Every Day Counts (EDC1, EDC2, & EDC3) • Demonstration and AID Grants • Actively participating and promoting GRS Technology • Ore tool and not for every location

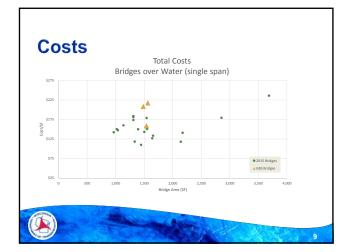


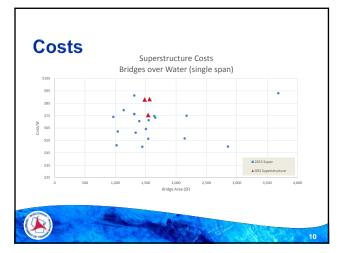


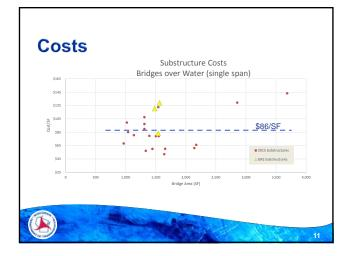


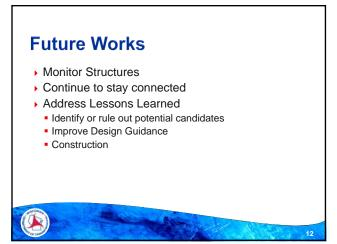









































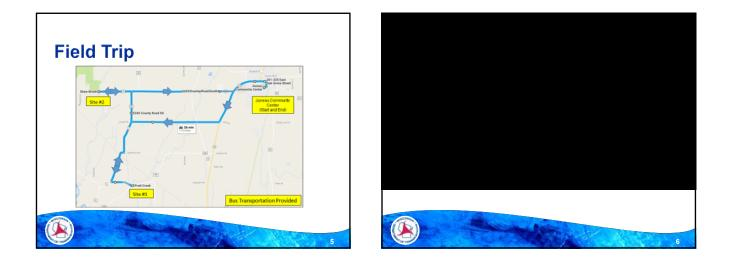


























Showcase Questions?

- GRS-IBS Overview
- Dodge County Sites
- Site Visit



