

Wisconsin Department of Transportation

July 1, 2019

Division of Transportation Systems Development

Bureau of Project Development 4822 Madison Yards Way, 4th Floor South Madison, WI 53705

Telephone: (608) 266-1631 Facsimile (FAX): (608) 266-8459

NOTICE TO ALL CONTRACTORS:

Proposal #06: 2704-09-71

Braun Road

CTH H to 90th Street

Local Street Racine County

Letting of July 9, 2019

This is Addendum No. 01, which provides for the following:

Special Provisions:

Revised Special Provisions			
Article No.	Description		
6	Prosecution and Progress		
7	Traffic		
11	Utilities		
21	Hauling Restrictions		

Schedule of Items:

Revised Bid Item Quantities					
Bid Item	Item Description	Unit	Old	Revised	Proposal
Did itelli			Quantity	Quantity	Total
204.0115	Removing Asphaltic Surface Butt Joint	SY	359	-94	265
204.0150	Removing Curb and Gutter	LF	437	-14	423
205.0100	Excavation Common	CY	100,546	-1,291	99,255
305.0110	Base Aggregate Dense ¾-Inch	TON	950	-90	860
305.0120	Base Aggregate Dense 1 1/4-Inch	TON	27,300	-940	26,360
311.0110	Breaker Run	TON	47,400	-890	46,510
415.0100	Concrete Pavement 10-Inch	SY	9,942	1,077	11,019
415.4100	Concrete Pavement Joint Filling	SY	11,047	-28	11,019
455.0605	Tack Coat	GAL	1,660	-9	1,651
460.6223	HMA Pavement 3 MT 58-28 S	TON	4,511	-36	4,475
460.6224	HMA Pavement 4 MT 58-28 S	TON	3,124	-25	3,099
465.0125	Asphaltic Temporary	TON	832	-171	661
601.0411	Concrete Curb and Gutter 30-Inch Type D	LF	5,539	24	5,563

602.0410	Concrete Sidewalk 5-Inch	SF	13,442	-1,501	11,941
620.0300	Concrete Median Sloped Nose	SF	803	30	833
623.0200	Dust Control Surface Treatment	SY	43,390	7,400	50,790
624.0100	Water	MGAL	3,820	-77	3,743
628.2008	Erosion Mat Urban Class I Type B	SY	105,500	-2,600	102,900
628.7005	Inlet Protection Type A	EACH	76	-1	75
628.7020	Inlet Protection Type D	EACH	75	-1	74
628.7504	Temporary Ditch Checks	LF	800	-30	770
629.0210	Fertilizer Type B	CWT	75.5	-5.5	70
630.0140	Seeding Mixture No. 40	LB	1,900	-40	1,860
630.0200	Seeding Temporary	LB	1,900	880	2,780
637.2230	Signs Type II Reflective F	SF	103.19	10.0	113.19
643.0300	Traffic Control Drums	DAYS	23,800	-4,060	19,740
643.0420	Traffic Control Barricades Type III	DAYS	9,380	-1,400	7,980
643.0705	Traffic Control Warning Lights Type A	DAYS	18,760	-2,800	15,960
643.0715	Traffic Control Warning Lights Type C	DAYS	6,300	-2,800	3,500
643.0900	Traffic Control Signs	DAYS	21,420	-1,540	19,880
646.1020	Marking Line Epoxy 4-Inch	LF	8,684	233	8,917
649,0150	Temporary Marking Line Removable Tape 4-Inch	LF	6,595	1,619	4,976
649.0850	Temporary Marking Stop Line Removable Tape 18-Inch	LF	49	-16	33
SPV.0035.001	Roadway Embankment	CY	33,580	-910	32,670
SPV.0180.001	Topsoil Special	SY	105,500	-2,600	102,900

Deleted Bid Item Quantities			
Bid Item	Item Description	Unit	Old Quantity
415.1100	Concrete Pavement High Early Strength (10-Inch)	SY	1,105
649.0105	Temporary Marking Line Paint 4-Inch	LF	2,025
649.0805	Temporary Marking Stop Line Paint 18-Inch	LF	24

Plan Sheets:

Revised Plan Sheets		
Plan Sheet	Plan Sheet Title (brief description of changes to sheet)	
4	General Notes (Remove Temporary Braun Road R/L)	
26	Haul Routes (Updated Haul Routes)	
35-36	Plan Details (Updated Driveway Location)	
51-52	Paving Grades (Updated Driveway Location)	
66-71	Erosion Control (Update Traffic Control Staging)	
77-78	Storm Sewer Plan/Profile (Updated Driveway Location)	
84	Storm Sewer Plan/Profile (Updated Traffic Control Staging)	
87	Pond Detail Sheet	
105	Typical Sections–Staging (Remove Temporary Braun Road typical section)	
107,	Traffic Control (Update Traffic Control Staging)	
110-112,		
115-122		
130-137	Color Staging (Update Traffic Control Staging)	
144	Alignment Plan (Updated Driveway Location)	
154-160,	Miscellaneous Quantities (Updated Driveway Location, Staging)	
162-185,		
187, 189-191		
206	Plan and Profile (Updated Ditch)	

319-325	Earthwork Tables (Updated Earthwork at Driveway Location and traffic control staging change)
337-340	Cross Sections (Updated in Area of Driveway Revision)

Added Plan Sheets			
Plan Sheet	Plan Sheet Title (brief description of why sheet was added)		
69A-69C	Erosion Control Stage 2A (Update Traffic Control Staging)		
115A-115H	Traffic Control Stage 2A (Update Traffic Control Staging)		
173A-173B	Miscellaneous Quantities (Updated Traffic Control Staging)		

Deleted Plan Sheets			
Plan Sheet	Plan Sheet Title (brief description of why sheet was deleted)		
45-46	Plan Details: Temporary Pavement (Temporary Pavement Removed)		
67-68	Erosion Control – Stage 1 (Update Traffic Control Staging)		
72	Erosion Control – Stage 3 (Update Traffic Control Staging)		
113-114	Traffic Control – Stage 1 (Update Traffic Control Staging)		
123-125	Traffic Control – Winter Operations (Update Traffic Control Staging)		
126-129	Traffic Control – Stage 3 (Update Traffic Control Staging)		
145	Alignment: Temporary Braun Road ((Update Traffic Control Staging)		
207	Plan and Profile: Temporary Braun Road		
326	Cross Sections (Traffic Control Staging)		

The responsibility for notifying potential subcontractors and suppliers of these changes remains with the prime contractor.

Sincerely,

Mike Coleman

Proposal Development Specialist Proposal Management Section

ADDENDUM NO. 01 2704-09-71 July 1, 2019

Special Provisions

6. Prosecution and Progress.

Replace entire article language with the following:

Begin work within ten calendar days after the engineer issues a written notice to do so.

The contract time for completion is based on an expedited work schedule and may require extraordinary forces and equipment.

Winter weather work, grading, excavation of frozen ground, high ground water, dewatering during winter months, and mitigation efforts for high water table elevations shall not be considered adverse weather delays to construction.

Anticipate cold weather asphaltic and concrete paving and ancillary concrete work (curb, sidewalk, etc.). Plan to heat aggregates and water for mixes, and that the heating of the aggregate and water is considered incidental to those concrete items. There will be no adverse weather delay for cold weather construction.

Provide the start date to the engineer in writing within a month after executing the contract but at least 14 calendar days before the preconstruction conference. Upon approval, the engineer will issue the notice to proceed within ten calendar days before the approved start date.

To revise the start date, submit a written request to the engineer at least two weeks before the intended start date. The engineer will approve or deny that request based on the conditions cited in the request and its effect on the department's scheduled resources.

Construction activities are adjacent to live traffic. At all times, provide a 3:1 safety shelf from the construction zone to the location of staged traffic. This applies to all times, including timeframes when construction is not active.

Schedule of Operations

Unless modifications to the staging are approved in writing by the engineer, the department anticipates that the scope of work for each stage shall be as follows and according to the plans:

Stage 1 – Stage 1 Construction activities shall include:

- Construct Braun Road from CTH H to approximately 300-ft west of the CPRR tracks (STA 176BRE+50) under full closure.
- Construct Pond Q and all related ditching and storm sewer.

Winter Operation 2019/2020

- Open Braun Road in both directions from CTH H to the Area 3 Driveway (Site Development Entrance).
- Contractor to coordinate winter maintenance operations per article for "Winter Maintenance" with local municipalities.

Stage 2A - Stage 2A Construction activities shall include:

Construction of Braun Road from approximately 300-ft west of the CPRR tracks (STA 176BRE+50) to 90th St under full closure. Coordinate work concurrent with CPRR crossing contractor. Maintain

traffic on Braun Road in each direction from CTH H to the Area 3 Driveway (Site Development Entrance).

- Construct temporary asphalt widening on the west side of 90th St. Maintain traffic on 90th St one lane in each direction.

Stage 2B - Stage 2B Construction activities shall include:

- Construction of Braun Road from approximately 300-ft west of the CPRR tracks (STA 176BRE+50) to 90th St under full closure. Coordinate work concurrent with CPRR crossing contractor. Maintain traffic on Braun Road in each direction from CTH H to the Area 3 Driveway (Site Development Entrance).
- Construct the eastern portion of the Braun Road / 90th St intersection. Maintain traffic on 90th St one lane in each direction.

Stage 2C - Stage 2C Construction activities shall include:

- Construction of Braun Road from approximately 300-ft west of the CPRR tracks (STA 176BRE+50) to 90th St under full closure. Coordinate work concurrent with CPRR crossing contractor. Maintain traffic on Braun Road in each direction from CTH H to the Area 3 Driveway (Site Development Entrance).
- Construct the western portion of the Braun Road / 90th St intersection. Maintain traffic on 90th St one lane in each direction.

Enhanced Coordination

The project limits include numerous existing and proposed utilities.

Coordinate traffic staging and shifts with the Braun Road Project, WisDOT ID 2704-09-70. Additional coordination with James Peterson and Sons, the Braun Road Phase 1 contractor, is anticipated and all traffic shifts and stage changes in this project that impact Project 2704-09-70 will need to be approved by the engineer.

Coordinate traffic staging and shifts with the CTH H Project, WisDOT ID 3760-00-70. Additional coordination with Michels Corporation, the CTH H Phase 1 contractor, is anticipated and all traffic shifts and stage changes in this project that impact Project 3760-00-70 will need to be approved by the engineer.

FoxConn site and utility construction activities will be underway adjacent to Braun Road. Increased trucking and traffic volumes are expected on CTH H and adjacent roads within the development site area.

Coordinate traffic staging and shifts with adjacent Racine Water and Waste Water Facilities – Braun Road Pumping Station Project. The project is located on Parcel 703 (refer to the right of way plat). Provide construction access to the pumping station project contractor from Braun Road. Additional coordination with the pumping station project contractor is anticipated and stage changes in this project that impact the pumping station project will need to be approved by the engineer.

Time extensions shall not be granted for delays incurred due to existing utilities work, proposed utility installation, or providing access for development site traffic. Ensure these elements are accounted for when determining the construction schedule.

Work Restrictions

The following definitions apply to all roadways constructed in this contract:

Peak Hours:

- 6:00 AM to 7:00 PM, Monday, Tuesday, Wednesday, Thursday, Friday, Saturday

Off-peak Hours:

- 7:00 PM to 6:00 AM Monday, Tuesday, Wednesday, Thursday, Friday, Saturday

Night Time Hours:

- 9:00 PM to 6:00 AM the following day

Weekend Hours:

- 9:00 PM Friday to 6:00 AM Monday

Comply with all local ordinances that apply to local street work operations, including those pertaining to working during night time hours. Furnish any ordinance variance issued by the municipality or required permits to the engineer in writing three days before performing this work.

Closure and Work Restrictions

- Maintain access to residences along Braun Road and 90th Street at all times.

Winter Maintenance

The Village of Mount Pleasant will perform snow removal operations for local roads that are open to the public. Provide Racine County Highway Maintenance, the Village of Mount Pleasant, the Village of Sturtevant, and the Racine County Sheriff's Department with a 24-hour emergency contact number for when maintenance is required.

sef-999-060 (20120330)

Interim and Final Completion of Work

Supplement standard spec 108.10 with the following:

The department will not grant time extensions for the following:

Severe weather as specified in standard spec 108.10.2.2.

Labor disputes that are not industry wide.

Delays in material deliveries.

Each day is defined as a 24-hour period beginning at 12:01 AM. SEF Rev. 14 1211

Interim Completion of work November 30, 2019: Completion of Braun Road from CTH H to the Area 3 Driveway (Site Development Entrance) and Pond Q.

If the contractor fails to complete all work required to open Braun Road in both directions from CTH H to the Area 3 Driveway (Site Development Entrance) and Pond Q as shown in the traffic control plans prior to 12:01 AM December 1, 2019, the department will assess the contractor \$2,500 in interim liquidated damages for each calendar day contract work remains incomplete beyond 12:01 AM December 1, 2019. An entire calendar day will be charged for any period of time within a calendar day that the road remains closed beyond 12:01 AM.

Final Completion of Work July 1, 2020

Enhanced Liquidated Damages

Replace standard spec 108.11 paragraph (3) as follows:

The department will assess \$5,000 in daily liquidated damages. These liquidated damages reflect the cost of engineering, supervision, and a portion of road user costs.

Work Zone Ingress/Egress.

Provide engineer approved signage for access into and out of the work zones at locations approved by the engineer.

At the weekly traffic meetings, provide an Emergency Work Zone Access Plan and required updates, as approved by the engineer, to direct emergency responders accessing the work zone.

Locations of work zone egress or ingress for construction vehicles is subject to approval from the engineer. All construction vehicles shall yield to all through traffic at all locations.

Access to the worksite from Braun Road west of CTH H will be restricted due to a live workzone for construction of Braun Road as part of WisDOT ID 2704-09-70, Braun Road, IH 94 EFR to CTH H and therefore will not be available.

Ensure that proper signage is established indicating no through traffic is permitted along Braun Road at the CTH H/Braun Road intersection and 90th St/Braun Road intersection and that public access to the workzone from CTH H and 90th St is restricted.

Right-of-way

Do not commence work in areas that are not under department or Village of Mount Pleasant ownership as outlined in the plans. Right of way at the intersection of Braun Road and 90th St is in the process of being acquired and work cannot start until it has been. It is anticipated that real estate for the project will be fully clear by Sept 1, 2019. All associated site preparation and demolition work shall be completed by Sept 1, 2019 for those parcels with buildings remaining.

Wetlands

Do not begin construction within wetland areas until the Section 404 permit has been approved. Verify with the engineer that the permit is approved before starting construction in affected wetland areas. Permit approval date is anticipated to be September 1, 2019.

Migratory Birds

Swallow and other migratory birds' nests may be present in the project area. All active nests (when eggs or young are present) of migratory birds are protected under the Federal Migratory Bird Treaty Act. Under the U.S. Migratory Bird Treaty Act, destruction of swallows and other migratory birds or their nests is unlawful unless a permit has been obtained from the U.S. Fish & Wildlife Service (USFWS). Therefore, if swallow and migratory birds' nests are present, work should either occur only between August 30 and May 1st (non-nesting season) or utilize measures to prevent nesting (e.g., remove unoccupied nests during the non-nesting season and install barrier netting prior to May 1). If netting is used, ensure it is properly maintained, then removed as soon as the nesting period is over. If neither of these options is practicable then the USFWS must be contacted to apply for a depredation permit.

Rusty Patched Bumble Bee (Bombus Affinis)

The rusty patched bumble bee (Bombus affinis) was listed as endangered by the U.S. Fish and Wildlife Service (USFWS) under the Endangered Species Act, effective March 21, 2017. Construction activities such as grading outside the mowed shoulder area have the potential to impact ground nests and wildflowers that

may serve as a food source for the bee. If an active rusty-patched bumblebee nest is encountered in construction areas, contact the WisDOT Regional Environmental Coordinator, who will coordinate with USFWS.

Northern Long-eared Bat (Myotis septentrionalis)

Northern Long-eared Bats (NLEB) have the potential to inhabit the project limits because they roost in trees. Roosts may not have been observed on this project, but conditions to support the species exist. The species and all active roosts are protected by the Federal Endangered Species Act. If an individual bat or active roost is encountered during construction operations, stop work and notify the engineer and the WisDOT Regional Environmental Coordinator (REC).

In accordance to the final 4(d) rule issued for the NLEB, the department has determined that the proposed activity may affect, but will not result in prohibited take of the NLEB. The activity involves tree removal, but will not occur within 0.25 miles of a known hibernacula, nor will the activity remove a known maternity roost tree or any other tree within 150 feet of a known maternity roost tree.

If additional trees need to be removed, no clearing shall occur without prior approval from the engineer, following coordination with the WisDOT REC. Additional tree removal beyond the area originally specified will require consultation with the United States Fish and Wildlife Service (USFWS) and may require a bat presence/absence survey. Notify the engineer if additional clearing cannot be avoided to begin coordination with the WisDOT REC. The WisDOT REC will initiate consultation with the USFWS and determine if a survey is necessary.

Prairie Crayfish (Procambarus gracilis)

State listed Special Concern species the Prairie Crayfish (Procambarus gracilis) may occur in the project area. This primarily burrowing crayfish is restricted to prairie regions of southeastern Wisconsin and is the rarest crayfish in Wisconsin. This species frequents burrows in banks of ponds, roadside ditches, small sluggish creeks, marshes, swamps, and small artificial lakes, as well as wet pastures and flat fields in prairies. The burrows can be quite deep and branching, with a characteristic mud chimney. This species spends most of its life in its burrow habitat, coming out at night and during rain events. Breeding occurs and young hatch in early spring, as early as March, with juveniles occurring through spring and summer. Females move to open water for a relatively short period in the summer where the newly hatched young are released. For work in or near wetlands or waterways, contractors should be aware of the occurrence of this species. If crayfish are found in conflict with the project area, crayfish should be placed in a plastic bucket with soil from where the crayfish was found. Project staff should contact at (414) 507-4946 and DNR staff will relocate crayfish to a suitable location.

Submit a schedule and description of Clearing operations with the ECIP 14 days prior to any Clearing operations. The department will determine, based on schedule and scope of work, what additional erosion control measures shall be implemented prior to the start of Clearing operations, and list those additional measures in the ECIP.

7. Traffic.

Replace entire article language with the following:

General

The construction sequence, including the associated traffic control, shall be substantially accomplished as detailed in the Traffic Control Plans, and as described herein.

Maintain access to existing residences and homes at all times until all real estate is acquired. Anticipated real estate clearance date referenced in article *Prosecution and Progress*.

Coordinate traffic requirements under this contract with other adjacent and concurrent department or local municipality projects. Implement and coordinate with other contractors all traffic control as shown on the plans. Modifications to the traffic control plan may be required by the engineer to be safe and consistent with adjacent work by others.

Unless detailed in the plans, do not begin or continue any work that closes traffic lanes outside the allowed time periods specified in this article.

Do not store equipment, vehicles, or materials on adjacent streets beyond the project limits without specific approval of the engineer.

Construction Staging and Traffic Control

Perform construction operations on Braun Road in stages as shown in the Traffic Control Plans and as detailed in the Prosecution and Progress. Coordinate traffic control signing with adjacent projects. Traffic Control associated with the construction operations are as follows:

Braun Road

Braun Road will be constructed under full closure from CTH H intersection to the 90th Street Intersection in Stage 1 and a full closure from the Area 3 Driveway (Site Development Entrance) to the 90th Street Intersection in Stage 2.

Braun Road must remain open in both directions from CTH H intersection to the Area 3 Driveway (Site Development Entrance) after the interim completion date.

90th Street

90th Street to remain open to through traffic at all times.

Emergency Vehicle Access

Maintain emergency vehicular access at all times to roadways located within the project limits.

Construction Contact Information

Provide Village of Mount Pleasant Police Department, Village of Sturtevant Police Department, Town of Somers Police Department, Racine County Sheriff Department, and Racine County with a 24-hour emergency contact number for when traffic control maintenance is required.

Stage 1 Traffic

- Place PCMS 10 days in advance of construction as shown in the plans.
- Close Braun Road east of CTH H to 90th St and provide detour route. Place PCMS 10 days in advance of detour.
- Braun Road \ 90th St Intersection Maintain one lane of traffic in each direction on 90th St on the existing pavement. Maintain one lane of traffic in each direction of Braun Road east of 90th St to the east project limit. Braun road west of 90th St is closed from CTH H to 90th St.
- Coordinate traffic control and work operations with other projects listed under the article Other Contracts.

(Winter Operation 2019/2020)

- Open Braun Road in both directions from CTH H to the Area 3 Driveway (Site Development Entrance). Refer to interim completion date.

Stage 2A Traffic

- Place PCMS 10 days in advance of construction as shown in the plans.
- Braun Road Open in both directions from CTH H to the Area 3 Driveway (Site Development Entrance).
- Braun Road Closed east of the Area 3 Driveway (Site Development Entrance) to 90th St. Closure must be concurrent with the CPRR crossing work (see Railroad Insurance and Coordination – Soo Line Railroad Company (CP) Spec).
- Braun Road \ 90th St Intersection Maintain one lane of traffic in each direction on 90th St on the existing pavement. Maintain one lane of traffic in each direction of Braun Road east of 90th St to the east project limit. Braun road west of 90th St is closed from the Area 3 Driveway (Site Development Entrance) to 90th St.
- Coordinate traffic control and work operations with other projects listed under the article Other Contracts.

Stage 2B

- Braun Road Open in both directions from CTH H to the Area 3 Driveway (Site Development Entrance).
- Braun Road Closed east of the Area 3 Driveway (Site Development Entrance) to 90th St. Closure must be concurrent with the CPRR crossing work (see Railroad Insurance and Coordination Soo Line Railroad Company (CP) Spec).
- Braun Road \ 90th St Intersection Maintain one lane of traffic in each direction on 90th St on temporary asphalt widening. Close Braun Road east of 90th St to the east project limit to construct the eastern portion of the intersection. Maintain access to local residences at all times. Braun Road west of 90th St is closed from the Area 3 Driveway (Site Development Entrance) to 90th St.
- Coordinate traffic control and work operations with other projects listed under the article Other Contracts.

Stage 2C Traffic

- Braun Road Open in both directions from CTH H to the Area 3 Driveway (Site Development Entrance).
- Braun Road Closed east of the Area 3 Driveway (Site Development Entrance) to 90th St. Closure must be concurrent with the CPRR crossing work (see Railroad Insurance and Coordination Soo Line Railroad Company (CP) Spec).
- Braun Road \ 90th St Intersection Maintain one lane of traffic in each direction on 90th St on newly constructed pavement. Maintain one lane of traffic in each direction of Braun Road east of 90th St to the east project limit. Maintain access to local residences at all times. Braun road west of 90th St is closed from east of the Area 3 driveway (site development entrance) to 90th St.
- Coordinate traffic control and work operations with other projects listed under the article Other Contracts.

Wisconsin Lane Closure System Advance Notification

Provide the following advance notification to the engineer for incorporation into the Wisconsin Lane Closure System (LCS).

- TABLE 108-1 CLOSURE TYPE AND REQUIRED MINIMUM ADVANCE NOTIFICATION

Closure type with height, weight, or width restrictions (available width, all lanes in one direction < 16')	MINIMUM NOTIFICATION
Lane and shoulder closures	7 calendar days
Full roadway closures	7 calendar days
Ramp closures	7 calendar days
Detours	7 calendar days
Closure type without height, weight, or width restrictions (available width, all lanes in one direction ≥16')	MINIMUM NOTIFICATION
Lane and shoulder closures	3 business days
Ramp closures	3 business days
Modifying all closure types	3 business days

Discuss LCS completion dates and provide changes in the schedule to the engineer at weekly project meetings in order to manage closures nearing their completion date.

Provide 7-day notice to engineer of expected changes to the status of Area 3 driveway (development site access) prior to implementation. Notice does not constitute approval of those changes. Notify the engineer and Construction Program Work Zone and Traffic Engineer if there are any changes in the schedule, early completions, or cancellations of scheduled work.

11. Utilities.

Replace entire article language with the following:

Additional information regarding recently relocated utility facilities may be available on permits issued to the utility companies. These permits can be viewed at the Region Office during normal working hours. Contact WisDOT SE Freeways Utility Coordinator Greg Berry at (414) 750-7828 for further information.

Underground and overhead utility facilities are located within the project limits. Utility adjustments are required for this construction project as noted below. Coordinate construction activities with a call to Diggers Hotline or a direct call to the utilities that have facilities in the area as required per state statute. Use caution to ensure the integrity of underground facilities and maintain code clearances from overhead facilities at all times.

Some utility work, as described below, is dependent on prior work being performed by the contractor at a specific site. Provide the engineer and the affected utility a good faith notice of when the utility is to start work at the site. Notice shall be given 14 to 16 calendar days in advance of when the site will be available to the utility. Follow up with a confirmation notice to the engineer and the utility not less than 3 working days before the site will be ready for the utility to begin its work.

Contact utility companies listed in the plans prior to preparing bids to obtain current information on existing utility locations and the status of any new utility relocation work.

Utility companies will be performing utility work and adjustments within the limits during the life of the project. The contractor shall cooperate and coordinate construction activities with these companies.

There may be discontinued utility facilities within the project limits. If a conflict with a discontinued utility facility is encountered, contact the appropriate utility owner/representative to coordinate construction activities and proper removal and disposal of said facility as necessary.

Known utilities in the project area are as follows:

AT&T Wisconsin has existing overhead and underground communications facilities within the project limits in the following locations:

- An underground communication line beginning beyond the westerly project limits and running
 easterly along a line approximately 12 feet north of the existing northerly edge of pavement of Braun
 Road to a pedestal at Station 176BRE+00, 40'LT where it turns and runs northerly to beyond the
 project limits. Prior to construction, AT&T Wisconsin will discontinue this line in place.
- An underground communication line beginning beyond the northerly project limits and running southeasterly to a pedestal at Station 182BRE, 31'LT where it turns and runs easterly along the northerly Braun Road right of way to a pole at Station 207BRE+40, 28'LT. Prior to construction, AT&T Wisconsin will discontinue this line in place.
- An overhead communication line beginning at an AT&T Wisconsin pole at Station 207BRE+40, 28'LT and running easterly, crossing 90th Street at Station 1001NS+93, and continuing to a We Energies' pole at Station 208BRE+44, 32'LT. Prior to construction, AT&T Wisconsin will construct a new guy pole at Station 206BRE+44, 37'LT and an overhead guy wire from this new pole running easterly to the existing We Energies' pole at Station 208BRE+44, 32'LT. AT&T Wisconsin will remove the pole at Station 207BRE+31'LT and the existing overhead line.
- An overhead communication line beginning at a We Energies' pole at Station 208BRE+44, 32'LT and running easterly along the existing northerly Braun Road right of way to beyond the project limits. This line will remain in place without adjustment.
- An underground communication line beginning at a pedestal at Station 190BRE+22, 30'LT and running southerly, crossing Braun Road at Station 190BRE+22, to a pedestal at Station 190BRE+14, 23'RT. Prior to construction, AT&T Wisconsin will discontinue this line in place.
- An underground communication line beginning at a pedestal at Station 192BRE+85, 32'LT and running southerly, crossing Braun Road at Station 192BRE+84, to a pedestal at Station 192BRE+84, 17'RT. Prior to construction, AT&T Wisconsin will discontinue this line in place.
- An underground communication line beginning beyond the southerly project limits and running northerly along the easterly 90th Street right of way, crossing Braun Road and continuing northerly to a pedestal at Station 208BRE+44, 34'LT. From there it continues northerly along the easterly right of way to beyond the project limits. Prior to construction, AT&T Wisconsin will construct a new underground communication line beginning beyond the southerly project limits and running northerly and parallel 2' west of the existing underground line, crossing Braun Road and continuing to a pedestal at Station 208BRE+44, 34'LT. The existing underground line will be discontinued in place.

Contact Jeff Oldenburg (262-896-7522) of AT&T Wisconsin 7 days in advance to coordinate locations and any excavation near their facilities.

Charter Communications has existing underground and overhead communications facilities within the project limits in the following locations:

- An existing overhead communications line on We Energies' poles beginning beyond the westerly project limits and running easterly along the existing southerly Braun Road right of way to Station 159BRE+12, 42'RT. Prior to construction, Charter Communications will remove this line.
- An existing underground communications line beginning at a We Energies' pole at Station 159BRE+12, 42'RT and running easterly along the southerly edge of pavement of Braun Road to a pedestal at Station 167BRE+96, 5'RT. From there it continues easterly along a line approximately 12' south of the southerly edge of pavement of Braun Road and ends at a We Energies' pole at Station 172BRE+00, 10'RT. Prior to construction, Charter Communications will discontinue this line in place.
- An existing overhead communications line on We Energies' poles beginning at Station 172BRE+00, 10'RT and running easterly along a line 5' north of the existing southerly Braun Road right of way to Station 206BRE+88, 26'RT where it turns northeasterly, crossing Braun Road at Station 207BRE+54, and continuing northeasterly to a pole at Station 208BRE+44, 32'LT. Prior to construction, Charter Communications will remove this line.
- An existing overhead communications line on We Energies' poles beginning at Station 208BRE+44,
 32'LT and running easterly along the existing northerly Braun Road right of way to beyond the project limits. This line will remain in place without adjustment.

- An existing overhead communications line on We Energies' poles beginning beyond the southerly project limits and running northerly along the existing easterly 90th Street right of way, crossing Braun Road at Station 208BRE+44, and continuing northerly to a pole at Station 208BRE+44, 32'LT and then continuing northerly to beyond the project limits. This line will remain in place without adjustment. Prior to construction and upon completion of We Energies' reconstruction and relocation of poles along the easterly 90th Street right of way as described below, Charter Communications will reconstruct this overhead line on reconstructed and relocated We Energies' poles.

Contact Pete Kruzela (414-908-1339 office/ 414-688-5376 cell) of Charter Communications 7 days in advance to coordinate locations and any excavation near their facilities.

Mount Pleasant, Village of – Sanitary has existing sanitary sewer facilities within the project limits in the following locations:

- An existing sanitary sewer beginning at a manhole at Station 208BRE+24, 18'RT and running easterly along a line 7' south of the southerly edge of pavement of Braun Road to a manhole to beyond the project limits. This line will remain in place without adjustment.

During construction and in conjunction with grading and paving operations, the Village of Mount Pleasant will adjust the manhole at Station 208BRE+24, 18'RT and Station 213BRE+23, 14'RT. Allow 3 days for Mount Pleasant to adjust the manholes.

Contact Anthony Beyer (262-664-7849) of Village of Mount Pleasant 7 days in advance to coordinate locations and any excavation near their facilities.

Racine Water Works Commission (RWWC) has existing underground water facilities within the project limits in the following locations:

- An existing water main beginning beyond the northerly project limits and running southerly along the northbound lanes of 90th Street to Station 208BRE+24, 2'LT where it turns and runs easterly and ends at Station 208BRE+74, 4'LT. This line will remain in place without adjustment.

Prior to construction, RWWC will construct new underground water facilities in the following locations:

- A new water main beginning beyond the westerly project limits and running northeasterly to Station 156BRE+45, 85'LT where it turns and runs easterly to Station 168BRE+77, 85'LT. From there it turns southeasterly to Station 169BRE+07, 72'LT where it turns and runs easterly to Station 172BRE+02, 72'LT. From there it runs southeasterly to Station 178BRE+06, 36'LT where it turns and runs easterly, crossing 90th Street at Station 1001NS+80, to beyond the project limits.
- A new water main beginning at the proposed southerly Braun Road right of way and running northerly, crossing Braun Road at Station 168BRE+57, and continuing northerly and ending at the proposed northerly Braun Road right of way.
- A new water main beginning at a tee at Station 182BRE+63, 33'LT and running northerly to beyond the project limits.
- A new water main beginning at a tee at Station 208BRE+76, 4'LT and running southerly and ending at Station 208BRE+76, 97'RT.

During construction and in conjunction with the construction of the 90th Street intersection in Stage 2, RWWC will construct new underground water facilities beginning at a tee at Station 208BRE+72, 15'LT and running southerly, crossing Braun Road at Station 208BRE+72, and ending at Station 208BRE+72, 80'RT. Provide access as necessary for this water main work during construction.

During construction and in conjunction with grading and paving operations, RWWC will adjust existing water valves. Allow 3 days for RWWC to adjust the water valves.

Contact Chad Regalia (262-497-4611) of Racine Water Works Commission 7 days in advance to coordinate locations and any excavation near their facilities.

Rogers Telecom has existing underground communications facilities within the project limits beginning beyond the southerly project limits and running northerly along a line 25' east of and parallel to the westerly right of way of the Canadian Pacific Railway, crossing Braun Road at Station 178BRE+57, and continuing northerly to beyond the project limits. This line will remain in place without adjustment.

Contact Vickie Moran (262-497-4611) of Rogers Telecom 7 days in advance to coordinate locations and any excavation near their facilities.

Verizon Business has existing underground communications facilities within the project limits beginning beyond the southerly project limits and running northerly along a line 20' west of and parallel to the easterly right of way of the Canadian Pacific Railway, crossing Braun Road at Station 179BRE+17, and continuing northerly to beyond the project limits. This line will remain in place without adjustment.

Contact Tom Buher (708-458-6410 office / 708-261-1394 cell) of Verizon Business 7 days in advance to coordinate locations and any excavation near their facilities.

We Energies – Electric has existing overhead and underground electric facilities within the project limits in the following locations:

- An existing overhead electric line beginning beyond the westerly project limits and running easterly along the existing southerly Braun Road right of way to Station 159BRE+12, 42'RT. Prior to construction, We Energies will relocate this line as noted below. The existing line and poles will be removed.
- An existing overhead electric line beginning at a pole at Station 170BRE+59, 82'LT and running southeasterly to a pole at Station 171BRE+60, 41'LT where it turns and runs southeasterly, crossing Braun Road at Station 171BRE+92, and continuing southeasterly to a pole at Station 172BRE+00, 10'RT. From there it runs easterly along the existing southerly Braun Road right of way to Station 206BRE+88, 26'RT where it turns and runs northeasterly, crossing Braun Road at Station 207BRE+54, and continues northeasterly to a pole at Station 208BRE+44, 32'LT. Prior to construction, We Energies will relocate this line as noted below. The existing line and poles will be removed.
- An existing overhead electric line beginning at Station 208BRE+44, 32'LT and running easterly along the existing northerly Braun Road right of way to beyond the project limits. This line will remain in place without adjustment.
- An existing overhead electric line beginning at Station 174BRE+10, 9'RT and running northeasterly, crossing Braun Road at Station 174BRE+16, and continuing to a pole at Station 174BRE+40, 39'LT. Prior to construction, We Energies will remove these poles and line.
- An existing overhead electric line beginning at Station 179BRE+36, 8'RT and running northerly, crossing Braun Road at Station 179BRE+35, and continuing to a pole at Station 179BRE+29, 67'LT. Prior to construction, We Energies will remove these poles and line.
- An existing overhead electric line beginning at Station 181BRE+96, 11'RT and running northerly, crossing Braun Road at Station 181BRE+96, and continuing to a pole at Station 181BRE+87, 75'LT. Prior to construction, We Energies will remove these poles and line.
- An existing underground electric line beginning a pole at Station 194BRE+96, 18'RT and running southerly to beyond the project limits. Prior to construction, We Energies will extend and reconstruct this line as noted below.
- An existing overhead guy wire beginning at a guy pole at Station 207BRE+56, 31'LT and running easterly, crossing 90th Street at Station 1001NS+94, and continuing to a pole at Station 208BRE+44, 32'LT. Prior to construction, We Energies will remove this pole and line.
- An existing overhead electric line beginning beyond the southerly project limits and running northerly along the existing easterly 90th Street right of way, crossing Braun Road at Station 208BRE+44, and continuing northerly to a pole at Station 208BRE+44, 32'LT and then continuing northerly along the easterly right of way to beyond the project limits. Prior to construction, We Energies will reconstruct this line in place from Station 999NS+20, 32'RT to a pole at Station 208BRE+44, 32'LT.

Prior to construction, We Energies will construct new overhead electric facilities in the following locations:

- A new overhead electric line beginning at a pole at Station 177BRE+76, 50'LT running easterly along a line 2.5' south of and parallel to the existing northerly Braun Road right of way, crossing 90th Street at Station 1001NS+93, and continuing to an existing pole at Station 208BRE+44, 32'LT.
- A new overhead electric line beginning at a pole at Station 179BRE+46, 46'LT running northwesterly to and existing pole at Station 179BRE+29, 67'LT.

Contact Dan Toomey (414-944-5695) of We Energies 7 days in advance to coordinate removals, construction, locations and any excavation near their facilities.

We Energies – Gas has existing underground gas facilities within the project limits in the following locations:

- An existing underground gas line beginning beyond the westerly project limits and running easterly along the southerly edge of pavement of Braun Road to Station 158BRE+59, 3'RT. From there the line runs southeasterly to Station 159BRE+46, 11'RT and then runs easterly along a line approximately 5' north of and parallel to the existing southerly Braun Road right of way, crossing 90th Street at Station 1001NS+30, and continuing easterly and ending at Station 209BRE+88, 29'RT. Prior to construction, We Energies will relocate this line as noted below. The existing line will be discontinued in place.
- An existing underground gas line beginning at a tee at Station 207BRE+70, 31'RT and running northerly, crossing Braun Road at Station 207BRE+73, and continuing northerly to beyond the project limits. Prior to construction, We Energies will discontinue the existing line in place between Station 207BRE+70, 31'RT and Station 207BRE74, 22'LT.

Prior to construction, We Energies will construct new underground gas facilities in the following locations:

- A new underground low-pressure gas line beginning beyond the westerly project limits and running easterly along a line 8' south of and parallel to the proposed northerly Braun Road right of way to Station 168BRE+36, 103'LT where it turns and runs southeasterly to Station 178BRE+78, 40'LT. From there it turns and runs easterly along a line 8' south of and parallel to the existing northerly Braun Road right of way, crossing 90th Street at Station 1004NS+08, and ending at Station 209BRE+88, 39'LT.
- A new underground low-pressure gas line beginning at a tee at Station 207BRE+68, 39'LT and running southerly and ending at Station 207BRE+68, 170'RT.
- A new underground low-pressure gas line beginning at a tee at Station 207BRE+72, 39'LT and running northerly along a line 2' east of and parallel to the existing westerly 90th Street right of way and tying into the existing main at Station 1006NS+39, 28'LT.
- A new underground high-pressure gas line beginning beyond the westerly project limits and running easterly along a line 3' north of and parallel to the proposed southerly Braun Road right of way to Station 206BRE+60, 133'RT where it turns and runs northeasterly to Station 207BRE+46, 50'RT. From there it turns and runs easterly along a line 15' south of and parallel to the existing southerly Braun Road right of way to beyond the project limits.

Prior to and during construction, We Energies will construct new underground gas facilities in the following locations:

- A new underground low-pressure gas line beginning at Station 176BRE+20, 55'LT and running easterly, crossing under the Canadian Pacific Railway, along a line 8' south of and parallel to the proposed northerly Braun Road right of way to Station 181+60, 32'LT. Construction of this gas line is anticipated to be completed by August 1, 2019.
- A new underground high-pressure gas line beginning at Station 176BRE+20, 115'RT and running easterly, crossing under the Canadian Pacific Railway, along a line 3' north of and parallel to the proposed southerly Braun Road right of way to Station 187+70, 125'RT. Construction of this gas line is anticipated to be completed by August 1, 2019.

Contact Dan Toomey (414-944-5695) of We Energies 7 days in advance to coordinate construction, locations and any excavation near their facilities.

WisDOT has no existing lighting facilities within the project limits. Prior to construction, as part of Project ID 3760-00-70, WisDOT will construct new underground lighting conduit beginning beyond the westerly project limits and running northeasterly and ending at Station 156BRE+29, 51'RT.

Contact Eric Perea (414-750-0935) 7 days in advance to coordinate locations and any excavation near their facilities.

WisDOT has no existing traffic signal facilities within the project limits. Prior to construction, as part of Project ID 3760-00-70, WisDOT will construct new underground signal conduit and pull boxes at Station 156BRE+23, LT and RT.

Contact Jarrett Gates (262-548-5894 office/ 414-750-2472 cell) of WisDOT 7 days in advance to coordinate locations and any excavation near their facilities.

WisDOT has no existing traffic management and communications facilities within the project limits. Prior to construction, as part of Project ID 3760-00-70, WisDOT will construct new underground communications conduit beginning beyond the westerly project limits and running northeasterly and ending at Station 156BRE+29, 65'RT.

Contact Jeff Madson (414-225-3723) of WisDOT 7 days in advance to coordinate locations and any excavation near their facilities.

21. Hauling Restrictions.

Replace entire article language with the following:

Replace standard spec 107.2 with the following:

Prior to hauling any materials to or from the project, all trucking providers will be required to attend a mandatory pre-haul conference. The purpose of the pre-haul conference is to discuss specific project hauling requirements, placard implementation, weekly haul forecasting and reporting, and the processes required to secure approvals for any hauling routes not shown in the plan. Attendance of this conference is considered incidental to the work. Any trucking provider not attending the pre-haul conference will not be allowed to haul for the project.

The department will provide placards at the pre-haul conference for all trucks hauling materials to and from the project. These placards must be displayed on the dash when actively hauling for the project. Additional placards can be picked up at the Development Roads field office. Obtaining, distributing, and placement of the placards as well as implementation of the placard system is considered incidental to the work. Provide a forecast of the following week's hauling activities by 10:00 AM each Wednesday. The hauling forecast shall include the following information for each individual haul route for each day's hauling activities: the number of trucks hauling, the number of overall truck trips, the hours in operation, and the type of material being hauled. The haul route includes all roadways utilized between the material source/waste site and the project. The hauling forecast shall not combine haul routes. The department will provide a spreadsheet format for use in forecast reporting. The weekly hauling forecast and reporting is considered incidental to the work.

If additional haul routes are needed that are not shown in the plan, or part of the state trunk highway system, submit a New Haul Route Request Form detailing any additional haul routes three business days in advance of any proposed hauling to the department. Include the months, days of the week, time of day, number of trucks, types of trucks and maximum loads of trucks anticipated to accomplish the project work. The New Haul Route Request Form can be found on the department's 511 website at the address listed below.

https://projects.511wi.gov/fdr/trucking/

The department will review the request and either approve or provide a letter with comments and proposed revisions to the contractor within three business days of its receipt. If approved, the department will subsequently survey the existing condition of that haul route to establish a baseline for assessing damage that the contractor's hauling operations might cause.

At all times, conduct operations in a manner that will cause a minimum of disruption to traffic on existing roads.

Do not haul materials of any kind on, along or across any portion of 94 / IH 41, from noon Friday, July 10th, 2020 to 6:00 AM Monday, July 20th, 2020.

Schedule of Items

Attached, dated July 1, 2019, are the revised Schedule of Items Pages 1 – 11.

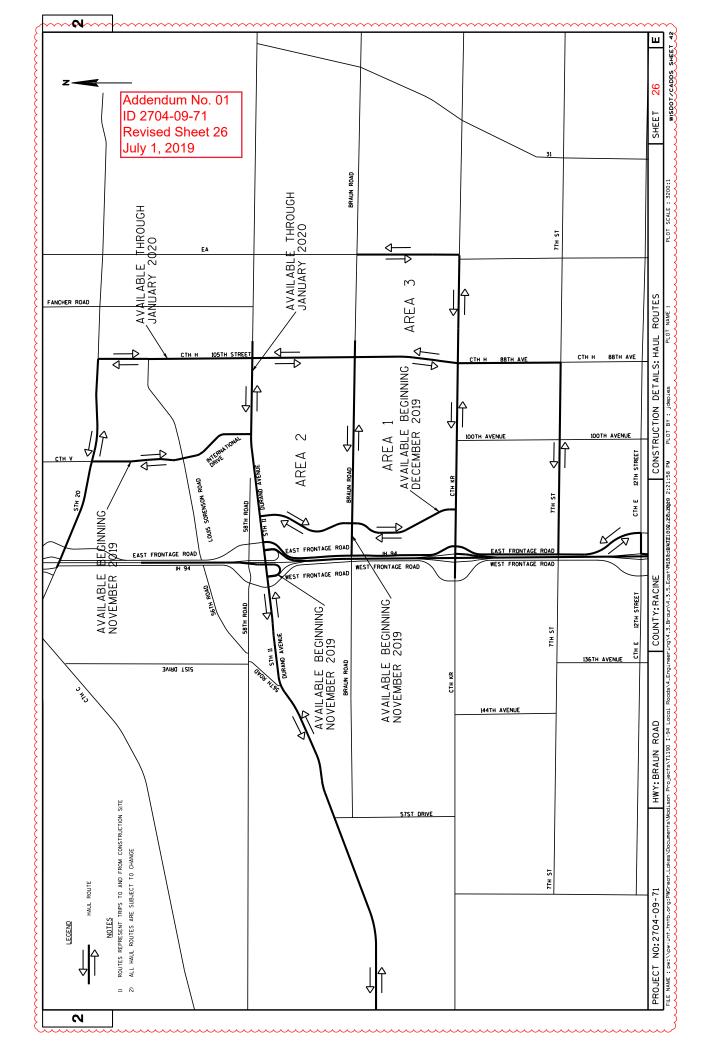
Plan Sheets

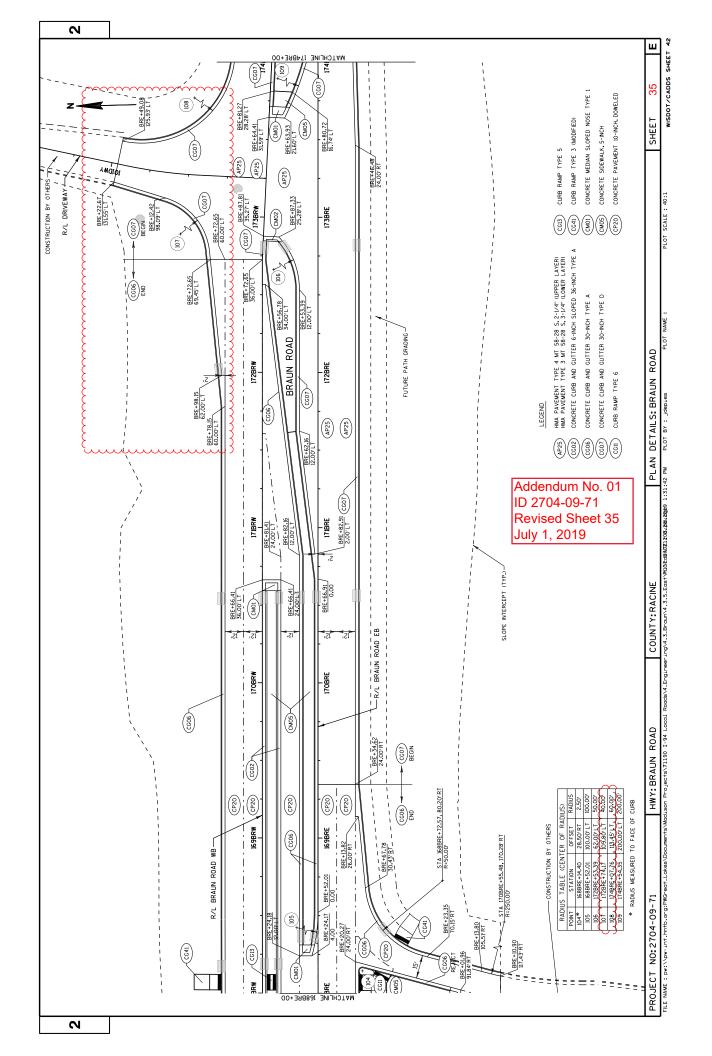
The following 8½ x 11-inch sheets are attached and made part of the plans for this proposal:

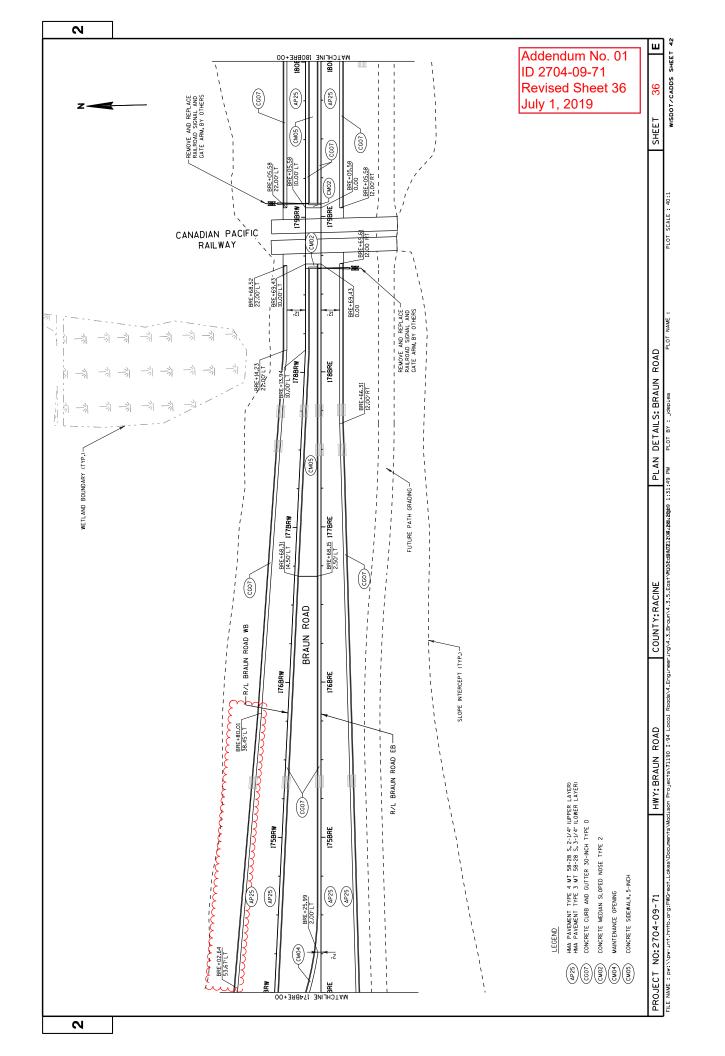
Revised: 4, 26, 35, 36, 51, 52, 66 - 71, 77, 78, 84, 87, 105, 110 - 112, 115, 116 - 119, <math>102 - 122, 130 - 137, 144, 154 - 160, 162 - 185, 189 - 191, 206, 319, and <math>337 - 340.

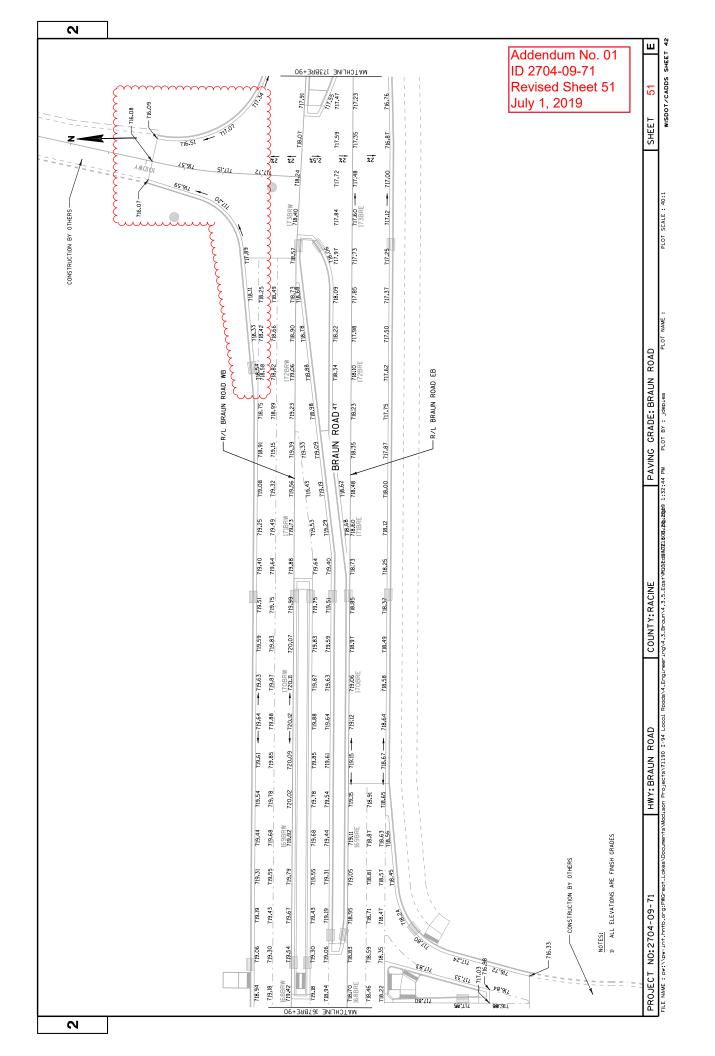
Added: 69A – 69C, 115A – 115H, 173A and 173B

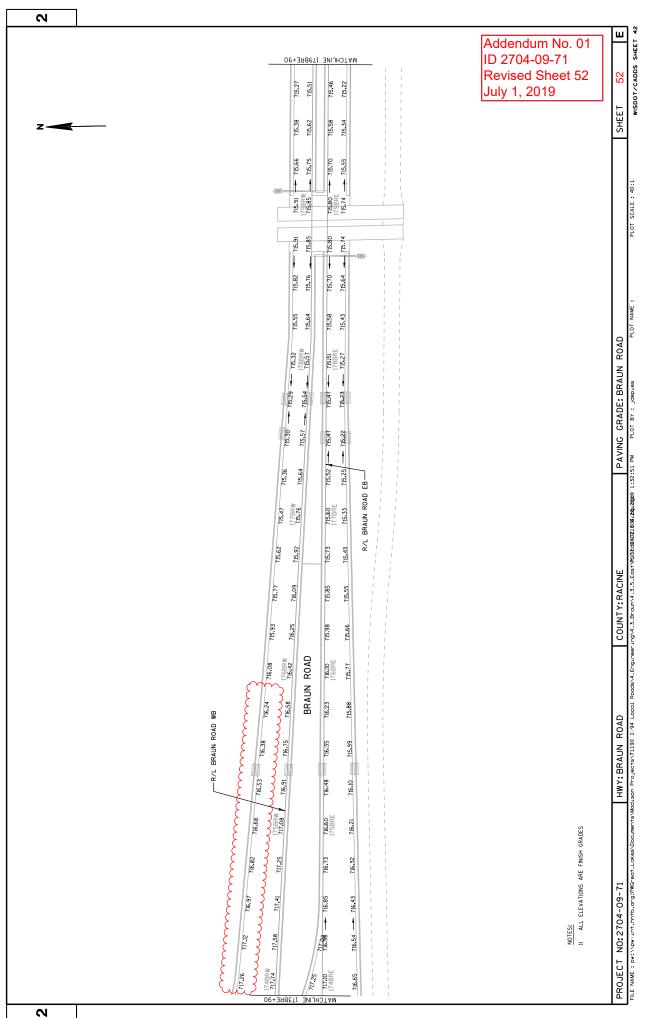
END OF ADDENDUM

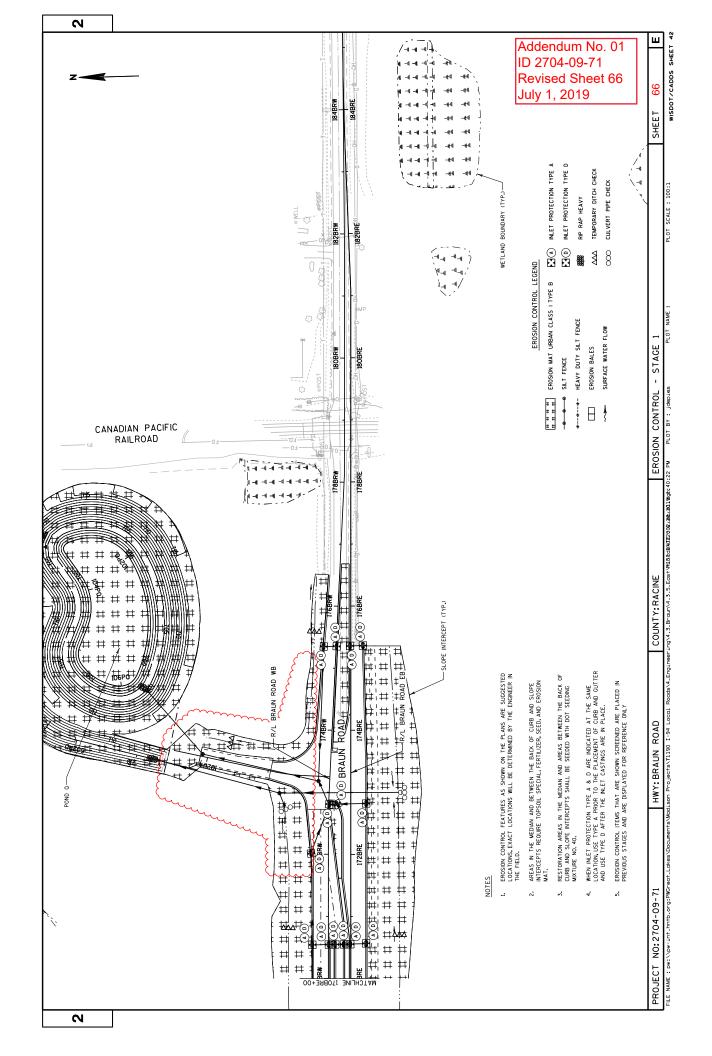


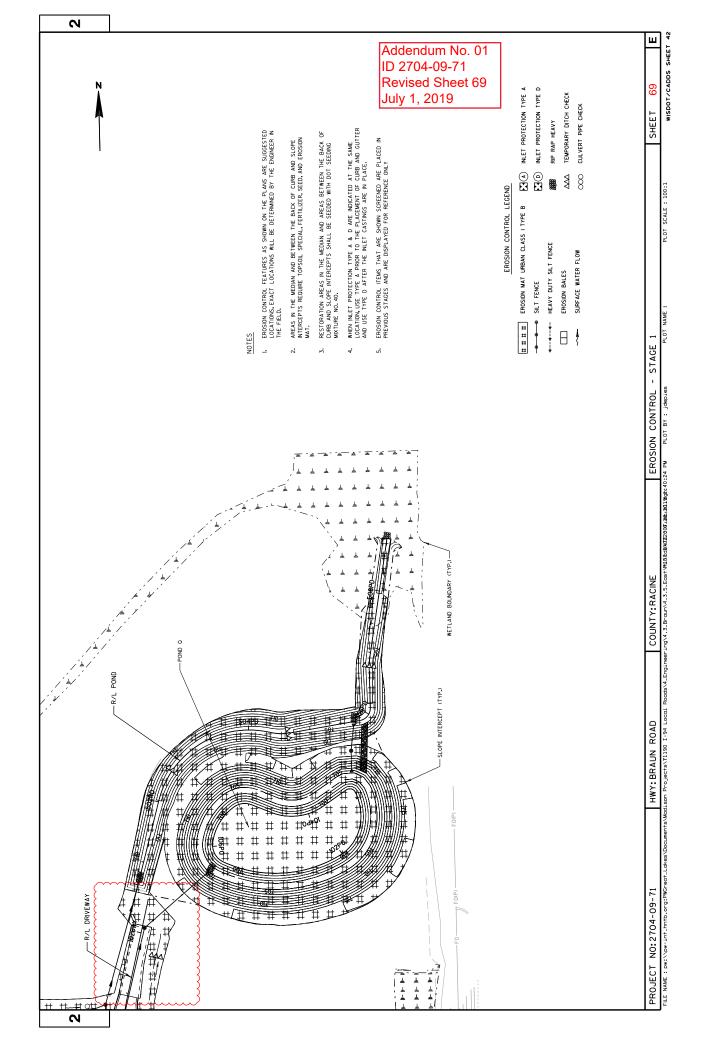


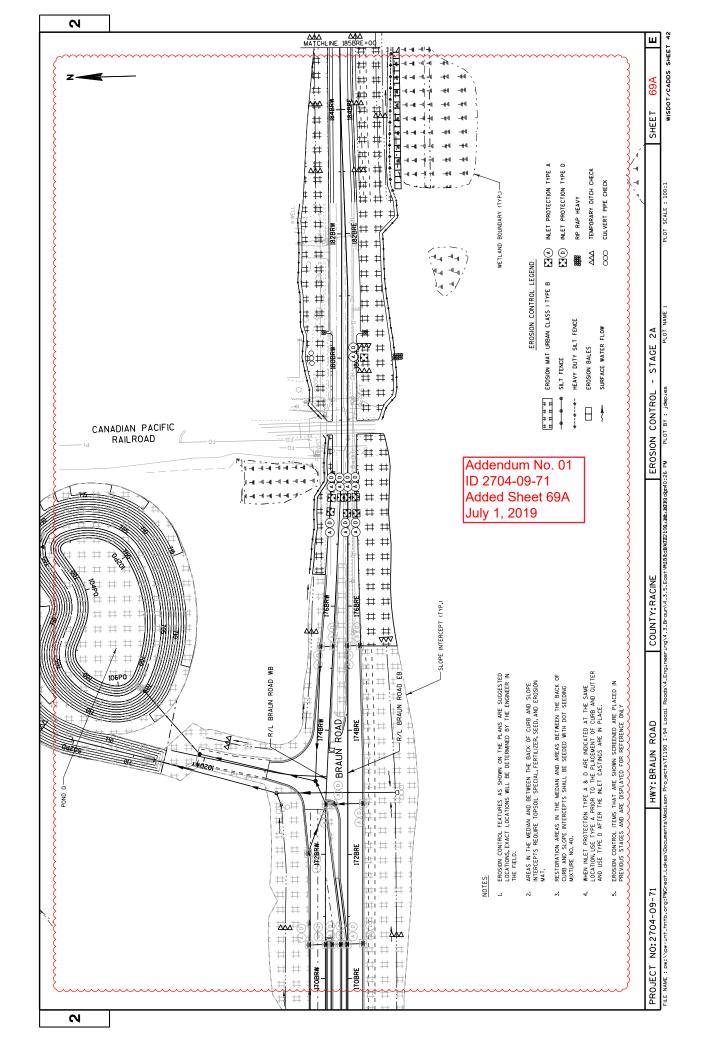


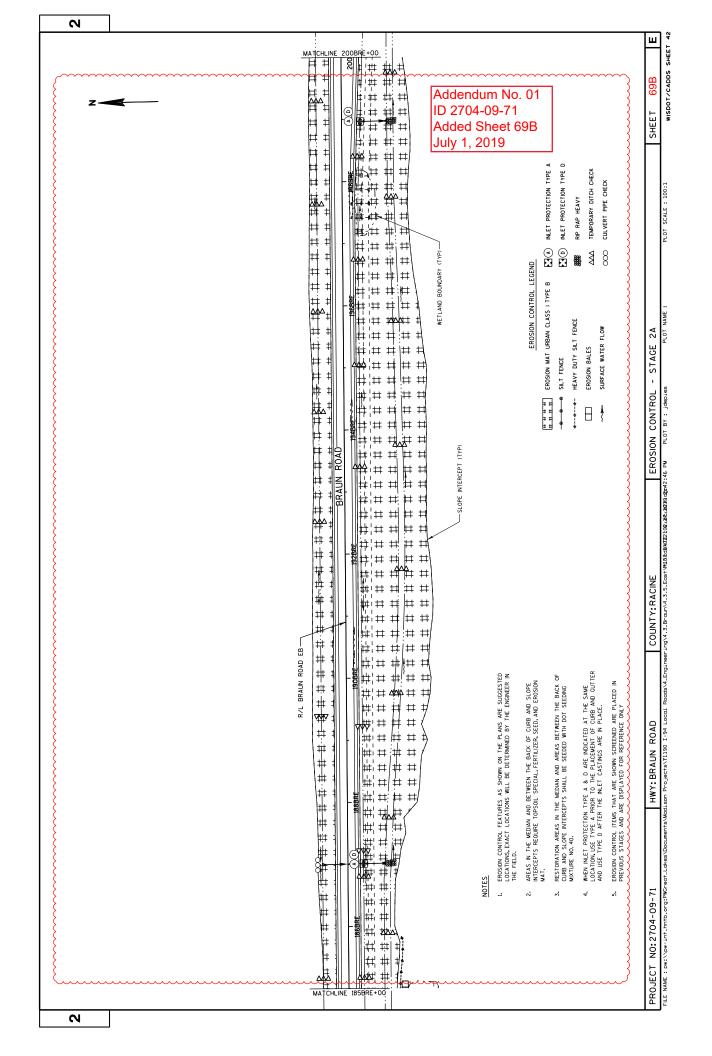


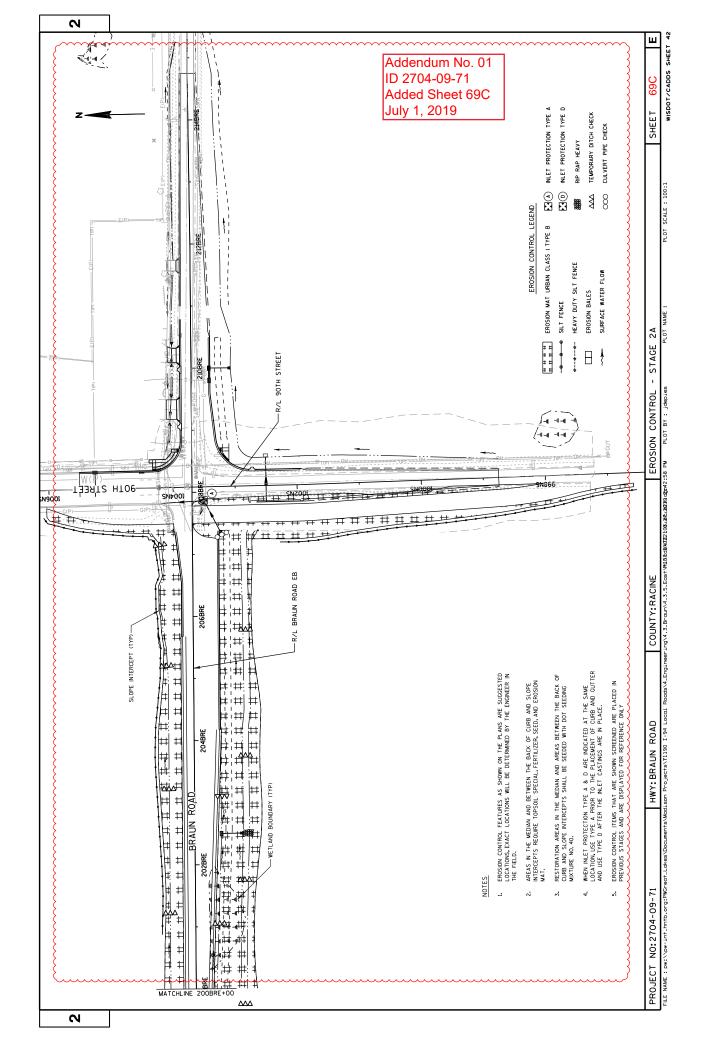


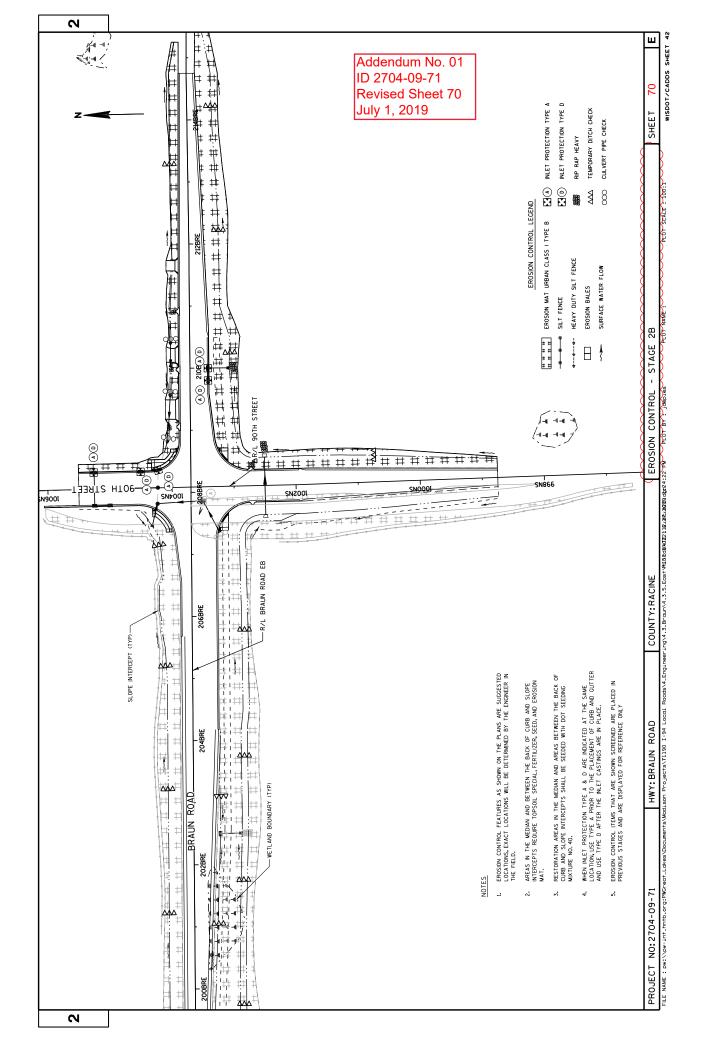


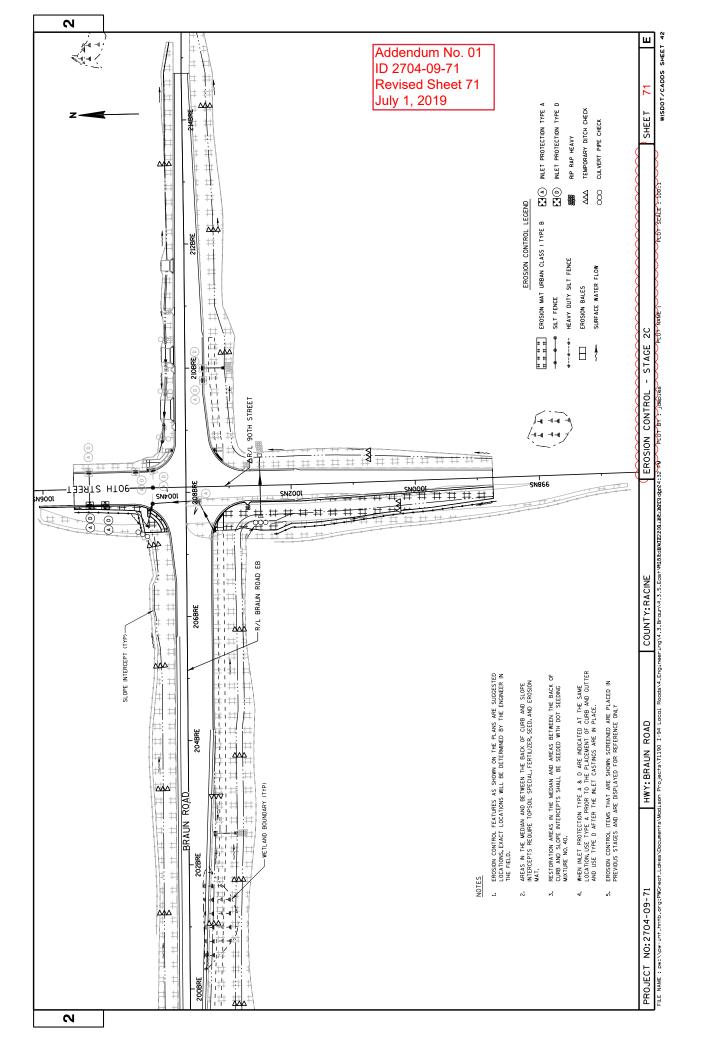


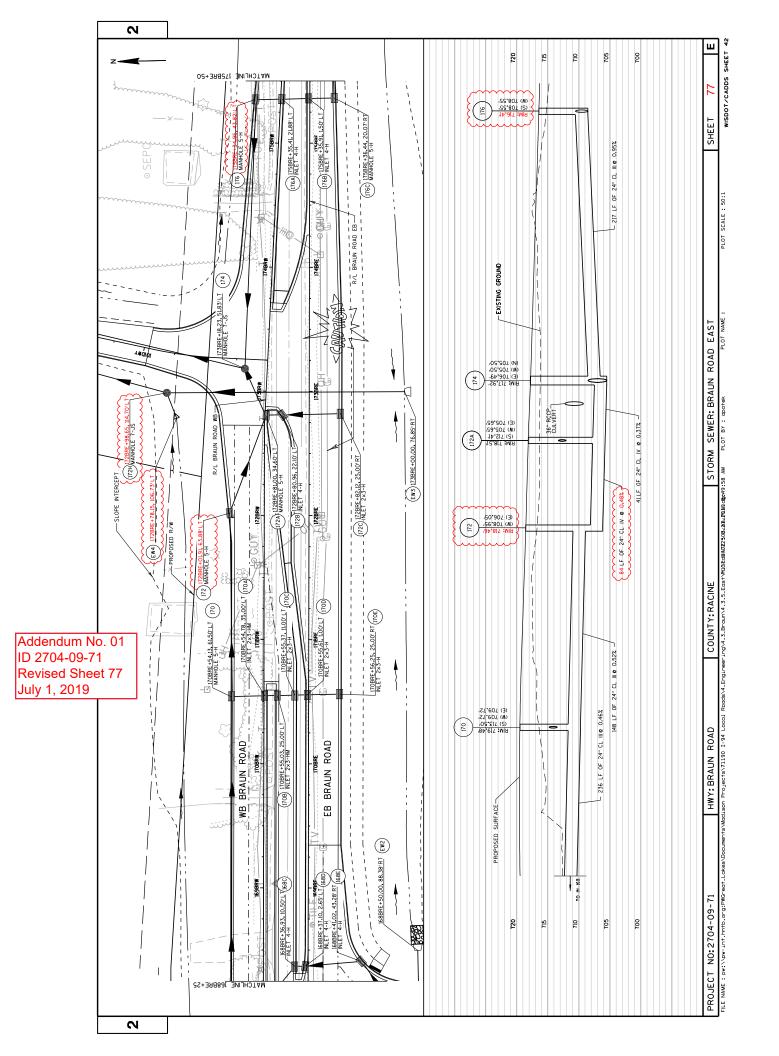


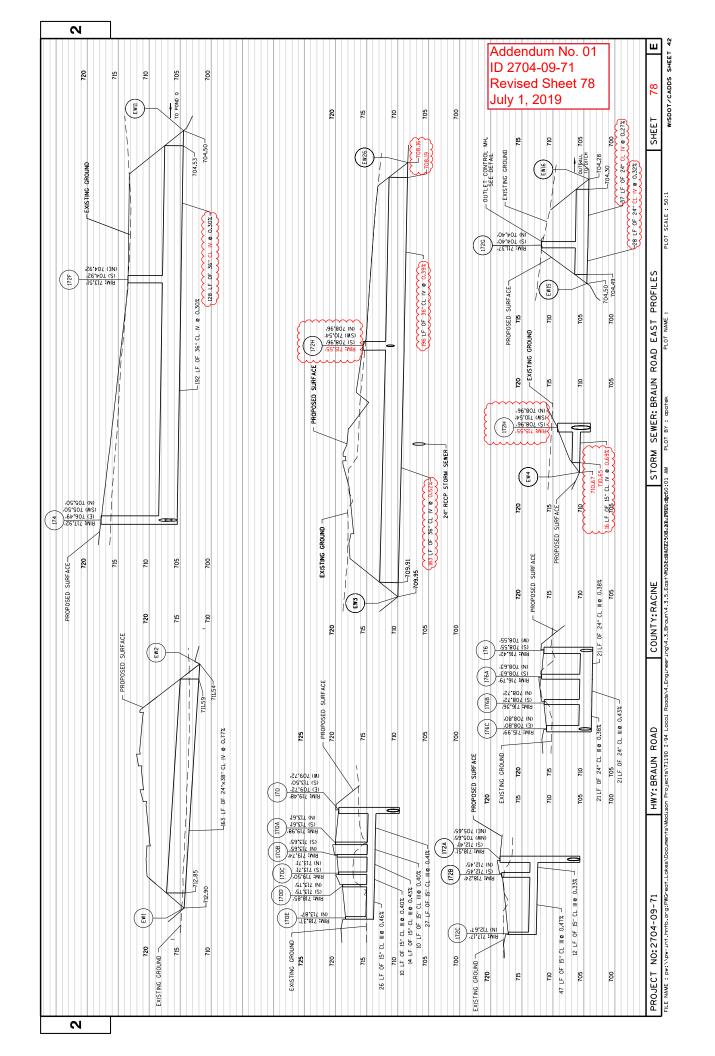


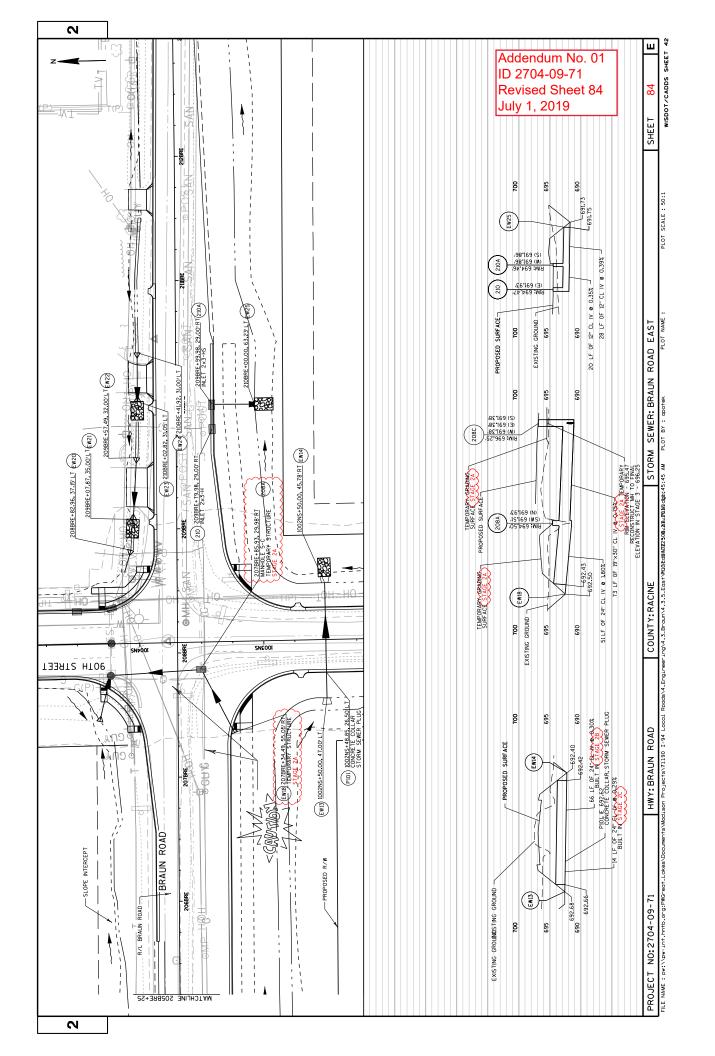


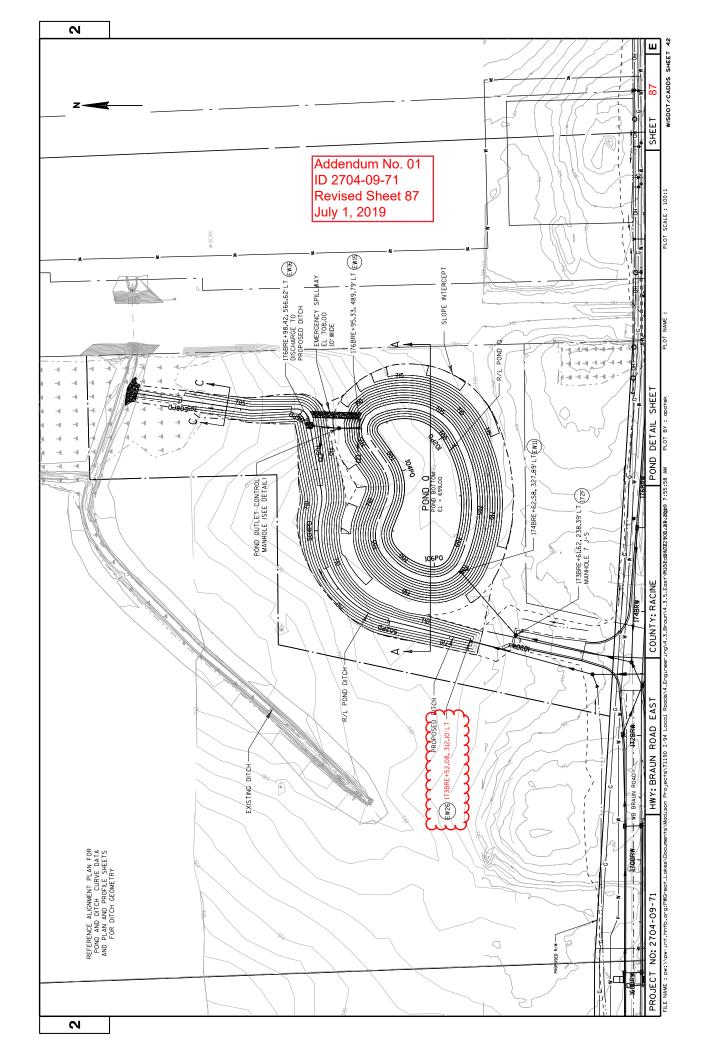


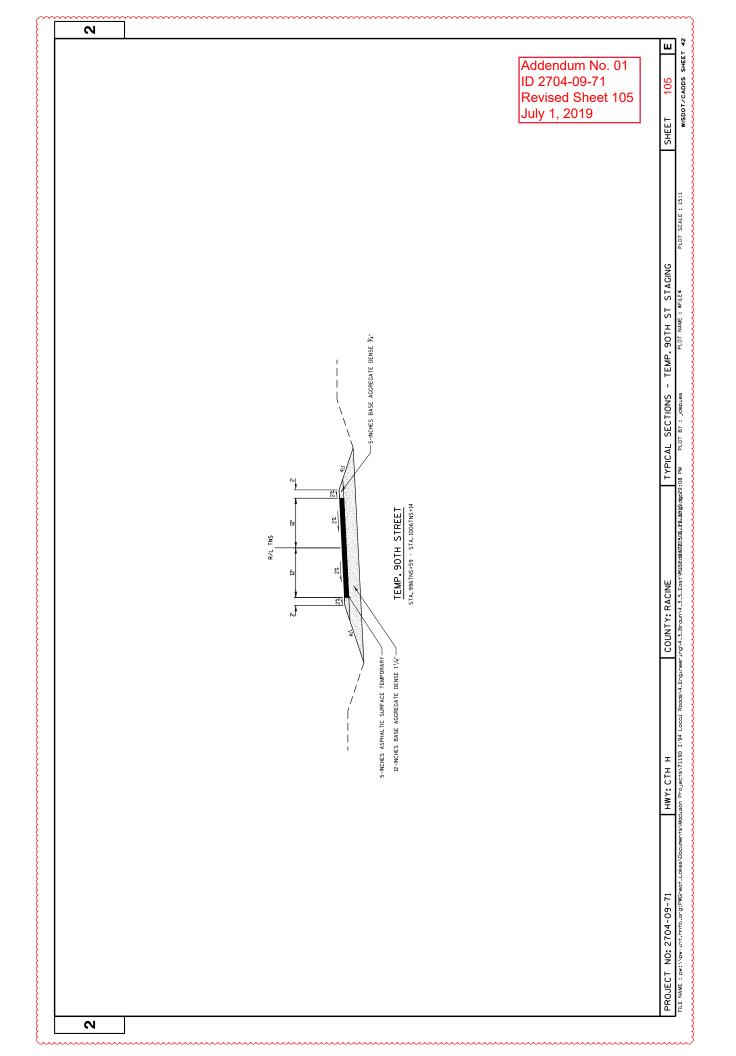


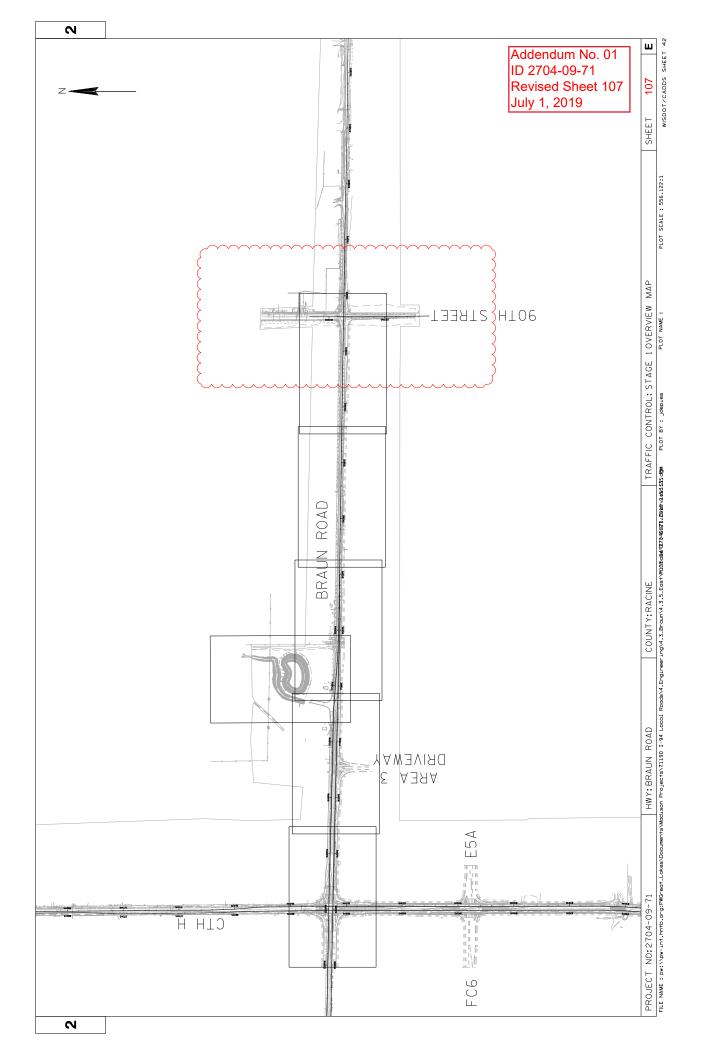


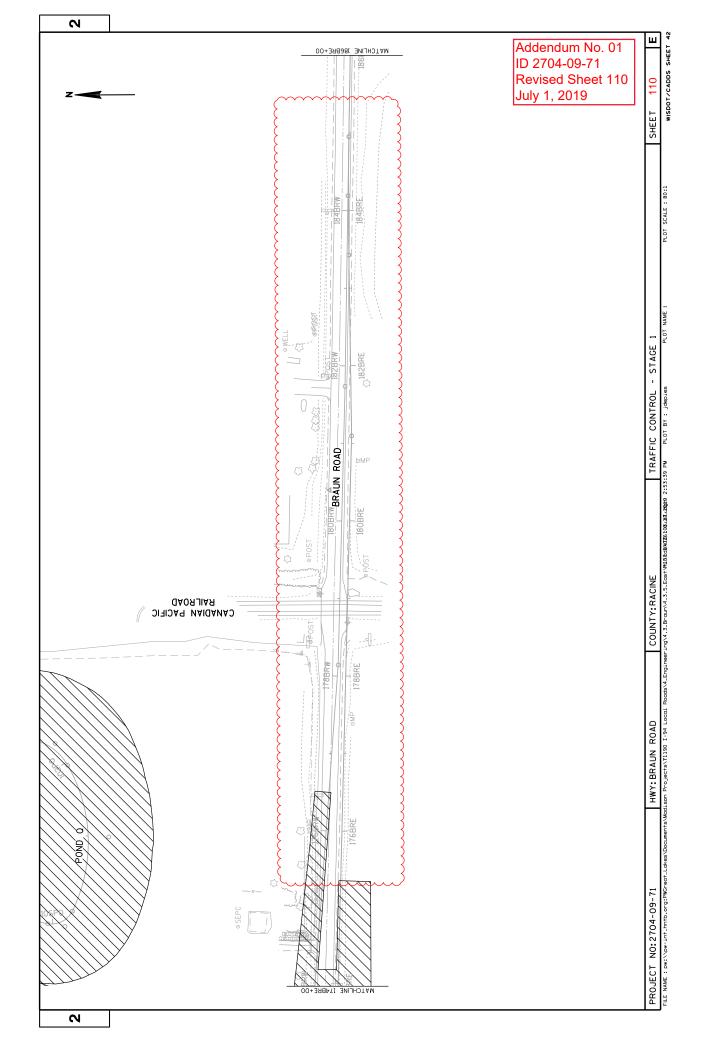





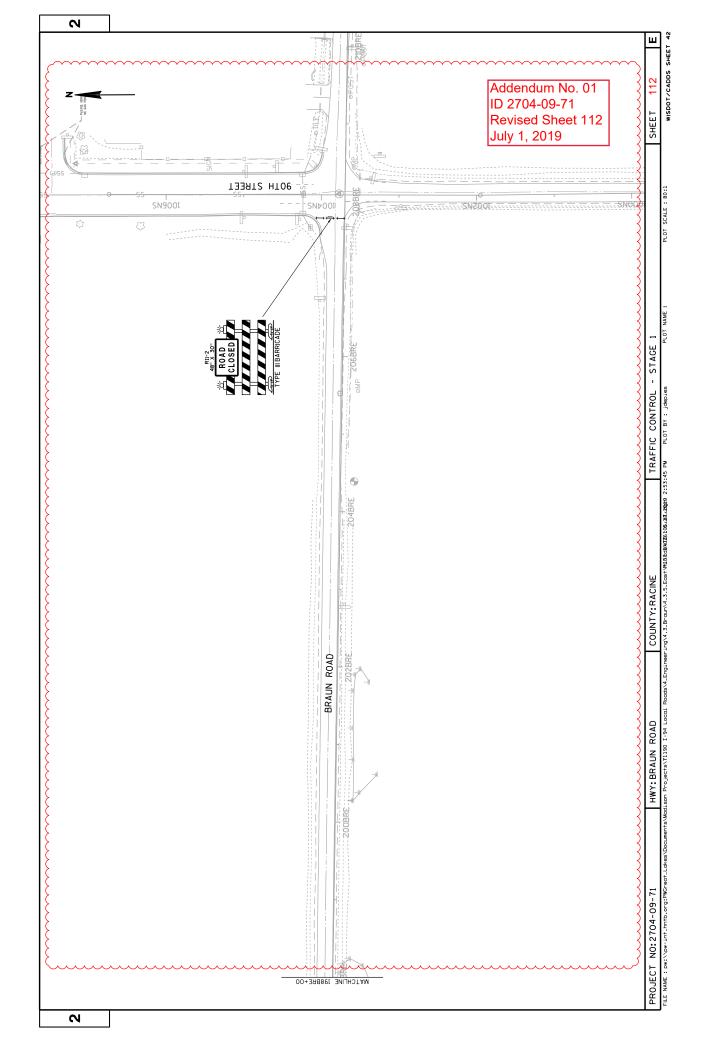


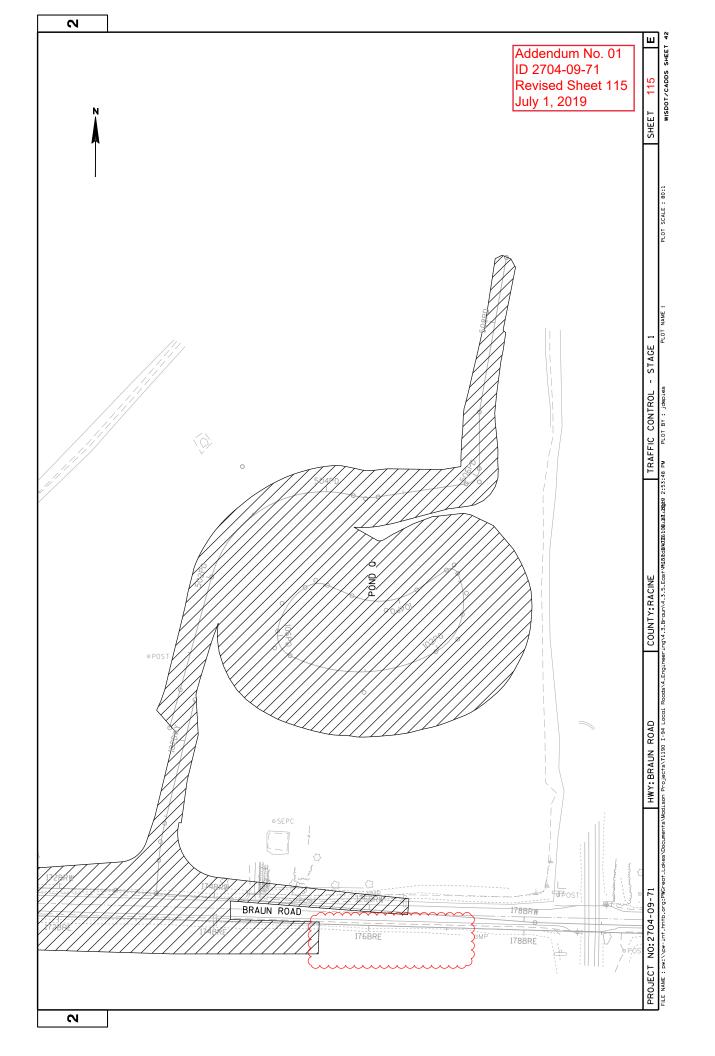


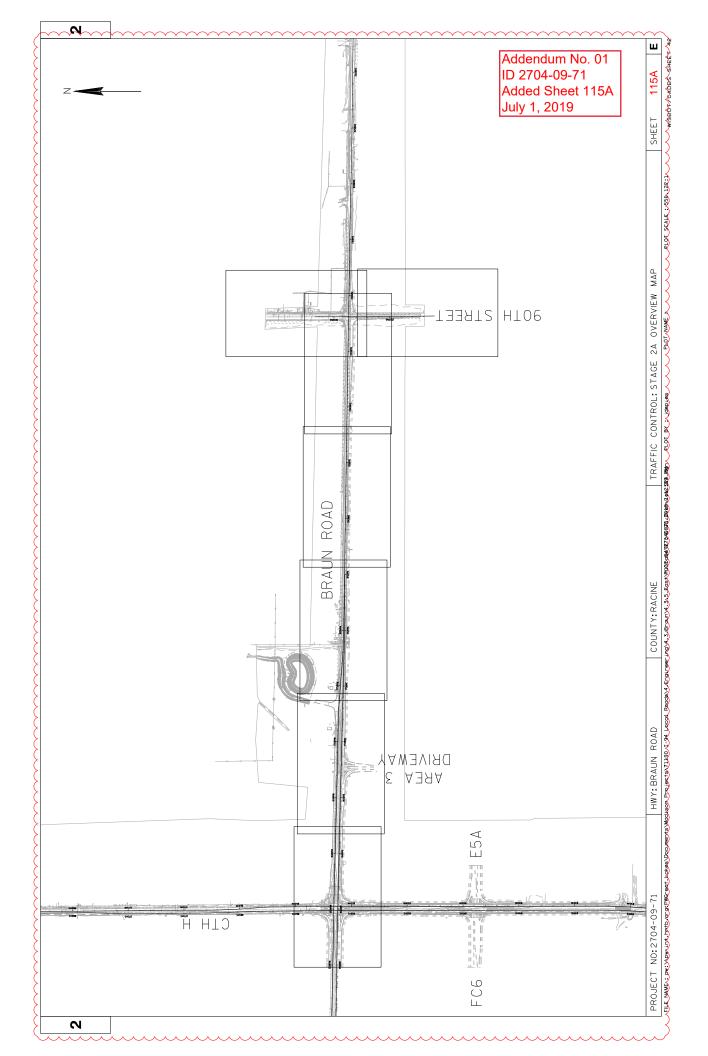


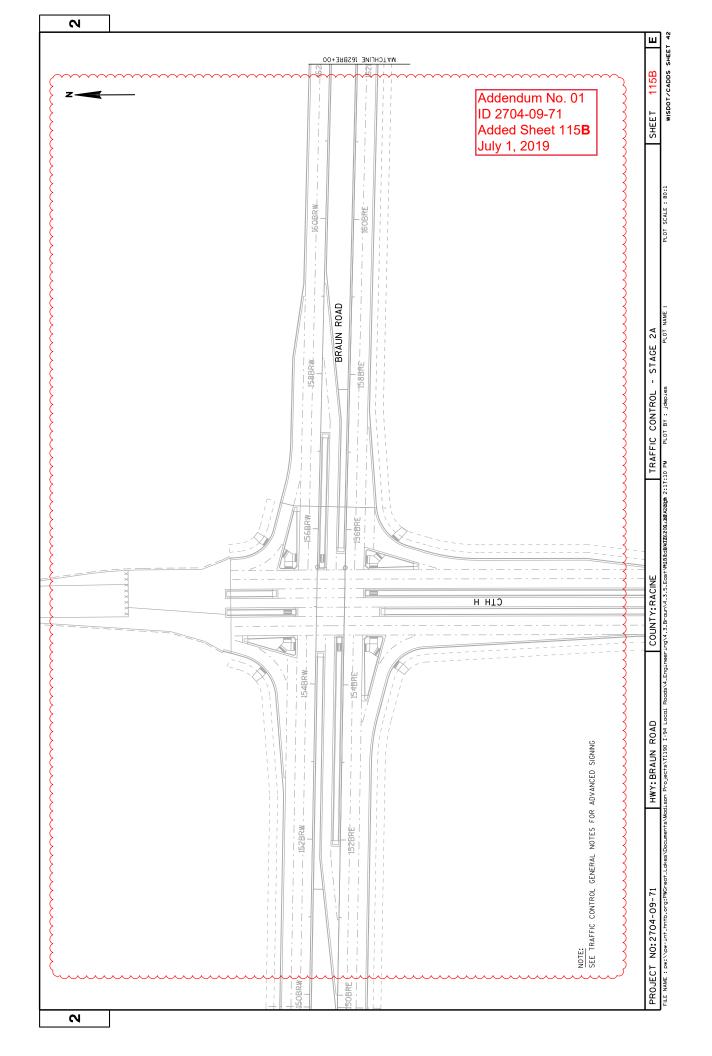


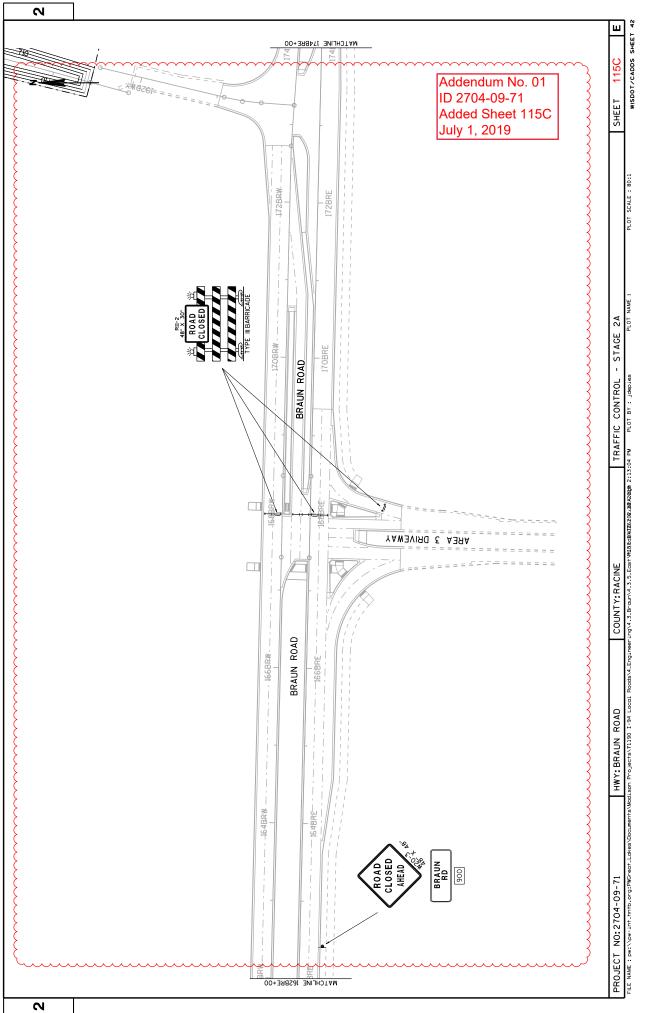


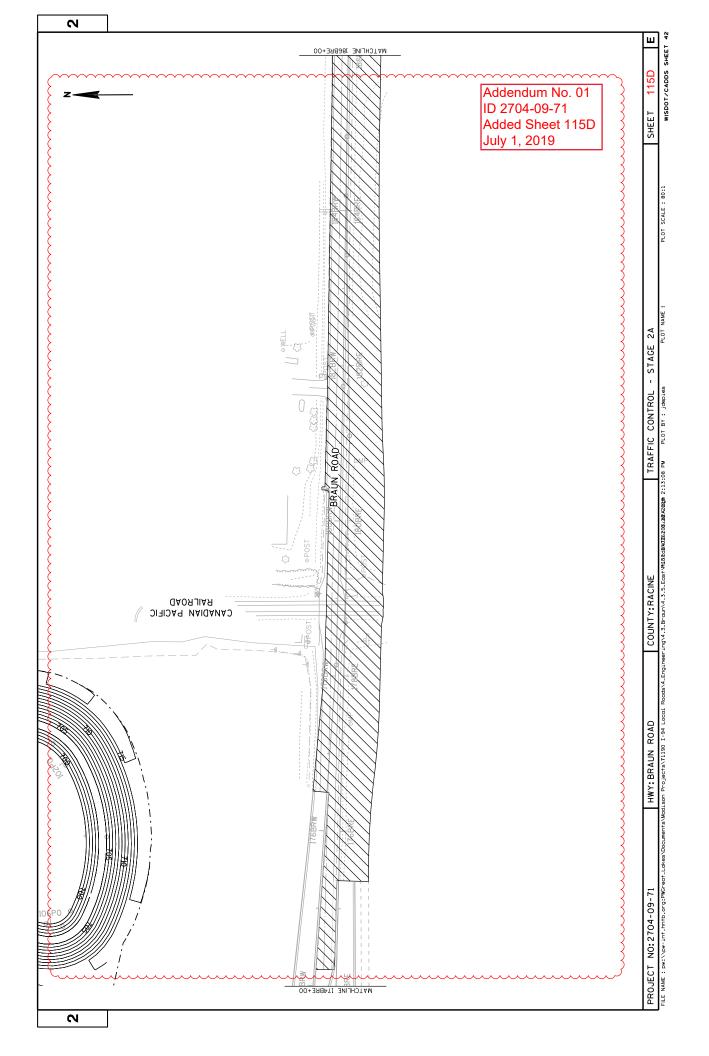


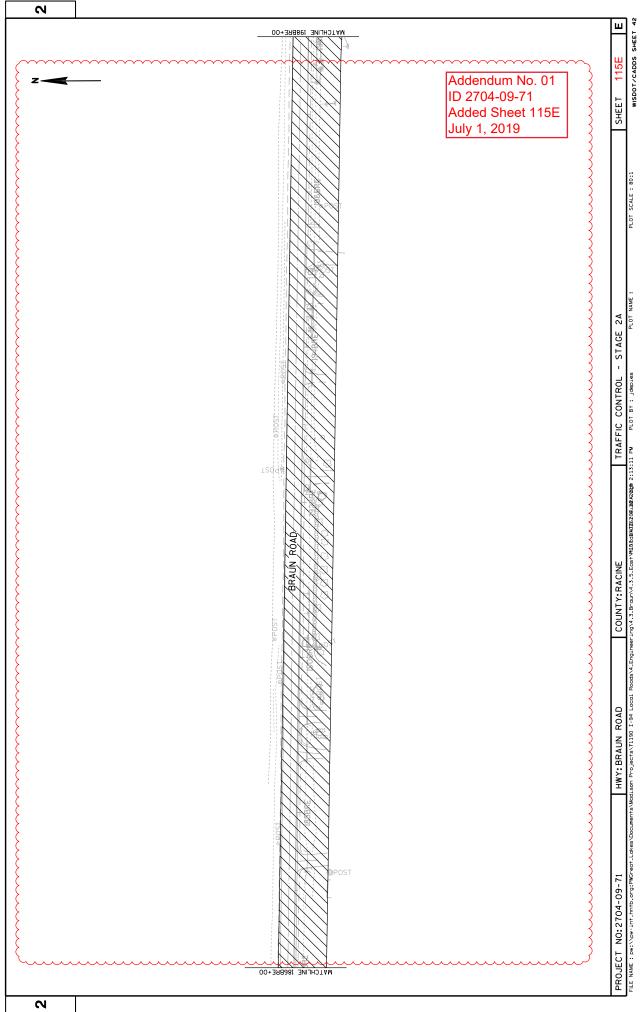


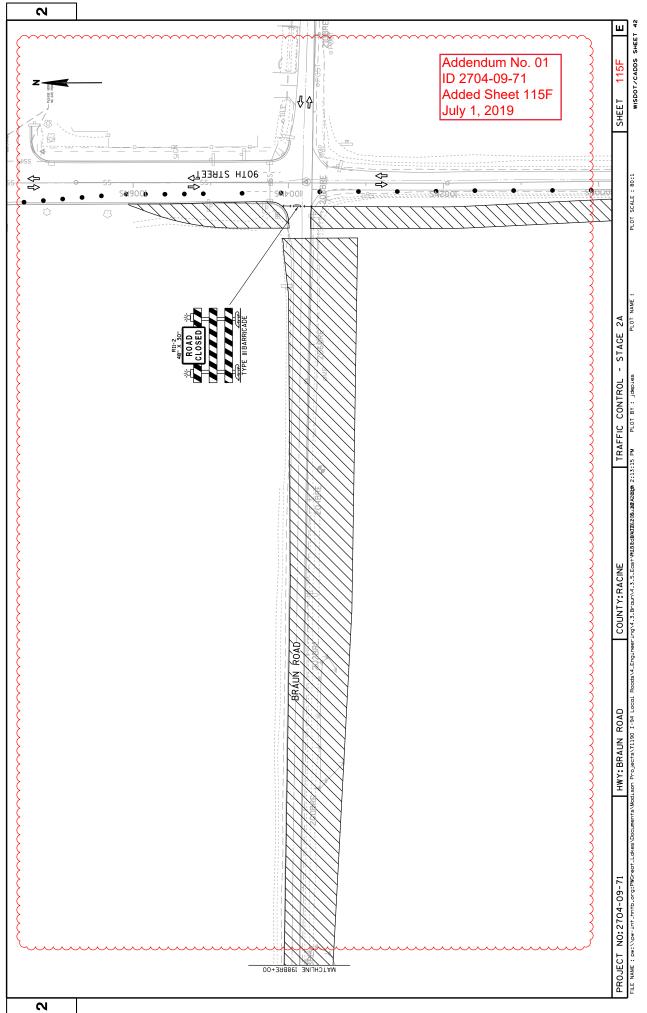


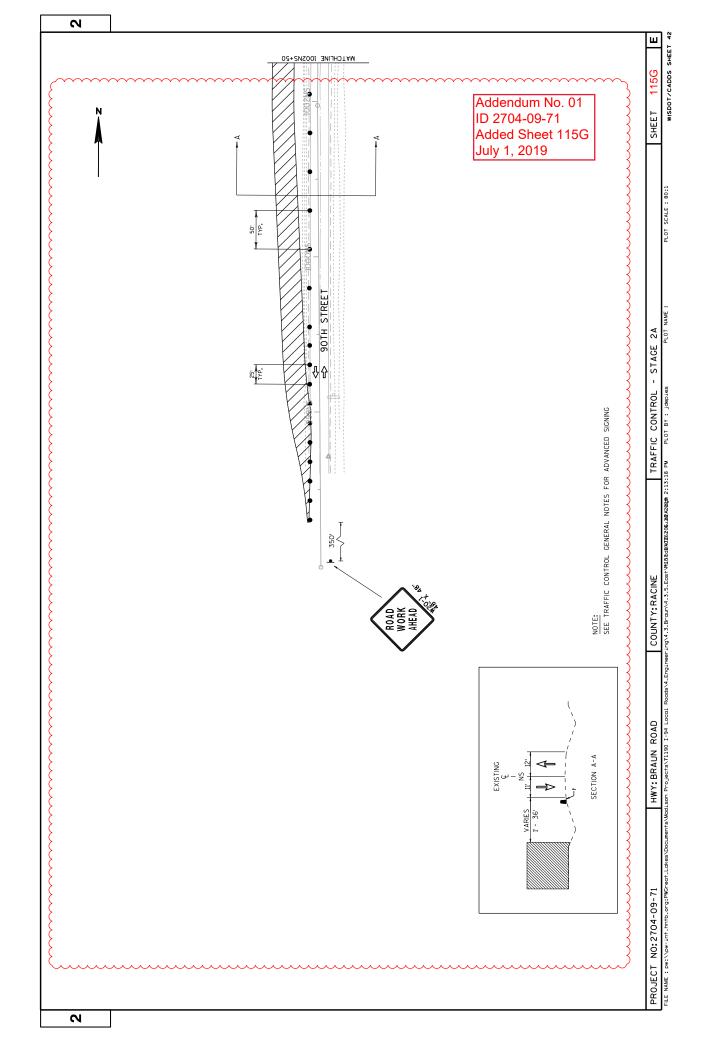


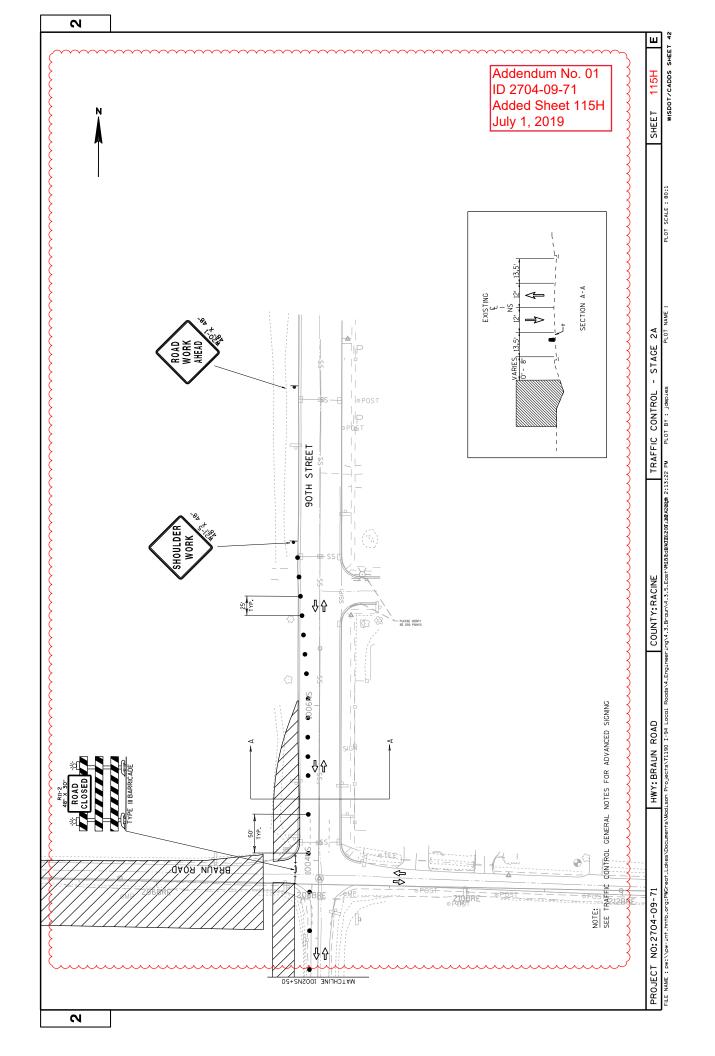


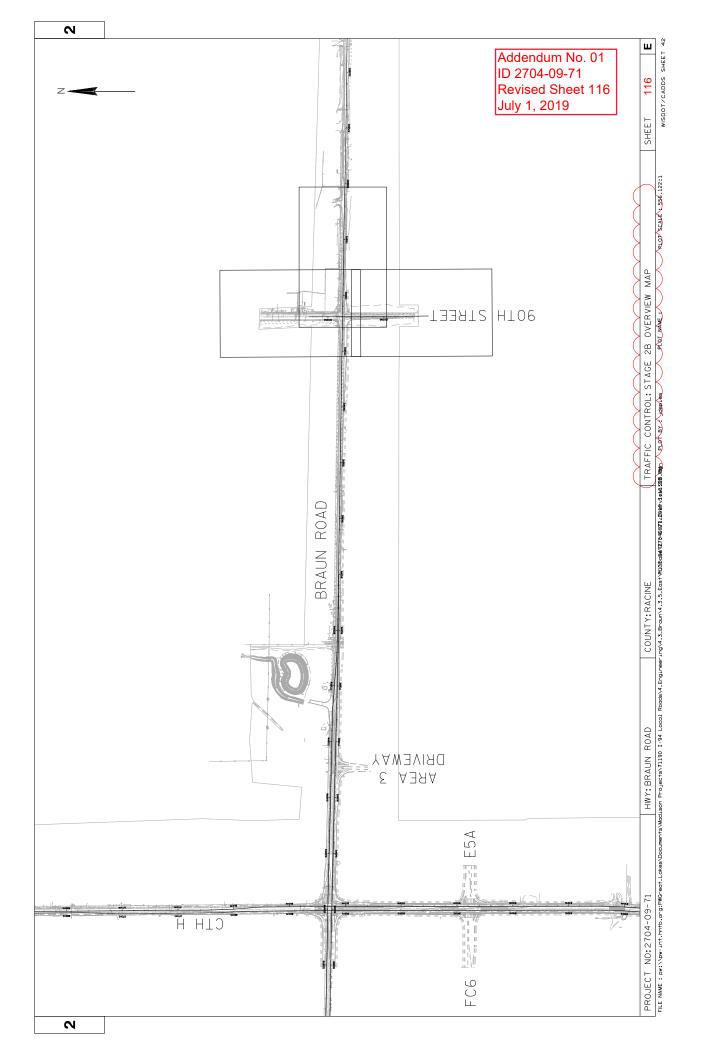


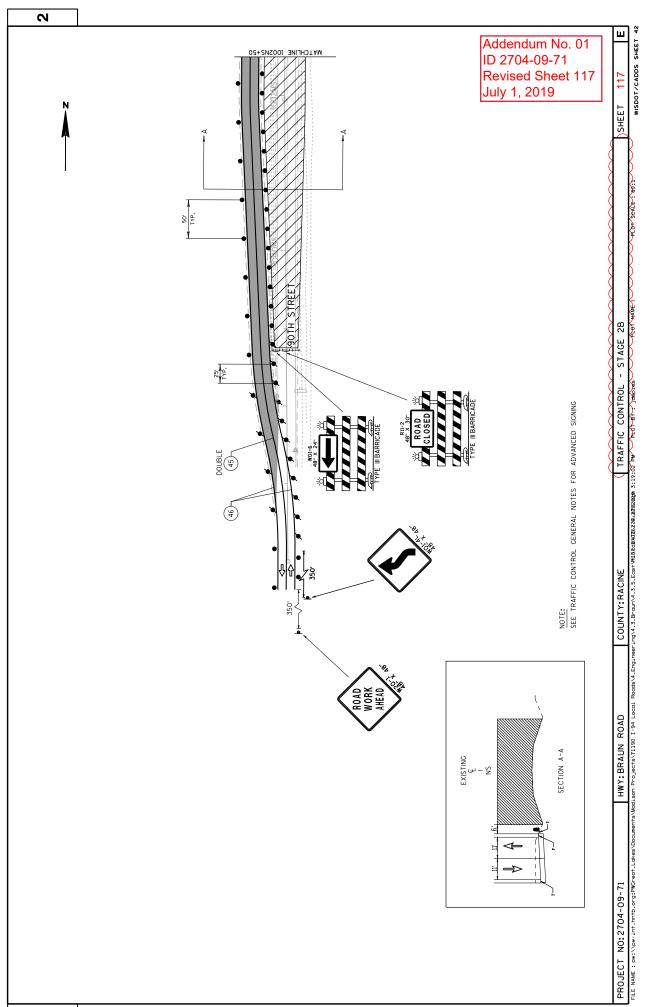


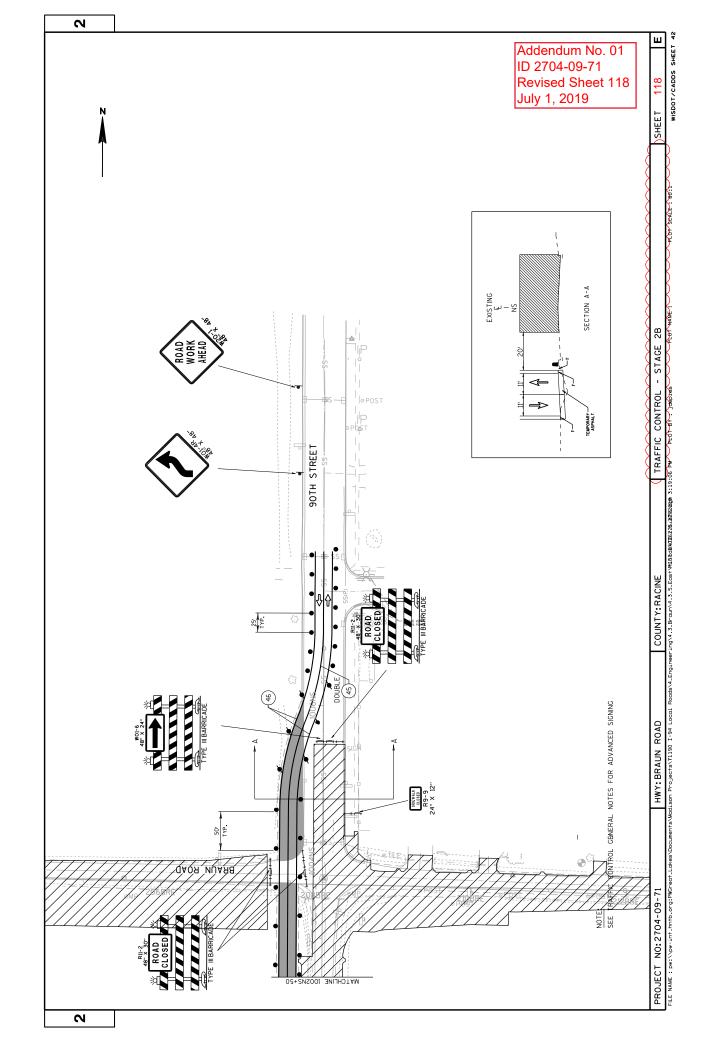


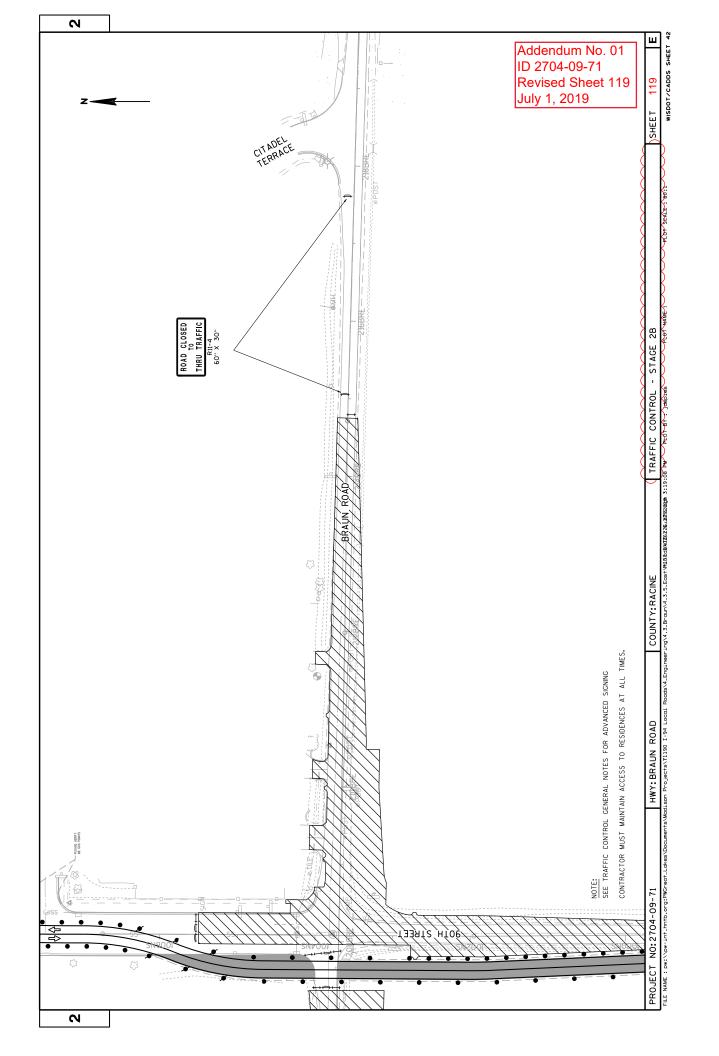


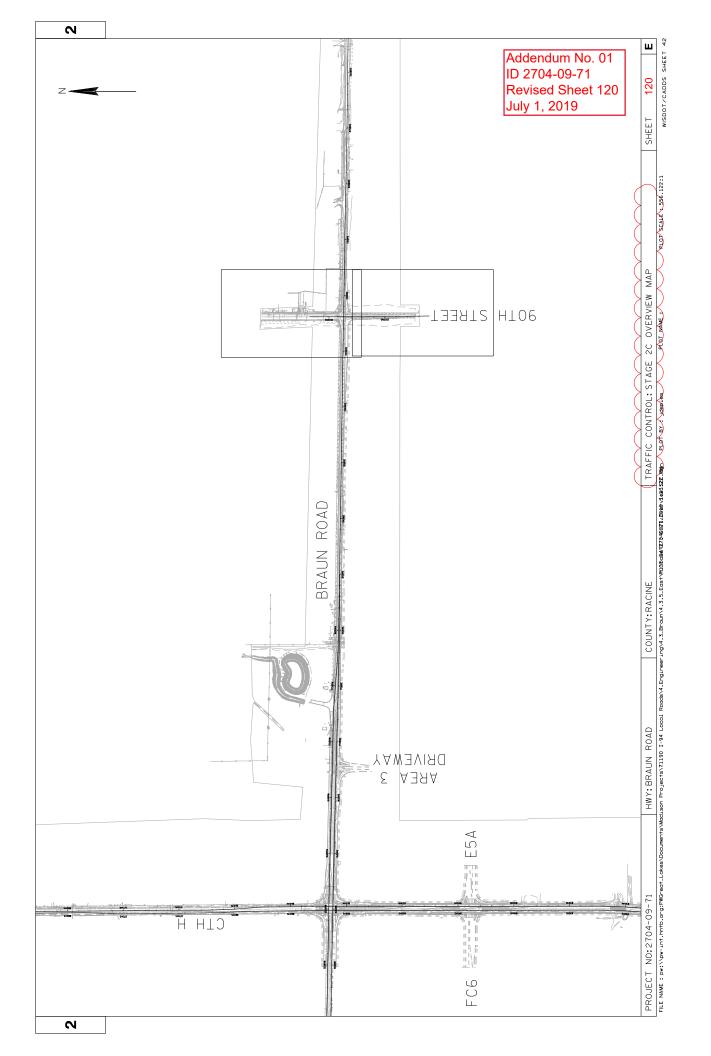


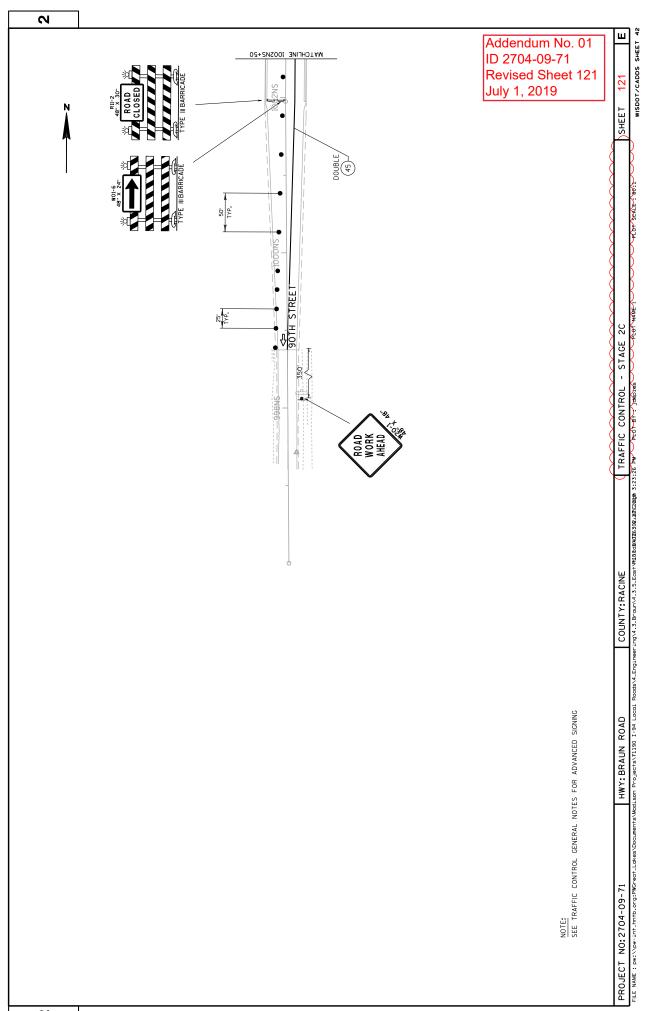


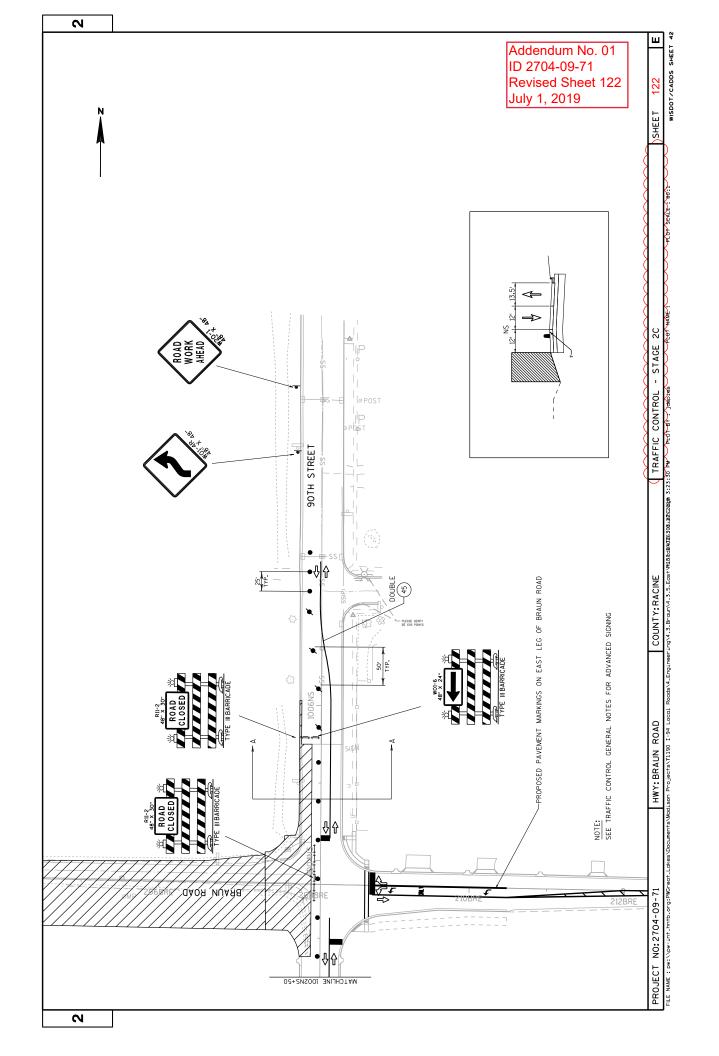




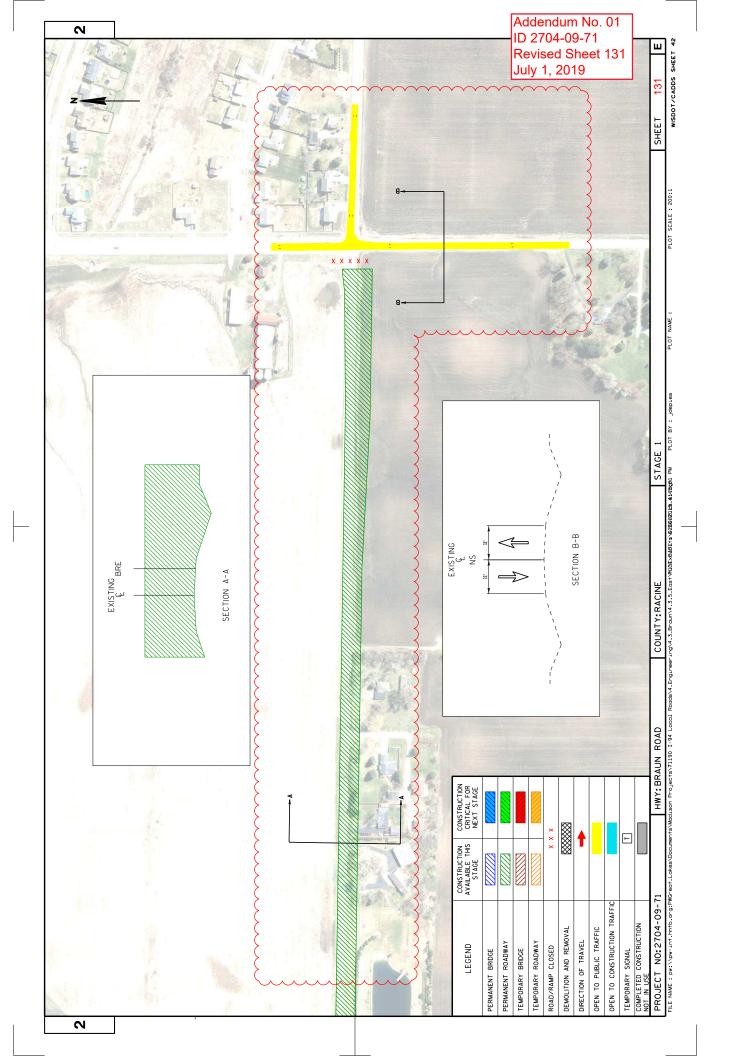


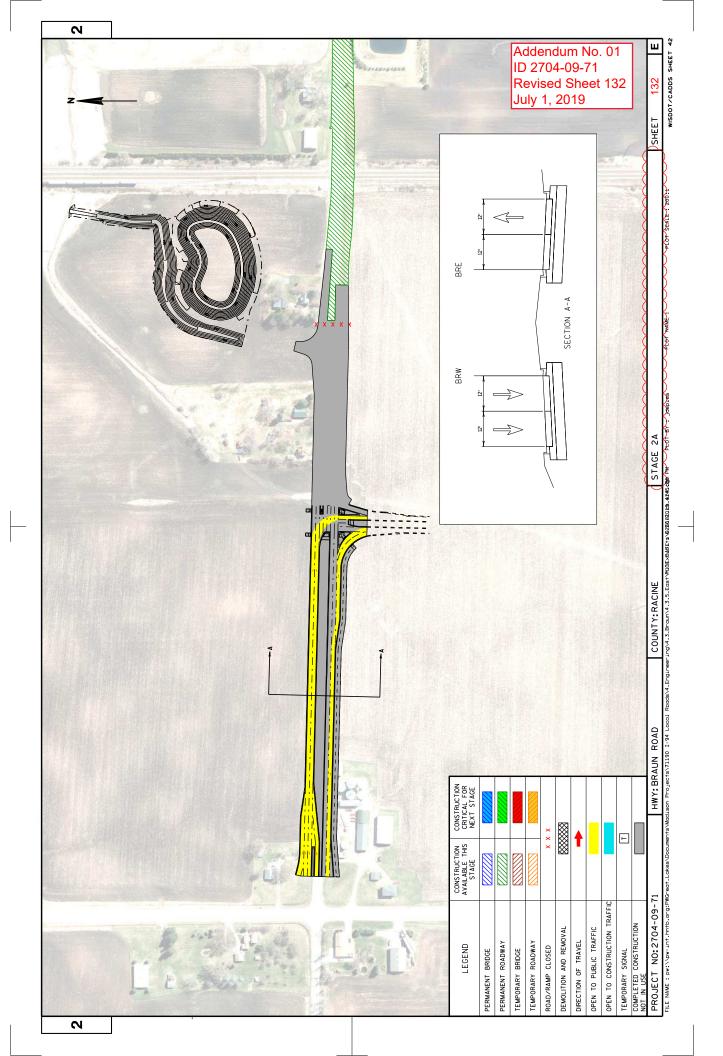


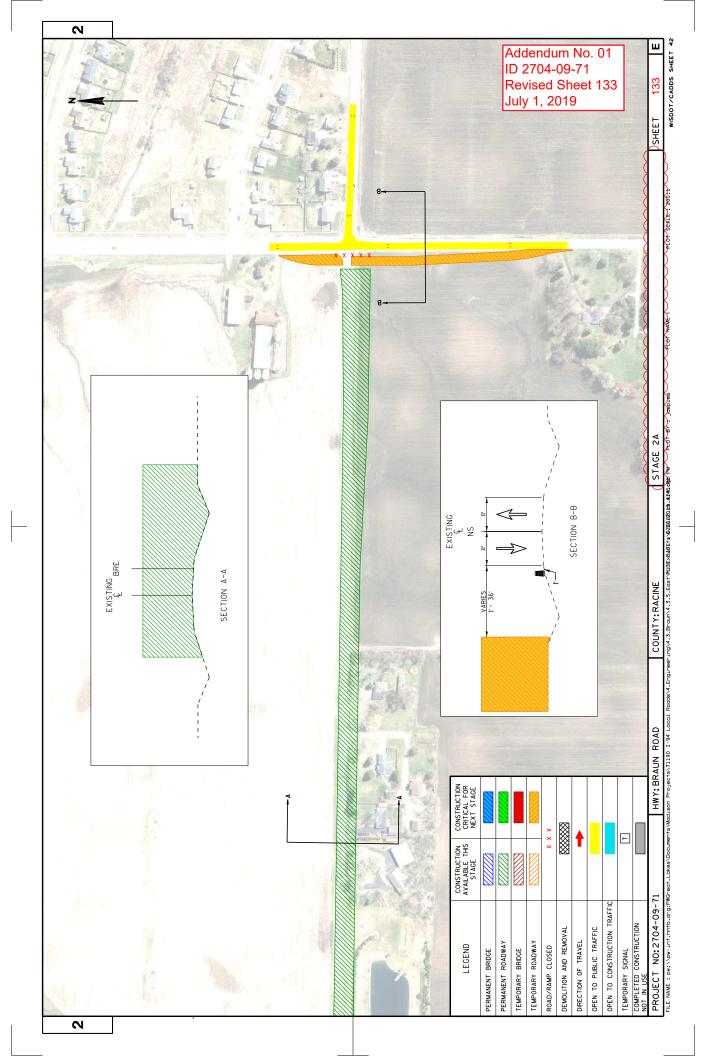


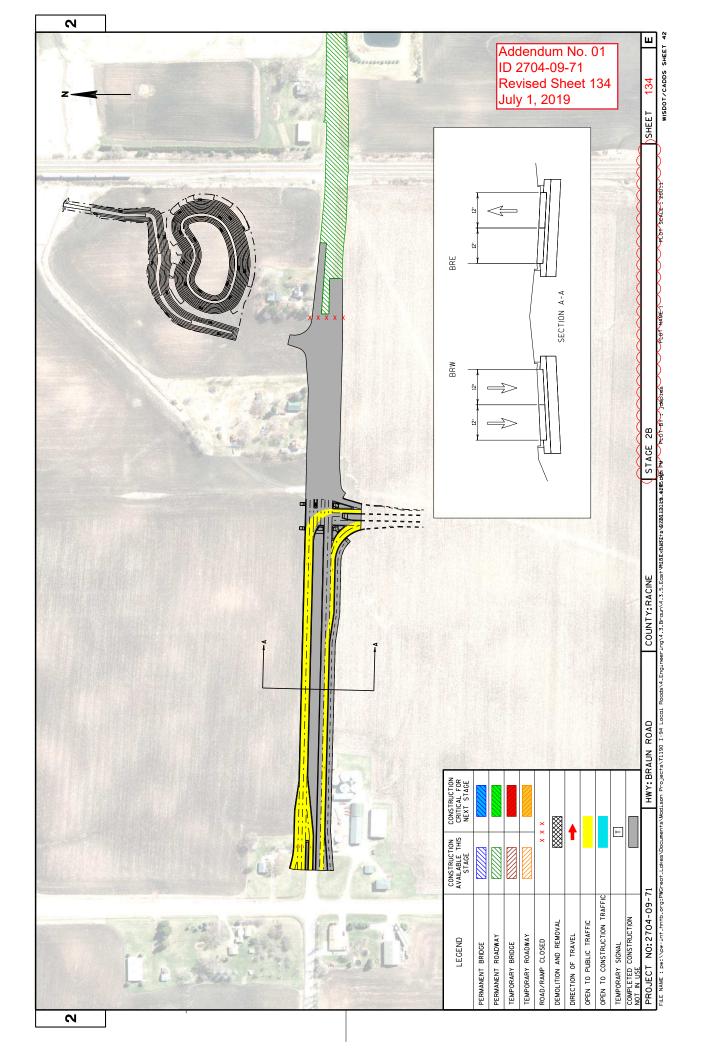


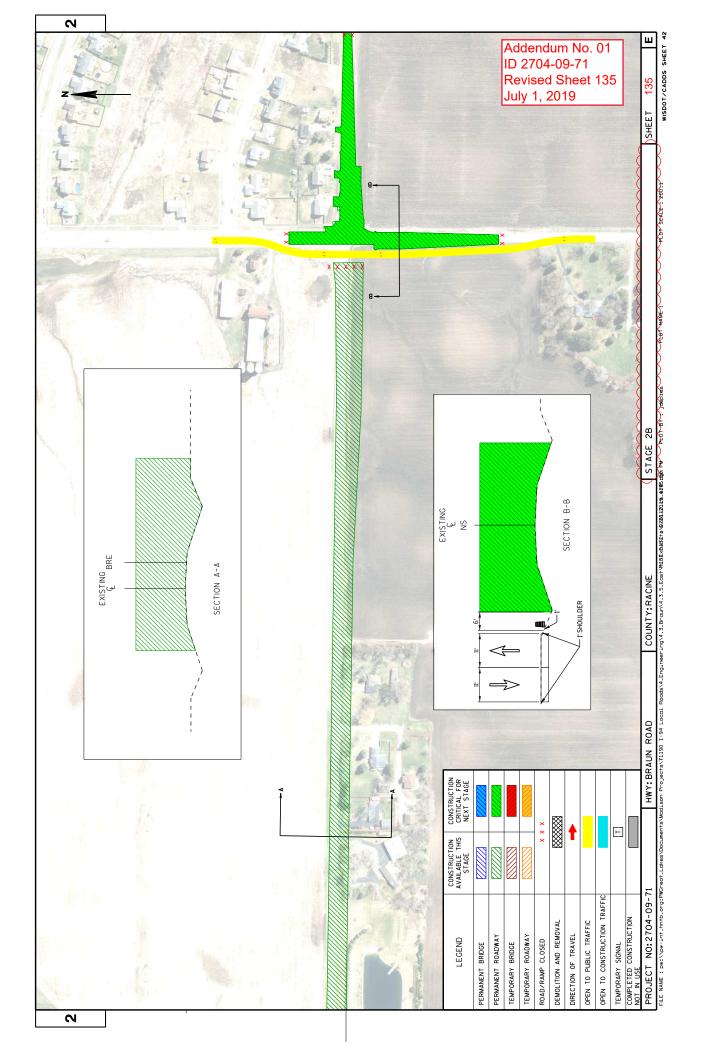


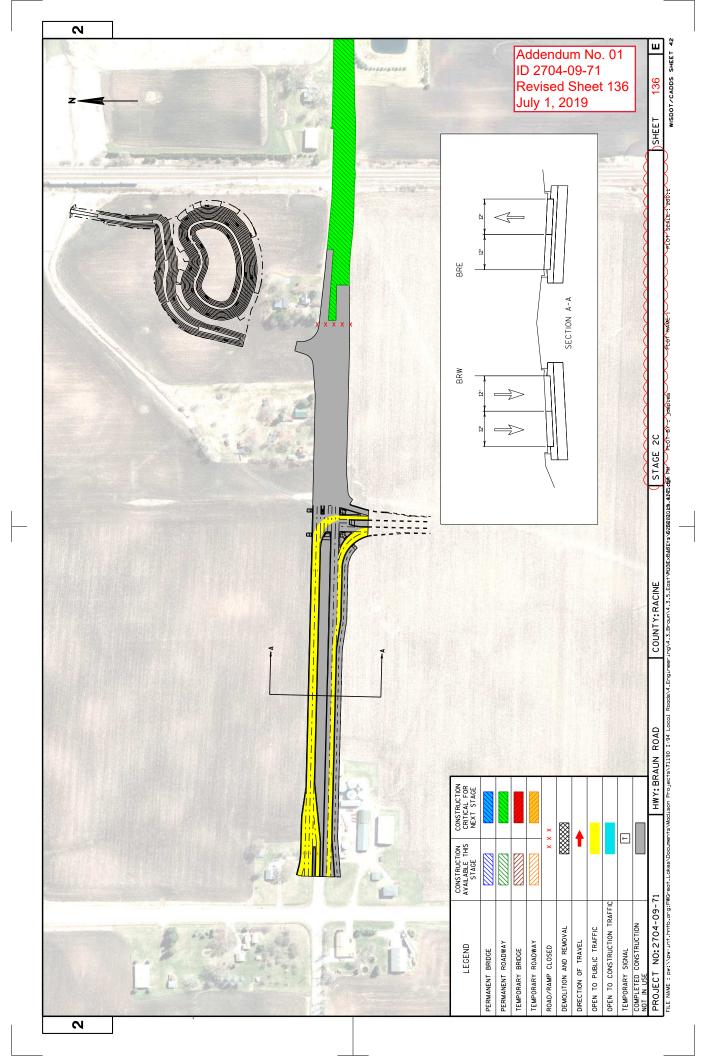


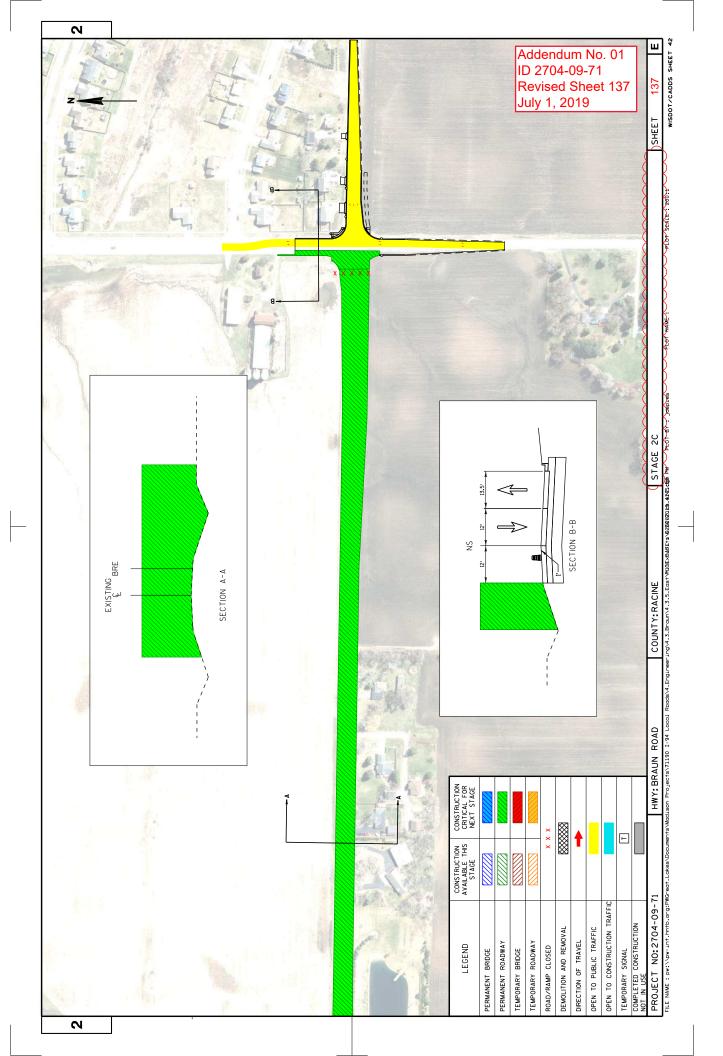


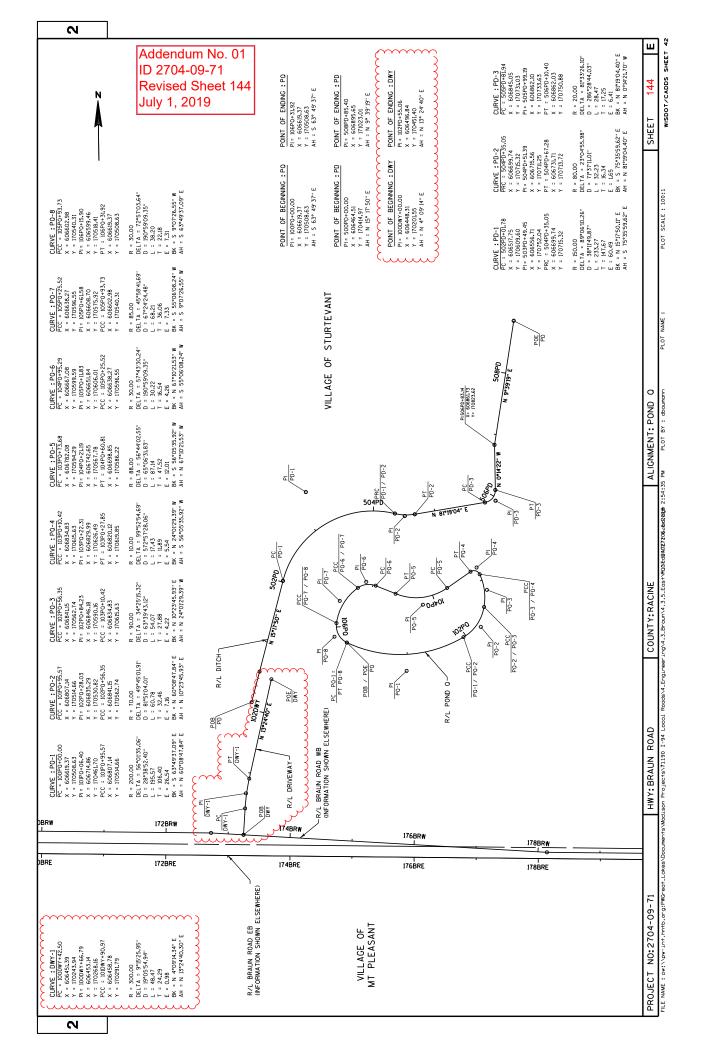


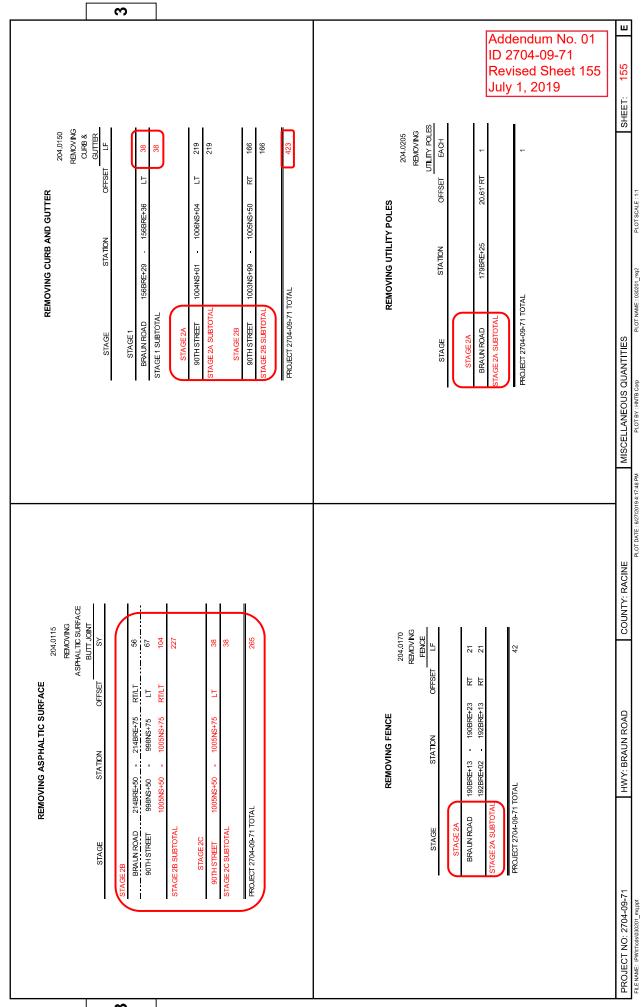















Addendum No. 01
Addendum No. 01 ID 2704-09-71
Revised Sheet 158
July 1, 2019

		305.0110 BASE AGGREGATE	305.0120 BASE AGGREGATE	311.0110	623.0200 DUST CONTROL	624.0100
FROM	OI	JA-INCH	DENSE 1 1/4-NCH	BREAKER	SURFACE	WATER*
7	STATION OFFSET	NOT	NOT	TON	SY	MGAL
156BRE+29 - 169	169BRE+35 RT/LT	:	5,287	11,508	13,024	336
169BRE+35 - 172	172BRE+73 LT		885	1,772	1,994	42
		1	1,480	2,368	2,664	11
172BRE+73 - 176	176BRE+51 LT		948	1,516	1,706	49
		ł	8,600	17,164	19,388	516
	7BRE+38 RT/LT		9,878	17,276	17,525	554
TEMPORARY 90TH STREET 996NS+59 - 1003NS+71 LT	03NS+71 LT	113	1,686	1,779	2,580	72
	06NS+10 LT	18	398	455	909	17
		682	11,962	19,510	20,711	643
STAGE 2B SUBTOTAL						
BRAUN ROAD 208BRE+38 - 210BRE+11 RT/LT		55	2,002	3,329	3,698	108
		73			3,496	
		128	3,954	6,713	7,194	216
STAGE 2C						
- 1002NS+79	1005NS+50 RT/LT	:	583	902	1,073	29
		ı	583	905	1,073	29
		810	25,099	44,289	48,366	1,404
		50	1,261	2,221	2,424	76
PROJECT 2704-09-71 TOTALS		860	26,360	46,510	20,790	1,480
* ADDITIONAL QUANTITIES SHOWN ELSEWHERE						
						•

- STAC				415.0100 / 44	454400		118 0180	416.1010			-
STAC					CONCRETE PAVEMENT	415.4100	CONCRETE	CONCRETE			
- STAC			CONC	CONCRETE PAVEMENT	HICH EARLY STRENGTH	CONCRETE PAVEMENT	DRIVEWAY	SURFACE DRAINS			
STAC	ROADWAY	STATION	OFFSET	SY	*8	SY	SY	CY			
STAC	STACE 1										
STAC	BRAUN ROAD	156BRE+29 - 169BRE+35	RT/LT T	9,600	1 1	9,600					က
	STAGE 1 SUBTOTAL		 -	11,019	1	11,019	ı .)
	STAGE 2A										
	BRAUN ROAD	180BRE+35 180BDE+35	RT T	1 1	1 1	: :	: :				
STAG	STAGE 2A SUBTOTAL	000	ī		1	ŀ	:	- 2			
	STAGE 2B										
	BRAUN ROAD	209BRE+06	LT	ŧ	1	:	ı	1			
		210BRE+98	느	ŧ	ı	ı	ı	-			
		211BRE+92	5!	ł	ı	i	1 8	-			
		209BRE+18 - 209BRE+49	5 5	: :	1 1	: :	S £	: :			
		211BRE+57 211BRE+74	: 5		1 1	1 1	5 2	1 1			
	90TH STREET	1002NS+71	15		,	: 		-			
		1002NS+72	RT		1	1	:	1			
STAC	STAGE 2B SUBTOTAL			:		i	47	5			
	PRO.IECT 2704-09-71 TOTALS			11.019	1	11.019	47	7			
			J								
											Т
CONCRE	CONCRETE PAVEMENT JOINT LAYOUT	NT LAYOUT					DRILL	DRILLED DOWEL BARS			
		CONCRETE PAVEMENT JOINT LAYOUT							416.0620 DRILLED DOWEL BARS	ID Re	Ad
	ROADWAY	S				STATION	OFFSET	ET LOCATION	БАСН	270 vis	der
*	PROJECT 2704-09-71	-				156BRE+29		BRAUN RD	58	04-0	ndu
PROJECT 27(PROJECT 2704-09-71 TOTAL	-				PROJECT 2704-09-71 TOTAL	TOTAL		28	09-71 Sheet 1	m No. 0
					-				_	59	17
PROJECT NO: 2704-09-71	HWY: BRAUN ROAD	AD COUNTY:	NTY: RACINE		\neg	MISCELLANEOUS QUANTITIES			SHEET:	ет: 159	ш

	က						
						Addendum No. 01 ID 2704-09-71 Revised Sheet 160 July 1, 2019	160 E
						July 1, 2019	SHEET:
	495.1000.S	COLD PATCH TON				300 000	
	465.0125 ASPHALTIC	SURFACE TEMPORARY TON		 505 156	59 1 1 1 1 1	1 1 199	
	465.0120 ASPHALTIC SURFACE	DRIVEWAYS AND FIELD BUTRANCES TON			7 7 7 2 2 2 2 2 2 2 2 2 2 2 2 2 2 2 2 2	: : : 2	
	460.6224	HMA PAVEMENT 4MT 58-28 S TON	286	1,643	1,760 375 373 748	3,099	S QUANTITIES
	460.6223	HIMA PAVEMENT 3 MT 58-28 S TON	412 250 662	169 2,373	2,542 542 	190	MISCELLANEOUS QUANTITIES
S	455.0605	TACK COAT GAL	151 91 242	62 866 	198 1 198 197 197 198	70 7.0 1.0 1.0 1.0 1.0 1.0 1.0 1.0 1.0 1.0 1	2
ASPHALT ITEMS	450.4000 HMA COLD	WEATHER PAVING TON	1 1 1			1,300	
¥		OFFSET	RT	RT/LT RT/LT LT LT	R77.L7 L7 L7 R71.L7	5	CINE
		STATION	- 175BRE+37 - 176BRE+51	178BRE+77 207BRE+38 1003NS+72 1006NS+05		- 1005NS+50	COUNTY: RACINE
		IS	169BRE+35 172BRE+73	178BRE+98 178BRE+98 996NS+59 1003NS+99	208BRE+33 209BRE+18 210BRE+10 211BRE+57 998NG+75	10002NS+79	
		ROADWAY	STAGE1 BRAUN ROAD	SINGEZA BRAUN ROAD TEMPORARY 90TH STREET	.	TOTAL	HWY: BRAUN ROAD
			STAGE 1 SUBTOTAL		STAGE 24 SUBTOTAL	STAGE 2C SUBTOTAL MUSTRBUTED PROJECT 2704-09-71 TOTAL	
		ı	, 100		·· 1 1 1 1 1 1 1 1 1 1 1 1 1 1 1 1 1 1		PROJECT NO: 2704-09-71

	_
•	•

			က																										_		_		_		_			Ц
																														ID	2	70)4-	90	9-7			
																															evi ily					et 162	╛	162
																																						O LICIT
608.0318	STORM SEWER	PIPE	REINFORCED	CONCRETE	CLASS	LF			ı	ı	ı	ł	: :	ı :	l !	ł	ı	1	ŀ	ı	ŀ	:	ı	1 1	: :	i	1	ŀ	ı	ı		ı	ı	ı	ŀ	1		
608.0315	STORM SEWER	핊	REINFORCED	CONCRETE	CLASS II	LF			74	ı	ı	۱ 8	30	2 4	<u>.</u> 6	2 GE	26	24	44	26	8	27	ł		: :	ł	:	i	26	8	27	. S.	왕 [/7	1 8	ţ.		
608.0312	STORM SEWER STORM SEWER STORM SEWER	H	REINFORCED	CONCRETE	CLASS II	LF			1	1	:	1	: :	: :	} ;	;	1	:	:	:	;	1	1	1 1		1		:	1	;	:	:	ļ	:	:	:		L
WER PIPE 521.3115		温	CORRUGATED	STEE	15 INCL	LF			ł		ı	1	: :	i :	i i	;	ł		ı	ı	ı	1	ı	1 :		ı	ŧ	ı		1		:	ı	:	:	1		
STORM SEWER PIPE 522.2424 521.3115	CULVERT	뿚	_	CONCRETE	OLASS HE-IV	LF			i	ı	ı	ł	: :	: :	i i	;	ł	:	ŧ	i	i		:	1 1	: :	ı	:	i	ı	1	:	ı	:	:	:	1		L
522,0436	CULVERT	쮼	REINFORCED	CONCRETE	CLASS IV	LF			ı	ı	1	ł	: :	: :	l I	:	ł	:	ı	ı	ı	1	ı	1 1		i	ŧ	ı	ı	ı	:	ı	ı	ŀ	:	1		
522,0424	CULVERT	꾪	REINFORCED	CONCRETE	OLASS IV	LF			i	ı	ı	ł	: :	: :	i i	;	ł	ı	ŧ	i	i		:	1 1	: :	ı	:	i	ı	1	:	ı	:	:	:	1		!!
520.8000	0000		CONCRETE	COLLARS	고 구 구	EACH			-	ŀ	ı	ł	: :	: :	i i	ŀ	ŀ	:	ŀ	i	i	:	:	1 :	: :	ł	1	ı	ŀ	1	:	:	:	:	ŀ	:		
					100	SEQ. F			2.01%	1.94%	1.50%	2.04%	0.47%	0.43%	0.40%	0.56%	0.46%	0.46%	0.45%	0.46%	0.47%	0.44%	1.46%	1.4 <i>f</i> % 2.63%	0.39%	0.39%	0.48%	0.46%	0.46%	0.47%	0.44%	0.45%	0.47%	0.44%	0.37%	0.30%	Ī	_
					חלטם	EEV EEV			728.92	725.38	723.04	730.66	730.62	730.56	730.52	730.30	728.15	728.04	727.84	725.26	725.10	724.98	716.25	713.32	711.40	711.32	710.80	709.72	721.26	721.10	720.98	71/ 18	717.02	716.90	714.29	14.10		
					1	EEV EEV	۲		730.41	728.17		720.04	730.66			730.52	728.27		728.04					716.25			711.32							717.02	714.43			0.00
					Ę	STR		STSTAGE	151	158	159	7 J	1570	157B	157A	157	158B	158A	158	159B	159A	159	164	166	167A	167B	168	170	162B	162A	162	164B	164A	40 2	1667	F001		
					MODI	STR		BRAUN EAST STAGE	SOL	157	158	PS 1.5	1570	157C	157B	157A	158C	158B	158A	159C	159B	159A	162	164 166	167	167A	167B	168	162C	162B	162A	164 1	164B	164A	1660	9001	-	_
			<u>~</u>																																			F C C

																															D Re	27 vi	70. se	4-0 d	m No. 09-71 Sheet 019	SUCCT. 163
633.5200		MARKERS	CULVERT END		EACH			;	:	:	-	1	:	:	1		1	;	1	:	:	1	1	1		:		: :	;		:	1	1	:		
608.2419	STORM SEWER STORM SEWER	RENFORCED		19X30-NCH	LF		1	i	ŀ	ł	1	:	ı	i	1	1	ŀ	ı	ı	:	i	1	:	:	:	ı	ł	l 1	i	1	i	ł	ı	:		
608.0436	STORMSEWER	REINFORCED	CONCRETE	36-NCH	H			i	i	ı	:	i	ŀ	ŀ	1	: :	ŀ	i	i	1	i	i	:	i	:	:	1	: :	i	1	i	ł	ı	:		STITITION
WER PIPE 608.0424	WER.	REINFORCED	CONCRETE	24-NCH	4		:	ı	ı	1		ł	1	ŀ	1		ı	ı	ı	ł	1	1	1	ł	:	1	ł	· •	ı	1	ł	1	1	1		MISCELL ANEOLIS OLIVATITIES
STORM SEWER PIPE 608.0415 608.0424	STORM SEWER	REINFORCED	CONCRETE	15-INCH	Ħ		:	ı	ı	1		ł	1	ŀ	1		ı	ı	ı	ł	1	1	1	ł	:	1	ł	· •	ı	1	ł	1	38	:		I I I I I I I I I I I I I I I I I I I
608.0412	STORM SEWER	REINFORCED	CONCRETE	12-INCH	H		i	ı	ł	i	1	ŀ	ŀ	I	ł		ı	ı	i	i	ł	1	ł	ŀ	1	1	ł	. .	ı	i	ı	1	ı	ı		
608.0336	STORM SEWER	RENFORCED	CONCRETE	36-INCH	F		i	ı	ł	i	1	ŀ	ŀ	I	ł		ı	ı	i	i	ł	1	ł	ŀ	1	1	ł	. .	ı	i	ı	1	ı	ı		LAC
608.0324	STORM SEWER	REINFORCED	CONCRETE	24-INCH	H			144	156	190	ł	i	ŀ	ŀ	1	: :	ŀ	i	i	1	199	199	70	18	23	109	736	: :	i	1	i	ł	ı	:		THE PACINE
				SLOPE			2.01%	1.94%	1.50%	2.04%	0.47%	0.40%	0.43%	0.40%	0.56%	0.46%	0.45%	0.46%	0.47%	0.44%	1.46%	1.47%	2.63%	0.39%	0.39%	0.48%	0.46%	0.47%	0.44%	0.45%	0.47%	0.44%	0.37%	0.38%		
				DISCH	B.EV		728.92	725.38	723.04	719.16	730.66	730.62	730.56	730.52	730.30	728.04	727.84	725.26	725.10	724.98	716.25	713.32	711.48	711.41	711.32	710.80	724.76	721.10	720.98	717.18	717.02	716.90	714.29	714.16		2
				N.E.	ELEV		/30.41	728.17	725.38	723.04	730.80	730.66	730.62	730.56	730.52	728.15	728.04	725.38	725.26	725.10	719.16	716.25	713.32	711.48	711.41	711.32	724.20	721.26	721.10	717.32	717.18	717.02	714.43	714.29		Q N 1
				5		FAST STAC	15/	158	159	162	157D	157C	157B	157A	15/	158A	158	159B	159A	159	164	166	167	167A	167B	168	170	162A	162	164B	164A	164	166B	166A		
				FROM	STR	BRAIIN	PIOS	157	158	159	157E	157D	157C	157B	15/A	158B	158A	159C	159B	159A	162	164	166	167	167A	167B	168	162B	162A	164C	164B	164A	166C	166B		
																																				DDO 15CT NO: 3204 00 24

	C	n																							_									T
																									II F	D 2 Rev	27 /is	04 ed	-09)-7 ne	o. 11 et		4	
608.0318 STORM SEWER PIPE	RENFORCED CONCRETE	18-INCH		i	ı	: :		ı	:	! !		i	1	1 1		: I	1	i		ŀ	: :	i	:	i	:	! !	:		ŀ	:	: :		ı	
608.0312 608.0315 608.0318 STORM SEWER STORM SEWER STORM SEWER PIPE PIPE PIPE	REINFORCED CONCRETE	15-INCH	27	28	54	32	33	27	6 4	9 4	8	23	10	27	: :	ı ı	ŀ	ı	26	9 7	± 0	27	47	12	ł	ı ı	ı	1	ı	ı	: :		1135	
608.0312 STORM SEWER PIPE	RENFORCED CONCRETE	12-INCH	i :	:	:	: :	:	İ	:	: :	1	:	:	: :	: :	: :	:	:	:	:	: :	:	:	i	:	: :	;		:	:	: :	: :	:	
STORM SEWER PIPE 522.2424 521.3115 CULVERT CULVERT PIPE PIPE	CORRUGATED STEEL	15-INCH	; :	i	ı	1 1		ł	:	: :	:	ı	•	1 :	: :	: :	i	i	;	i	: I	į	:	:	ł	: :	i		i	:	: :	: :	ı	
STORM SE 522.2424 CULVERT PIPE	RENFORCED CONCRETE	24X38-NCH	i !	i		1 1		:	:	1 1	ı	ı	:	:	: :	! !	163	i	:	:	: :	i	:	:	!	: :	:	:	:	:	: :	: :	163	
522.0436 CULVERT	RENFORCED CONCRETE	36-NCH	i !	ı	ı	: :	1	ı	ı	1 1	:	ı	ı	: :	1	i i		183)	ı	1	i	:	ı	ł	ı ı	ŀ		ı	:	: :		183	
522.0424 CULVERT PIPE	RENFORCED CONCRETE	24-NCH	i ł	ı	ı	: :	:	ı	ı	1 1	:	ı	ı	: :	1	: :	ŧ	i	:	ı	1	i	:	ı	ł	ı ı	i		ı	ı	: :		ı	
520.8000	CONCRETE	A P	:	i	:	1 1	:	:	:	! !	:	:	:	: :	: :	: :	i	:	:	:		:	:	:	ł	: :	;	:	,	:	: :	: :		
			0.33%	0.47%	0.46%	0.34%	0.33%	0.33%	0.42%	0.42%	0.37%	0.43%	0.30%	0.44%	0.35%	%ZC:D	944	0.52%	0.46%	0.40%	0.40%	0.41%	0.47%	0.33%	0.37%	0.43%	0.38%	0.39%	0.30%	0.30%	0.27%	0.32%	STAGE 1 SUBTOTALS	
			714 16 714 07			712.59 712.47				712.48 712.28				712.12 712.00	1		712.85 711.59			713.75 713.71			- 1		00.007 00.007		_	708.96 708.19			704.40 704.30			
			166 7			167F				168D	168C 7			168			EW2 7			170C				172A				EW26 7		Ų	172H	,		
			166A	167L	167M	1673	167F	167D	167E	167C 168E	168D	168C	168B	168A 176	123	170	EW1	EW3	170E	170D	1708	170A	172C	1728	7271 7271	176B	176A	172H	174	172F	172G FW4	EW15		

21	21	708.72 0.38% 21	708.80 708.72 0.38% 21
	21	705.50 0.37%	2 706.50 0.37%
	21 21 21 21 21 21 21 21 21 21 21 21 21 2	713.61 0.40% 713.50 0.41% 712.45 0.47% 712.41 0.33% 708.50 0.37% 708.72 0.38% 21 708.63 0.43% 21 708.19 0.39% 704.92 0.30% 704.92 0.30% 704.92 0.30% 704.92 0.30% 704.92 0.30% 704.92 0.30% 704.92 0.30% 704.92 0.30% 704.92 0.30% 704.92 0.30% 704.92 0.30% 704.92 0.30% 704.92 0.30% 704.93 0.30% 704.94 0.89% 704.95 0.30% 704.95 0.30% 704.96 0.30% 704.97 0	7 712.45 0.40% 7 712.45 0.47% 7 712.45 0.47% 7 712.41 0.33% 7 712.41 0.33% 7 712.41 0.33% 7 708.73 0.43% 21 7 708.73 0.43% 21 7 708.73 0.43% 7 708.73 0.43% 7 708.73 0.30% 7 704.30 0.27% 7 704.30 0.27% 8 704.42 0.30% 7 704.30 0.27% 8 704.42 0.20% 7 704.51 0.80% 8 704.42 0.20% 8 704.43 0.30% 8 704.45 0.20% 8 704.45 0.20% 7 704.51 0.80% 8 704.45 0.20%
- 1 : : : : : : :	0.43%	713.71 0.409, 713.65 0.439, 713.61 0.409, 713.50 0.419, 712.41 0.339, 708.59 0.339, 708.59 0.339, 704.52 0.309, 704.53 0.309, 70	713.71 0.40% 1713.65 0.43% 7712.45 0.47% 7712.45 0.47% 7712.41 0.33% 7708.63 0.43% 7708.63 0.43% 7708.19 0.33% 7708.19 0.33% 7708.10 0.32% 7708.10 0.32% 7708.10 0.32% 7708.10 0.32%

						Paid GEWIED DIDE	2010 02///			
			520,8000	522.0424	522.0436	522.2424	521.3115	608.0312	608.0315	608.0318
				CULVERT	CULVERT	CULVERT		STORM SEWER STORM SEWER STORM SEWER	STORM SEWER :	STORM SEWER
			CONCRETE	REINFORCED	RENFORCED	Д	CORRUGATED	RENFORCED	REINFORCED	REINFORCED
				CONCRETE	CONCRETE		STEL	CONCRETE	CONCRETE	CONCRETE
			FOR PIPE	CLASS IV	CLASS IV	CLASS HE-IV	5	CLASS	CLASS	CLASS
FROM TO INLET	DISCH	SLOPE		24-NCH	36-NCH	24X38-NCH	15-INCH	12-INCH	15-INCH	18-INCH
SIR	2		FACH	щ	Щ	щ	щ	Щ	щ	щ
FASTSTAGE				i	i	i	i	i	i	i
770F 178 740 75	710.66	0.41%		:			:		22	
1784	710.60	0.40%	:	;	:	:	;	i	1 4	:
178B	710.56	0.40%	1 1				: :		5 5	: :
90/	00:017	0.40%	!	:	ŀ	ŀ	:	ł	2 :	:
178C	710.51	0.36%	:	ŀ	ı	ı	i	ł	4	:
178D	209.68	0.36%		:				1	:	
178D 176C 709.68	708.80	0.41%	ı	ı	i	i	;	ı	ı	;
EW6 180 709.96	709.21	1.06%	1	ł	ı	ŀ	i	ŀ	ł	:
180 EW7 709.21	709.03	0.47%	;	;	ı	ı	;	ı	;	ł
178D	710.43	0.40%	1	;	ı	ı	;	ı	15	;
187	703 66	0.55%	ł	ļ	ļ	ł	;	ł	<u></u> !	;
101	00:00	0.00%	!	:	:	•	:	•	:	
EW8	703.52	0.48%	ı	ı	ı	ı	;	ı	ı	:
199 EW10 696.72	696.54	0.49%	:	i	ł	ł	;	ı	37	:
206 EW12 695.63	695.49	0.48%	:	÷	ł	ł	i	ı	÷	;
	691.51	1,80%	:	i	ł	ł	;	ı	i	:
208C	691.38	0.75%	;	;	ı	ı	;	ı	;	;
208C	691.38	5 69%		:	:	:	:	:	:	
2004		0.00.0	1					ł	: :	
	STAGE ZA SUBTUTALS	JBIOIALS	:	:	I	ı	:	I	5	:
BRAIN EAST STAGE 2B										
	000	2000		30						
EW14	692.42	0.30%		90	:	:	:	ı	:	;
210A	691.86	0.35%	1	ł	ł	ł	1	į	ł	ŧ
EW25	691.75	0.39%	1	ł	ł	ł	1	į	ł	ŧ
EW20 P102 692.30	692.10	1.67%	-	ŀ	ı	ı	;	ŀ	ŀ	:
EW22 EW21 692.62	692.48	0.31%	1	:	1	1	45	1	:	:
EW24 EW23 692.87	692.77	0.29%	1	ł	ı	ŀ	35	ŀ	ł	:
1005 1004C 691.81	691.69	0.43%	1	ł	ı	ŀ	i	ŀ	ł	:
1005A 1005B 691.23	691.14	0.33%	1	ł	ı	ŀ	i	27	ł	:
1004A 1005B 691.02	890.58	0.43%	ı	i	i	i	ł	ł	i	102
P100 1005B 691.18	691.14	0.33%				-	:	12		:
	STAGE 2B SUBTOTALS	JBTOTALS	-	99	ł	ł	80	39	ł	102
ASTSTAGE										
1005C	691.23	0.36%	1	ı	ı	1	:	25	ı	į
Ы00	691.18	0.33%	_	ł	ŀ	ŀ	i	15	ł	:
EW13 P101 692.66		0.29%	_	14	i	i	;	:	:	:
	STAGE 2C SUBTOTALS	BTOTALS	2	14	ı	ı	;	40	ł	:
BRA	BRAUN EAST ROAD TOTALS	DTOTALS	4	80	183	163	80	79	1,248	102
PROJECT NO: 2704-09-71 HWY: BRAUN ROAD	ROAD		COUNTY: RACINE	RACINE		MISCE	MISCELLANEOUS QUANTITIES	QUANIIIES		
				i i					*******	

MARKERS CULVERT BND EACH	RS I I I I I I I I I I I I I I I I I I I	OND H			_											I					1								1				I F	D :	270 vis)4.	-0! S	9-7 he		167		SHEET: 167 PLOT SCALE: 11	
MI SEWEN	H			CLASS HE-IV	19X30-NCH	LF EACH		1	:	:	:	1	1	1	:	1	1	1		:		73			-	1	:	1		7	: :			- 2			1	-	-	73 10			
								•	·	·				•			•			• •								·			•	. •					•				1	PLOT NAME: 030201_mq7	
			_	CLASSIV		LF		i	1	1	:	1	;	i	•	:	:			ŧ	:	! !			1	1	ł	i		•	:	l I		i			:	1 1	1	516			
TATO MODE	SICKMSEWE	HPE	KEINFORCE	CLASSIV	24-INCH	LF	1	:	1		:	ı	71	38	: ;	09	59	:	1 1	51	:	249			1	ı	1	ı	:		:	l i	:	ı			:	1 1	1	439		MISCELLANEOUS QUANTITIES	
DIAM COTO	S I ORM SEWEN	PPE		CONCRETE CLASS IV	15-INCH	LF	:	÷	:	ı	:	1	:	i	;	:	:	:	:	:	:	: :			:	1	1	i	:	:	:	: :	:	ı			ı	: :	ł	54		MISCELLAI	
GIAGO MOCTO GINGO MOCTO GINGO MOCTO GINGO MOCTO GINGO MOCTO GINGO MOCTO	S I ORM SEWER	PIPE	KEINFORCED	CONCRETE CLASS IV	12-INCH	LF	:	:	:		:	1	:	:	:	:	:	1 (58	:	: 8	61				20	28	12	:	1 8	97	: :	ı	88			ı	: :	1	149		PLOT DATE : 6/27/2019 9:06:33 AM	
008.0330 TOPA CTANTO	ORM SEWER	PPE	KEINFORCEU	CLASS	36-INCH	LF	:	:	:	:	:		:	:	:	:	:	:	:	:	:	: :			:		:	:	:	:	:	: :	;	:			ł	: :	:	0			
3 GI/VU3/VU0013				CLASS	24-INCH	LF	:	:	;	:	22	217	:	:	:	:	:	;	;	:	:	239			:	:	1	:	:	1	:	: :	;	:			1	: :	1	2,011		COUNTY: RACINE	
5	n			SLOPE			0.41%	0.40%	0.40%	0.36%	0.36%	0.41%	1.06%	0.47%	0.40%	0.55%	0.48%	0.49%	0.48%	1.80%	0.75%	J.US.//			0.30%	0.35%	0.39%	1.67%	0.31%	0.29%	0.45%	0.43%	0.33%	UBTOTALS			0.36%	0.33%	JBTOTALS	D TOTALS		100	
			0				710.66	710.60	710.56	710.51	709.68	708.80	709.21	709.03	710.43	703.66	703.52	696.54	695.49	691.51	691.38	STAGE 2A SUBTOTALS			692.42	691.86	691.75	692.10	692.48	692.77	60.1.09	690.58	691,14	STAGE 2B SUBTOTALS			691.23	691.18 692.62	STAGE 2C SUBTOTALS	BRAUN EAST ROAD TOTALS			
			ļ			GF 2A	740.5	710.66	710.60	710.56	709.76	709.68	96.607	709.21	710.49	703.99	703.66	696.72	695.63	692.43	697.93		ſ	E 2B	692.62	691.93	691.86	692.30	692.62	692.87	091.01	691.02	691,18		۲	EZC	691.32	691.23		BRAL		N ROAD	
			Ç	S S		STA	8	178A	178B	178C	178D	176C	180	EW7	178D	187	EW8	EW10	EW12	208A	2080	7007		BRAUN EAST STAGE 2B	EW14	210A	EW25	P102	EW21	EW23	10040	1005B	1005B			BRAUN EAST STAGE 2C	1005C	2 2				HWY: BRAUN ROAD	
			Č	A ST		BRAUNFAST	4705	178	178A	178B	178C	178D	EW6	180	178G	EW9	187	199	506	EW18	208A	2		BRAUNE	FIOT	210	210A	EW20	EW22	EW24	1005	1004A	P100			BRAUNE	1005D	1005C	i			HW	
																																										PROJECT NO: 2704-09-71 FILE NAME: NPWITIGS030201 mq.ppt	

Idendum No. 01 2704-097-71	Addendum No. 01 (1) (2704-09-71) (271-09-11) (271-09-7	SHEET: 168	8	PLOT SCALE: 1:1	ES PLOT NAME: 030201_mq8	MISCELLANEOUS QUANTITIES PLOT BY: HNTB Corp	٦,	TY: RACINE PLOT DATE : 6/27/2019 9:06:33 AA	COUNTY:	N ROAD	HWY: BRAUN ROAD			PROJECT NO: 2704-09-71 FILE NAME: \(\begin{array}{c} \text{PRULT NAME: \(\begin{array}{c} \text{PRULT NAME: \(\beta\)} \end{array}\)
Column C	Addendum No. 01 ID 2704-09-71 Revised Sheet 168 July 1, 2019 Fig. 1	,	-									Ī		
	Addendum No. 0.1 ID 2704-09-71 Revised Sheet 168 July 1, 2019 Cont.	:	:	i	:	ı	ţ	i	ı	3.1	712.59	717.00	59.1' RT	166BRE+88.96
Comment Comm	Addendum No. 01 ID 2704-09-71 Revised Sheet 168 July 1, 2019 R	i	:	ı	i	ı	i	ı	ı	3.9	712.47	717.75	27.1' RT	167BRE+02.70
	Addendum No. 0.1 ID 2704-09-71 Revised Sheet 168 July 1, 2019 SSSEITNEIS STANDES WEEKEN SSSEITNEIS S	-	1	ı	i	i	i	ı	i	4.5	712.36	718.20	1.5' LT	166BRE+88.49
	Addendum No. 0.1 ID 2704-09-71 Revised Sheet 168 July 1, 2019 Fig. 1, 2	ı	:	ı	i	i	i	ı	i	3.1	713.78	718.22	1.5' LT	166BRE+69.02
	Addendum No. 0.1 ID 2704-09-71 Revised Sheet 168 July 1. 2016 18 1 1 1 1 1 1 1 1 1 1 1 1 1 1 1 1 1	-	:	ı	i	ı	i	ı	ı	5.3	712.25	718.91	34.4'LT	166BRE+87.68
Comparison Com	Addendum No. 01 ID 2704-09-71 Revised Sheet 168 July 1, 2019 Fig. 12 Fi	ı	:	ı	:			:	•	3.1	714.51	718.92	35.5' LT	166BRE+68.21
	Addendum No. 0.1 ID 2704-09-71 Revised Sheet 168 July 1, 2019 Fig. 10	-	:	ı	ı	ı	i	ı	į	5.8	711.32	718.45	61.5' LT	167BRE+09.00
	Additional part Par	-	:	1	ı	į	ł	i	į	5.7	711.41	718.42	61.5' LT	166BRE+86.00
Section Sect	Additional part Par	-	:	ı	ï	ī	i	ı	i	5.6	711.48	718.44	61.5' LT	166BRE+67.55
	Addicional Mon. 01 IID 52.04-03-511 Revised Sheet 1893 Milk 1894 Faculti Revised Sheet 1893 Milk 1894 Faculti Revised Sheet 1893 Milk 1894 Faculti Revised Sheet 1894 1894 Faculti Revise	1		1	ı	ı	I	ı	ı	2.2	714.43	717.99	37.0 RT	166BRE+00.18
Column C	Additional many 100	:	:	ł	:	:	:	:	:	3.1	714.29	718.72	1.0' LT	165BRE+99.25
Companies Comp	Addendum No. 01 ID 2704-09-71 Revised Sheet 168 July 1, 2019 Company Co	ı	1	ı	ı	:	I	ı	:	3.8	714.16	719.32	35.0' LT	165BRE+98.41
	Addendum No. 01 10 2704-09-71 Revised Sheet 168 July 1, 2019 Revised Sheet 168 Rev	-	1	ı	i	ı	i	:	ı	4.2	713.32	718.83	61.5' LT	165BRE+97.77
STATE STAT	Addendum No. 0 1 10 2704-09-71 Revised Sheet 168 July 1, 2019 198 198 198 198 198 198 198 198 198 1	•	1	ı	ı		ł	i		3.2	717.32	721.82	29.8' RT	164BRE+00.99
Companies Comp	Additional	ı	1	1	1	ı	1	1	i	3.9	717.18	722.40	1.0'LT	164BRE+00.23
Standardium No. 01 2704-09-71 2704-09-	Addendum No. 0.1 ID 2704-09-71 Revised Sheet 188 July 1, 2019 Control of C		:	:	:	:	1	:	:	4.1	717.02	122.41	35.0.	163BRE+99.40
STATION 178	Addendum No. 0.1 ID 2704-09-71 Revised Sheet 1688 July 1, 2019 Revised Sheet 1888 J	-	:	ı	i	ī	i	:	i	4.3	716.25	721.93	61.5' LT	163BRE+98.75
School S	Addendum No. 01 ID 2704-09-71 Revised Sheet 168 July 1, 20019 Re		1	1	ı	ı	ı	ı	ı	3.2	721.38	7.25.88	25 U KI	162BRE+02.08
STORM STOR	Addendum No. 0.1 ID 2704-09-71 Revised Sheet 168 July 1, 2019 10 10 10 10 10 10 10	ı	:	ı	ı	ı	ı			ກ (ກໍ່ (721.26	/26.3/	1.00°L1	162BRE+01.45
STORIUS STATUS	Addendum No. 01 102704-09-71 Revised Sheet 168 July 1, 2019 Revised Sheet 16	ı	:	ı	ı	ı	ı		ı	4.0	721.10	/26.39	35.0°L1	162BRE+00.61
STORM STORM Page	Addendum No. 0.1 ID 2704-09-71 Revised Sheet 168 July 1, 2019 Color Color	_	:	1	:	:	:	:	:	5.4	7.19.16	08.627	17 010	101BRE+99.90
STORM SEVERE STRUCTURES STORM SEVERE STO	STORM SEW/RE STRUCTURES SCRUTOR	1 -	1	ł	I	1	1	1	1	3.0	725.38	729.67	25.0°LT	160BRE+12.24
SIGNAL FIRE TRANSPORTING SCALUES SCALU	Strong Figure F	:	:	ŀ	:	i	:	:	i	3.6	725.26	700.75	1.0.1	160BRE+11.61
STICKALSEWICK STRUCTURES Structure S	The control of the	ı	;	1	ı	1	ı	:		3.7	725.10	730.18	35.0°L1	160BRE+10.77
STORM SEWER STRUCTURES SCALU12	STORM SEWER STRUCTURES SCR.102	τ-	1	ı	ŀ	:	ŀ	:	:	5.3	723.04	729.69	61.5' LT	160BRE+10.12
STORM SEWER STRUCTURES SECURITY SECURI	STORM FOR THE PROPERTY STORY STO		:	1	:	:	1	:		3.2	728.27	732.77	25.0' RT	158BRE+56.77
STORM SEWERSTRUCTREES SOLUTION SOLUTIO	Public P	i	:	ı	i	:	i	:	:	3.8	728.15	733.26	1.0'LT	158BRE+56.13
STORM SEWER STRUCTURES SOLUTION SOLUTI	String Pack	ı	:	ı	:	i	i	ı	i	3.7	728.04	733.09	25.4° LT	158BRE+55.54
STATION FT BLD MWHOLES STATION STA	STORM SENVER SIEUCTIVES SCO.1028 SCO.1	-	:	ı	ŀ	:	:	:	:	5.9	725.38	732.65	69.1'LI	158BRE+54.46
STORM SEWER SIRUCIURES Statuto	STORM SEWER STRUCTURES Statuto	ı	:	ı	:	i	i	ı	i	3.2	730.80	735.30	29.0' RT	157BRE+12.64
STORMASEWER STRUCTURES SEC.1024 SEC.10	STORM SERVER STRUCTURES STORM SERVER STR		:	:	:	:	:	:	:	3.9	730.66	735.87	1.0'LT	157BRE+11.90
STATUS IN THE STATE OF STATUS	STORM SEWER STRUCTIJRES S20,1012 S20,1013 S20,1014 S20,1	ı	:	ı	i	ī	i	:	i	3.5	730.62	735.49	11.0.LT	157BRE+11.66
STORM SEWER STRUCTURES S20,1012 S20,10	STORM SEWER STRUCTURES S20,1015 S20,1	ı	1	ı	ı	ı	ł	ı	•	3.8	730.56	735.74	25.0' LT	157BRE+11.32
STORM SEWER STRUCTURES S20,1072 S20,10	STATION FI REA WHEN DEPTH EACH	ı	;	1	ı	1	ı	:		1.4	730.52	/35.90	35.0 L1	15/BKE+11.0/
S20.1012 S20.1015 S20.1015 S20.1016 S20.1016 S20.1016 S20.1017 S20.2824 G11.2004 G11.2005 G11.2004 G11.2005 G11.2004 G11.2005 G11.2004 G11.2005 G11.2004 G11.2005 G11	STORM SEWER STRUCTURES S20,1012 S20,10	-	1	ł	ı	ı	I	ı	I	5.8	728.17	/35.26	/3.5'LI	15/BRE+10.18
STORM SEWER STRUCTURES S20.1012 S20.1015 S20.1012 S20.10	SZO,1012 SZO,1012 SZO,1014 SZO,1016 SZO,1014 SZO,1016 SZO,1017 RENCY PRENCY PRE									(0	i	STAGE 1
Control	11-60-00-101-00-00-00-00-00-00-00-00-00-00-0													
STORM SEWER STRUCTURES S20.1012	SEC.1012 SEC.1012 SEC.1024 SEC.1034	БАСН	EACH	EACH	EACH	БАСН	EACH	EACH	EACH	DEPTH	INVERT	BEV	E	STATION
STORM SEWER STRUCTURES S20.1012	STORM SEWER STRUCTURES S20,1012 S20,1024 S20,1036 S21,1012 S22,2624 611,2004 611,20		4-FT DIAMETE	24X38-INCH	15"	36"	24"	15"	12"	STR	LOWEST	RIM	OFFSET	
STORM SEWER STRUCTURES STORM SEWER STRUCTURES SE0.1012 STORM SEWER STRUCTURES SE0.1024 SE0.	STORM SEWER STRUCTURES STORM SEWER STRUCTURES SEO.1015 SEO.1024 SEO.1012 STORM SEWER STRUCTURES SEO.1014 SEO.1015 SEO.1024 SEO.1016 SEO.1016 SEO.1017 SEO.1017 SEO.1017 SEO.1018 SEO.			FOR CULVERT PIPE RCC	FOR CULVERT PIPE STEEL	SCP FOR CULVERT PIPE RCCP	FOR CULVERT PIPE RC	FOR CULVERT PIPE RCCP	-OR CULVERT PIPE RCC	ļ	!	i		
210RM SEWER STRUCTURES S20,1024 611,2004 611,2005 520,1028	SZO.1016 520.1024 SZO.1028 SZO.1028 SZO.1028 SZO.1028 SZO.1028 SZO.1038 SZO.1028 SZO.1038 SZO			APRON ENDWALLS	APRON ENDWALLS	S APRON ENDWALLS	APRON ENDWALLS	APRON ENDWALLS	APRON ENDWALLS					
2704-09-71 evised Sheet 168 ly 1, 2019	Revised Sheet 168 July 1, 2019	611.2005	611.2004	522.2624 A DRONI ENDWALLS	521.1012 ADDON ENDWALLS		520.1024 A DRONI ENIMALLS	520.1015 A DECON ENDWALLS	520.1012 A DECON ENDAME I S					
2704-09-71 evised Sheet 168 ly 1, 2019	ID 2704-09-71 Revised Sheet 168 July 1, 2019													
2704-09-71 evised Sheet 168 ly 1, 2019	ID 2704-09-71 Revised Sheet 168 July 1, 2019				<u>TURES</u>	STORM SEWER STRUC								
2704-09-71 evised Sheet 168	ID 2704-09-71 Revised Sheet 168													
2704-09-71 evised Sheet 16	ID 2704-09-71 Revised Sheet 16	8												
2704-09-71 evised Sheet 1	ID 2704-09-71 Revised Sheet 1													
2704-09-71 evised Sheet	ID 2704-09-71 Revised Sheet													
2704-09-7 evised She	ID 2704-09-7 Revised She	' 1												
2704-09 evised Sl	ID 2704-09 Revised SI	9-7 <i>°</i> nee												
2704- evised	ID 2704- Revised	09 Sh												
270 evise	ID 270 Revise	(
2 ev	ID 2 Rev	4- ed												
D Re	II F	704- ised												

No	m	du	en	lde	٩d	- TZ																						_									_		_	~			L				
-7°	9	4-(ed	70	2	D	h																																									
		20																																													
																									Ī						Ī																
	ł	:	ł	ł	ļ		:		ł	ļ	:		1		ı	ł	į	!	1	1	ł	Ì	ł	ı	:		:	ł	1	1	:	ł	:	1	ł	l	1		COMMENTS								
 	ŀ		1	1	:		:	-	1	:			1	-	i	1	1	•	1	ı	ı	;	1	:	:		i	1	1	:		ı	i	ł	:	ł	1		EACH	TYPEMS		COVERS	NET	611.0642	244 0642		
	-	, ,	:	_				:	:	:	1		1	:	1	:	:	ł	:	1	ł		:	ŀ	:		į	ł	1	;	ł	:	į	ł	ł	!	1		EACH	S		"		ກ			
ı ı	:	1	ı	ı	ı		1	i	ı	:	:		1	i	ı	ı	:	ŀ	:	ı	1	1	ı	:	:		;	1	1	:	:	:	;	-	-	1	1		EACH	>		COVERS	NE	_		JRES	JRES
- :	: •	-	-	:	-	- ~	-	1	_	-	-		-	1	-	-	_		-	-	-	_	_	τ-	_ .		•	_	_	~	-		-	:	:	-	-		EACH	TYPEH		COVERS	LI N	611.0624	644 0634	וטטצופצי	SIORM SEWER SIRUCIORES
	:	:	:	:	1			:	:	:			1	:	1	:	:	ŀ	:	1	ł	1	:	ł	:			ł	1	:	ł	:		1	:	1	1		EACH	TYPEC	5 5	COVERS	ME	611.0612	611 0612	ORIVI SEWE	ORIVI SEVVE
: :	:	:	:	:	:		:	:	•	:	:		1	:	ı	•	:	:	:	ł	1	:	•	:	:		i	1	ł	:	:	:	i	1	ŀ	1	1		EACH	TYPE J-S			MANHOLE	611.0535	611 0525	ō	히
· •	:	:	:	:	:		:	:	1	:			1	:	1	1	:	:	:	i	ł	1	1	:	1		٠	i	1	:	1	:	٠	:	1	ı	1		EACH	2 GRATE		MEDIAN	NLETS		644 2002		
: :	:	:	:	:	:	-	1	1	-	:	-		1	1	:	-	-		-	:	-	-	-	:	-	- •	-	-	:	-	-	- ,	-	-	-	!	1		EACH	``		NETS		611.3230	644 2020		
- 1	: -	-	:	:	1			:		:	:		1	:	1		:	!	:	1	I	1		:	:		:	1	1	:	:	:	:	1	1	l	1		EACH	4-FT DIAMETER	INCE S	NETS		611.3004	644 2004		
 	ŀ	1	ł	ł	ŀ		:		i	:	:		1		ı	i	ı	:	i	1	ł	:	i	i	:		i	ł	ı	ŧ	:	ł	i	+	i	ł	1		EACH	7-FT DIAMETER	WANTOLES 1	MANHOLES		611.2007	644 2007		
- 4	 	3.1	2.8	5.7	9.0	1 4	2.2	3.1	3.8	4.2	3.2		3.9	4.1	4.3	3.2	3.8	0. i	4.0	5.4	3.0	3.6	3.7	5.3	3.2	2 (œ	3.7	5.9	3.2	3.9	0.0	5	3.8	4.	0.0	5.8		DEPTH	STR	Ę						
712.36	710.70	714.51	711.32	711.41	/11.48	74 40	714.43	714.29	714.16	713.32	/1/.32	747 99	717.18	717.02	716.25	721.38	721.26	01:12/	721.10	719.16	725.38	725.26	725.10	723.04	128.21	728.72	728 15	728.04	725.38	730.80	/30.66	730.02	730.62	730.56	730.52	1707	728.17		INVERT	LOWEST	H G LI W C						
718.20	10.91	718.92	718.45	718.42	/18.44	27.07	717.99	718.72	719.32	718.83	78.12/	70100	722.40	722.41	721.93	725.88	726.37	60.027	726.39	725.90	729.67	730.16	730.18	729.69	132.11	02.007	733 26	733.09	732.65	735.30	/35.8/	100,40	735 49	735.74	735.98	133.20	735.26		E.EV	<u>R</u>	Ē						
1.5.LT	1 t. t.	35.5' LT	61.5′ LT	61.5′ LT	17.CL9	5 E	37.0' RT	1.0' LT	35.0' LT	61.5' LT	29.8 KI	TO 10 00	1.0'LT	35.0' LT	61.5' LT	25.0' RT	1.00'LT	0.00	35.0'LT	61.5' LT	25.0' LT	1.0'LT	35.0' LT	61.5' LT	Z3.0 KI	1 2	1 0' I T	25.4' LT	69.1'LT	29.0' RT	1.0'LI	1 5	11 0' I T	25.0' LT	35.0'LT	2.0	73.5' LT		ᇤ	OFFSET	1						
166BRE+88.49	100DKE+07.00	166BRE+68.21	167BRE+09.00	166BRE+86.00	166BRE+67.55	166001.67.67	166BRE+00.18	165BRE+99.25	165BRE+98.41	165BRE+97.77	164BKE+00.99	164000-00	164BRE+00.23	163BRE+99.40	163BRE+98.75	162BRE+02.08	162BRE+01.45	102BRE-00.01	162BRE+00.61	161BRE+99.96	160BRE+12.24	160BRE+11.61	160BRE+10.77	160BRE+10.12	138BKE+30.77	130DIA: 30.13	158BBE+56 13	158BRE+55.54	158BRE+54.46	157BRE+12.64	15/BRE+11.90	137 BRE-11.00	157BRF+11 66	157BRE+11.32	157BRE+11.07	S/DIATED S	157BRE+10.13	STAGE 1	STATION								
		167C ,						166B	166A				164B	164A	164	162C				162	159C	159B	159A			,	•	158A	158	157E	l			157B		ı		BRAUN EASTS	NUMBER	STRUCTURE							

		က																								ID Re	27 vi	7 04	1-0 d 8)9 Sh	No. 01 -71 neet 170	
	611.2005	MANHOLES 5-FT DIAMETER	EACH	ŀ	:	_	ŀ	:	ŀ		ı	:		_	i		ł	:	; -	· -		1	1 -	-		-		l, .	-		71	
		MANHOLES 4-FT DIAMETER	EACH	ł	:	ł	:	: :	1	1	1	ı	: :	1	:	:	:	:	: :	;	:	ł	:	Ì	: :	:	:	:	:	:	1	
	522.2624 APRON BNDWALLS	FUR CULVERI ME RCCP 24X38-INCH	БАСН	į	į	į	i	: 1	i	ŧ	←	τ-	1 1	i	į	1	i	i	1 1	i	i	ļ	i	ı	: 1	ı	i	į	:	:	8	
URES		FOR COLVERI PIPE STEEL 15"	EACH	1	1	1	1	1 1	1	ı	1	1	1 1	1	1	1	1	ı	1 1	ı	ı	I	1	ı	1 1	ı	1	ı	ī	I	ı	
STORM SEWER STRUCTURES		FOR CULVERI MPERCOP FI	EACH	ı	I	1	I	1 1	1	I	I	1 .	- I	1	ı	1	ı	I	1 1	ı	I	I	I	ı	1 1	ı	~	-	1	1	თ	
)IS		FOR CULVERI MPERCOP F	БАСН	1	i	1	i	: :	ŀ	ı	1	1	: :	ı	i	:	i	ŀ	1 1	ł	ŀ	ţ	i	ı	: 1	i	i	į	:	:	0	
	520.1015 PRON ENDWALLS	FOR CULVER! MFERCUL F	EACH	ı	i	į	i	: :	į	ı	1		i -	į	i	1	i	I	1 1	ı	i	İ	i	į	: 1	į	i	i	:	1	-	
		FOR CULVER! MPERCOP 1	EACH	ı	i	į	i	: :	į	ı	1		: :	į	i	:	i	ŀ	1 1	ł	i	İ	i	į	: :	i	i	i	:	:	ı	
	í	STR	DEPTH	3.1	3.2	6.8	6.0	5.5	5.2	1.1	l	:	: :	8.4	2.0	4.8	4.5	3.8	3.2	11.5	4.5	3.2	11.1	6.5	6.3	5.9	ŀ	i	7.26	5.3	STAGE 1 SUBTOTALS	
		LOWEST	INVERT	713.00	712.73	710.80	712.12	712.25	712.28	712.48	ł	:		709.72	713.61	713.65	713.71	713.75	713.87	705.65	712.45	712.67	705.50	708.55	708.72	708.80	:	i	704.92	708.96	STAGE 1	
		RIM	B.EV	717.41	717.31	718.97	719.47	719.06	718.85	717.94	712.90	711.54	710.67	7 19:46	719.98	719.74	719.50	718.85	718.37	718.51	718.24	717.17	717.92	716.41	716.36	715.99	704.50	718.16	/13.51	715.55		
		OFFSET	ᇤ	57.0' RT	74.5' RT	61.5' LT	35.0' LT	10.5' LT	2.7'LT	43.3' RT	92.0' RT		106 7' I T	-	35.0' LT	25.0'LT	11.0' LT	1.0' LT	25 0' RT 63 9' I T	94.0 ŁŦ	22.1'LT	25.0' RT	51.8 LI	43.8'LT	1.5'LT	20.1' RT	327.9' LT	312.1'LT	238.4 LI	114.7'LT		
			STATION	167BRE+40.98	167BRE+96.36	168BRE+18.03	168BRE+18.69	168BRE+36.93	168BRE+37.10	168BRE+41.02	166BRE+75.00	168BRE+50.00	173BRF+78 15	170BNE+54-15	170BRE+54.78	170BRE+55.03	170BRE+55.37	170BRE+55.61	170BRF+56 25 172BRF+01 91	172BRE+61.00	172BRE+80.96	172BRE+82.12	173BRE+18.23	175BRE+34.95	175BRE+35.91	175BRE+36.44	174BRE+62.58	173BRE+52.08	173BKE+01.0Z	172BRE+98.65		
		STRUCTURE	NUMBER	167L	167M	168	168A	168B 168C	168D	168E	EW1	EW2	EW3	170	170A			170D	170E 172	_			_	_	176B		EW11	_	٦	172H	•	

-	•
C	7
•	

		<u>っ</u>																									_					_
																												ID Re	2 evi	70 se	dum No. 01 4-09-71 ed Sheet 171 2019	
		SEL CENTRAL CO	COMMISSION	1 1	ï	ı	:	i	:	ı	: :	:		I	ı	:	ı	ī	ı	:	: :	i	ï	ı	1	ı	: :	ı	ı	:		
	611.0642 INLET COVERS	TYPEMS	5	: :	ŀ	:	:	:	:	ŧ	: :	:	:	1	ŧ	i	ŧ	ł	:	:	: :	i	i	:	1	:	: :	i		•	ı	
	611.0639 INLET COVERS	TYPEHS	5	: :	:	ı	ı	1	ı	1	: :	:	;	1	1	:	1		:	i	: :	÷	:	ı	1	ł	: :	;	:		4	
IRES	611.0627 INLET COVERS	TYPEHM	5	: :		_	_	ı	ı	1	: :	:	:	1	-	_	1	:	:	i	: :	:		ı	1	1		;			· ω	
爿		TYPEH	5		-		:	-	-	-	: :	:	;	-	1	:	-	-	_			-	;	-	-		- :	;	:	:	47	
RM SEWER		TYPEC	5	: :	1	1		1	ı	1	: :		:	1	ı	1	ı	•	:	i	: :	:		ı	1	ł		1	:		ı	
STOF		TYPEJ-S	5		ı	ı	i	ı	ı	1			i	1	1	ı	1	ı	ł	ł		;	-	;	1	ł		i	1	1	n	
		2 GRATE T	5	: :	:	;	;			:	: :		;	1	:	:	:	:	:	:	: :	:	:		1	:	: :	;	:	:	1	
	0	2X3-FT	5		ŧ	-	i	ŧ	ı	ł	1 1	:	i	1	-	1	-	-	-	ŀ	: :	-	ı	ı	1	ŧ	: :	i	:		27	
	611.3004 NLETS	4-FT DIAMETER	5		1	ı	-	-	-	-	1 1	ı	ı	I	1	ı	1	ı	ı	ı	ı -		1	ı	-	-	1 1	ı	ı	ı	13	
		7-FT DIAMETER 4	5	1 1	i	ŀ	ŀ	ł	ı	ŀ	1 1	1	ı	ł	i	i	i	ı	1	I	: :	ı	-	ı	1	ŀ	1 1	ı	1	1	ю	
		STR		3.2	8.9	0.9	5.7	5.5	5.2	4.1			i	8.4	5.0	4.8	4.5	3.8	3.2	11.1	5. 4.5	3.2	11.1	6.5	6.8	6.3	P; 1	ı	7.26	5.3	STAGE 1 SUBTOTALS	
		LOWEST	713.00	712.73	710.80	712.12	712.15	712.25	712.28	712.48	1 1		ı	709.72	713.61	713.65	713.71	713.75	713.87	706.05	712.45	712.67	705.50	708.55	708.63	708.72	00:00	ı	704.92	708.96	STAGE1	
		MIN G	717 41	717.31	718.97	719.47	719.22	719.06	718.85	717.94	711.54	709.95	710.67	719.48	719.98	719.74	719.50	718.85	718.37	718.46	718 24	717.17	247.00	716.41	7.16.79	716.36	06.517	718.16	713.51	715.55		
		OFFSET	F1 0.154	37.0 KI 74.5' RT	61.5' LT	35.0'LT	25.5' LT	10.5' LT	2.7' LT	43.3' RT	92.0' KI 88.4' RT	76.9' RT	106.7' LT	61 5' I T	35.0' LT	25.0' LT	11.0 LT	1.0' LT	25.0' RT	63.9'LT	22 1'IT	25.0' RT	54.0'LT	43.8' LT	Z1.9 L1	1.5'LT	20.1 NI	312.1'LT	238.4'1T	114.7' LT		
		NOTATE	SIATION 167BDE±40.09	167BRE+96.36	168BRE+18.03	168BRE+18.69	168BRE+18.90	168BRE+36.93	168BRE+37.10	168BRE+41.02	166BKE+75.00	173BRE+00,00	172BRE+78.15	170RRE+54 13	170BRE+54.78	170BRE+55.03	170BRE+55.37	170BRE+55.61	170BRE+56.25	172BRE+01.91	172BRF+80 96	172BRE+82.12	473BPE: 48.23	175BRE+34.95	175BKE+35.41	175BRE+35.91	173BNE-130.44	173BRE+52.08	173BDE+61.60	172BRE+98.65		
		STRUCTURE	1671	167L 167M	168	168A	168B	168C	168D	168E	EW1	EW3	EW4	170	170A	170B	170C	170D	170E	172	172B	172C	174	176	176A	176B	W11	EW26	172F	172H		

							<u>12</u>	STORM SEWER STRUCTURES	IURES				
					520.1012 APRON ENDWALLS	520.1015 APRON ENDWALLS	520.1024 APRON ENDWALLS	520.1036 APRON ENDWALLS	521.1012 APRON ENDWALLS	522.2624 APRON ENDWALLS	611.2004	611.2005	
STRUCTURE	OFFSET	N N	LOWEST	STR	FOR CULVERT PIPE RCCP 12"	FOR CULVERT PIPE RCCP 15"	FOR CULVERT PIPE ROCP FOR CULVERT PIPE ROCP FOR CULVERT PIPE ROCP FOR CULVERT PIPE STEEL 15" 15" 15"	FOR CULVERT PIPE RCCP 1 36"	-OR CULVERT PIPE STEE. 15"	FOR CULVERT PIPE RCCP 24X38-INCH	MANHOLES MANHOLES 4-FT DIAMETER 5-FT DIAMETER	MANHOLES 5-FT DIAMETER	က
NUMBER STATION	ᇤ	BEV	INVERT	DEPTH	EACH	EACH	EACH	EACH	EACH	EACH	FAGE	EACH	
BRAUN EAST STAGE 2A													
178E 177BRE+52.48	27.8'LT	715.24	710.75	3.2	i	ı	ı	1	1	i	÷	1	
178 177BRE+74.38	25.8' LT	715.24	710.66	3.2	ł	ı	ŀ	ı	I	ł	ł	ŀ	
178A 177BRE+74.75	10.9' LT	715.50	710.60	3.6	ŀ	ı	:	ı	ı	ı	;	ŀ	
178B 177BRE+74.99	1.0'LT	715.43	710.56	3.5	ŀ	ı	:	ı	ı	ı	;	ŀ	
178C 177BRE+75.34	13.5' RT	715.17	92.602	4.1	ŧ	i	:	ı	I	ŧ	:	-	
178D 177BRE+49.99	14.0' RT	715.16	89.607	4.1	i	ı	ı	ı	1	ŀ	;	-	
178G 177BRE+49.62	1.00 LT	715.43	710.49	3.61	ı	ı	ı	ı	I	ı	;	1	
EW6 180BRE+00.00	50.8' LT	710.01	ł	ı	ı	ı	-	ı	I	ı	;	1	
180 180BRE+00.00	26.7' RT	712.52	709.21	3.3	i	ı	ı	ı	Ī	i	;	ı	
EW7 180BRE+01.09	71.0' RT	709.00		1		:	1	ı	ı	:	:		
187 187BRE+01.04	25.2' RT	706.95	703.66	3.3	1	1	ı	1	1	1	:		
EW8 187BRE+01.60	60.6' RT	703.49	ı	1	i	ı	-	ı	Ī	i	;	ı	
EW9 187BRE+00.00	40.8' LT	704.02	ŧ	:	ı	ı	-	ı	Ī	ı	ł	ı	
		701.93	696.72	5.2	1	1	ı	ı	Į	1	;	i	
EW10 198BRE+97.44	72.9' RT	696.51	:	:	:	_	:	ı	I	:	:	:	
		698.82	695,63	3.2	ı	1	ı	ı	ļ	ı	;	1	
		692.50	1	1	ı	ı	_	ı	ı	ı	;	ı	
		694.50	691.51	1.7	1	i	ı	ı	ı	1	:	-	
		696.25	691.38	3.5	1	i	i	ı	Ī	i	ł	-	
EW19 1004NS+33.34	62.2' LT	693.40	1	ł	1	1	:	1	1	1	;	-	
DO NOT OT OF OR			STAGE 2	STAGE 2A SUBTOTALS	~	-	9	i	ı	i	:	4	
JIN EAST STAGE 2D													
EW12 202BRE+50.39	77.7' RT	695.46	ł	ł	1	τ-	l -	ı	l	1	:	Ì	
		01.700	ł	ł	Ħ	H	- ,	l	1	Ĭ	ŀ	ł	
EWIS 176BRE-93.33	1 5 6 8 5 L I	704.30	:	:	ł	ŀ	- •	ı	Ī	ł	:	ŀ	
		07.107	1	: ;	•	ł	_	ı	ı	•	:	ŀ	
		695.49	691.81	2.3	1	:	:	ı	I	:	1	Ī	F
		090.00	63.180	5.5	: •	:	:	ı	1	:	;	:	≀e
		692.40	ł	I	-	ı	ı	ı	1 -	ŀ	:		vis
EWZ1 209BRE+07.87	35.0 L1	692.48	ł	I	ŀ	ı	ı	ı	- •	ŀ	:		se
		092.03	ı	:	1	1		ı	_	1	:		d :
EW23 210BRE+02.82	31.1'LT	692.76	1	1	:	:	:	ı	-	:	1	1	09-71 Sheet 019
													: 172
PROJECT NO: 2704-09-71		ŀ											-
		_	HWY: BRAUN ROAD	J ROAD	COUNTY: RAC	Y: RACINE	MISCELI	MISCELLANEOUS QUANTITIES	S		HS	SHEET: 172	ш

																												IE R	ev	27(vise)4- ed	-09 S	9-71 heet 17
																												Jı	uly	1	, 2	01	9
			COMMENTS	i	į	į	i		i	į	i	i i		į	į	1	-		REMOVED IN STAGE 2C	REMOVED IN STAGE 2C	: :			•	Ī	1	ı	1 1	i	į	į		
	611.0642 INLET	TYPEMS	EACH	:	;	;	;	:	;	:	; c	۱ ۲	2	:	;	2	:	2	;	:	: :	8		:	ŧ	1	:	: :	;	;	ŧ	:	
	611.0639 NLET	TYPEH-S	EACH	1	-	-	-	1	- ,	-	1		1	ŧ	ŧ	1		i	ŧ	ł	 	5		ł	ı	1	1	-	ł	ł	ł	ŧ	
URES	611.0627 INLET	TYPEHM	EACH	1	i	i	ı	:	ı	:	:	: :	:	;	:	ł		i	:	:	: :	:		:	ı	1	:		ı	i	1	:	
RSTRUCT	611.0624 INLET	TYPEH	EACH	-	1	1	ł	-	ŀ	1	:		1	1	ł	}	:	ı	ŧ	ŀ	! !	2		1	1	1	ŀ	:	. 1	ŀ	1	ł	
STORM SEWER STRUCTURES	611.0612 INLET	TYPEC	EACH	1	ı	ı	i	:	i	:	:	: :	:	÷	;	ł		i	·	-	: I	-		ı	:	ł	ı		;	i	:	i	
SIS	611.0535 MANHOLE	TYPEJ-S	EACH	1	ı	ı	i	:	i	:	:	: :	:	÷	;	ł		i	·		- :	-		ı	:	ł	ı		;	i	:	i	
	611.3902 INLETS MEDIAN	2 GRATE	EACH	1	1	1	ŧ	1	ł	ł	۱ ۲	- 1	1	i	ŧ	-		-	ŧ	ł	! !	4		;	1	1	ł	: :	ł	ł	ł	ŧ	
	611.3230	2X3-FT	EACH	ı	ı	-	-	1	1 ,	-	ı	1 1	ı	I	1	I	ı	ı	1	ı	l I	3		ı	ı	ı	1 7	- 1	ı	I	ı	1	
	611.3004 N FTS	4-FT DIAMETER	EACH	←	-		:	:	:	:	:	: :	:	:		1		:	:	i	: :	2		:	1	ł	i	: -		:	1	:	
	611.2007 MANHOLES	œ	EACH	i	ŀ	ŀ	i	i	i	i	i	: :	ı	i	i	1	:	i	i	ŧ	† †	i		i	ı	ł	ŧ	; ;	i	ı	i	ŧ	
	S. E.	DEPTH		3.2	3.2	3.6	3.5	1.4	4.1	3.61	1 6	? I	3.3	:	ŧ	5.2	:	3.2	1	1.7	C; I	STAGE 2A SUBTOTALS		:	1	1	1 6	3.2		:	1	:	
	TSIMO	INVERT		710.75	710.66	710.60	710.56	709.76	709.68	710.49	700 24	17:60	703.66	ı	ı	696.72	,	695.63	ı	691.51	oc: 1	STAGE 2A		ı	1	ı	1 7	691.23	1	ı	ı	ı	
	_ ∑			715.24	715.24	715.50	715.43	715.17	715.16	715.43	710.01				704.02	701.93	696.51	698.82			693.40			695.46	692.40	704.50	704.28			692.48	692.63	692.76	
	OFFSFT	F		27.8'LT	25.8' LT	10.9' LT	1.0'LT	13.5' RT	14.0' RT	1.00' LT	50.8°L1	71.0' RT	25.2' RT	60.6' RT	40.8' LT	29.7' RT	72.9' RT	43.0' RT	55.1' RT	30.0' RT	53.0 LT			77.7' RT	45.8' RT	489.8′ LT	566.6' LT	27.0' RT	37.2' LT	35.0' LT	32.0' LT	31.1'LT	
		STATION	STAGE 2A	177BRE+52.48	177BRE+74.38	177BRE+74.75	177BRE+74.99	177BRE+75.34	177BRE+49.99	177BRE+49.62	180BRE+00.00	180BRE+01.09	187BRE+01.04	187BRE+01.60	187BRE+00.00	198BRE+96.68	198BRE+97.44	202BRE+50.00	207BRE+34.49	207BRE+85.93	1004NS+23.70		STAGE 2B	202BRE+50.39	1002NS+50.00	176BRE+95.33	176BRE+98.42	1005NS+25.11	208BRE+82.96	209BRE+07.87	209BRE+57.49	210BRE+02.82	
	STR ICH RE	NUMBER	BRAUNEAST	1/8E	178	178A	178B	178C	178D	178G	EW6	EW7	187	EW8	EW9	199	EW10	206	EW18	208A	208C		BRAUN EAST	EW12	EW14	EW15	EW16	1005A	EW20	EW21	EW22	EW23	

EW25 1004A

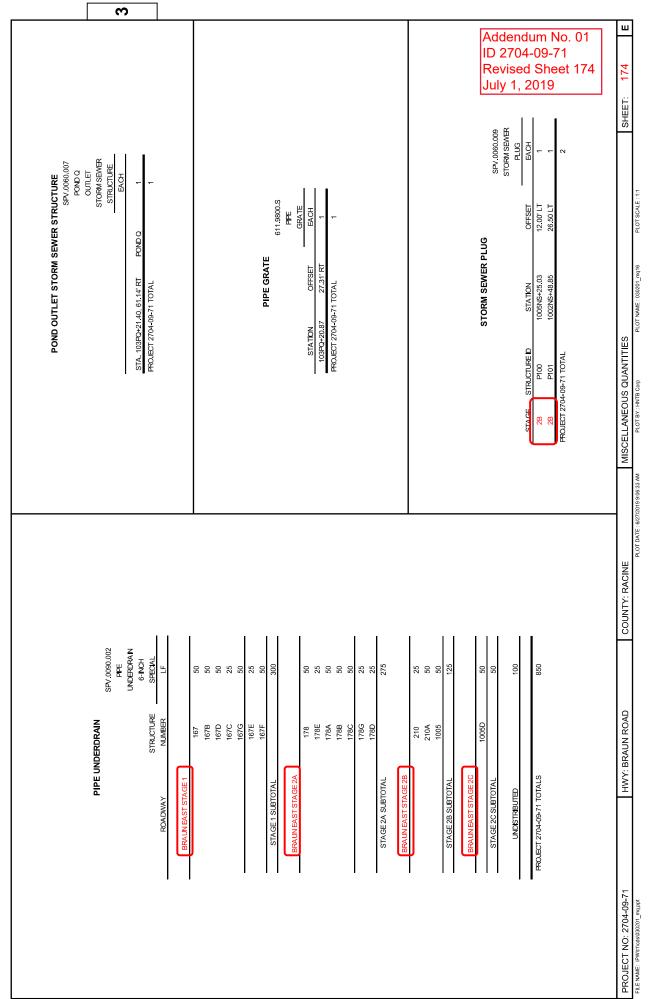
EW24 210A 210

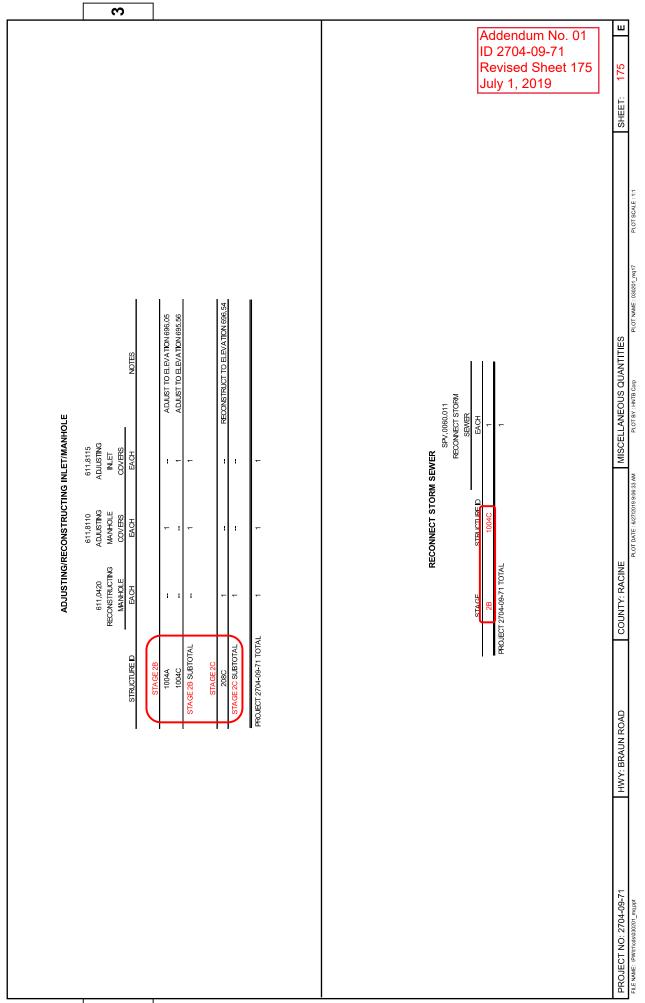
1005B

1005D

•	•

	າ																	
				ı					1								Addendum No. 01 ID 2704-09-71 Added Sheet 173B July 1, 2019	173B E
				COMMENTS	ı	1	:	1	1	ı	ı		:	ı	ı			SHEET:
	0642	NLET	TYPEMS	EACH	ı	ı	1	1	l I	ı	I		ı	į	į	ı	ω	
	611 0630			EACH		:	-	:		:	2		-	- :	:	-	5	
о Ш	202			EACH	ı	:	1	ł		ı	1			:	i	ı	ω	
STORM SEWER STRUCTURES	611 0624			EACH	ı	_	1	ł		. 1	3					←	83	SHILLES
S SEWER	611 0612			EACH	:	:	1	ł	;	;	:		:	;	;	:	-	MISCELL ANEOLIS QUANTITIES
STO	811 0535		۰ (۵	EACH	ı	:	1	! -	- 1	-	2			1	ł	ı	Φ	SCELLANE
	811 3002			EACH	ŧ	ł	1	ł		ı	1			:	i	ı	4	M
	611 3230			EACH	:	-	~	1			3		-	- :	:	~	8	
	611 3004		INLEIS 4-FT DIAMETER	EACH	:	:	:	1	: :	;	-		:		. ;	-	44	II.
	611 2007		3 E	EACH	i	ı	i	ı	1	i	ı		:	ŀ	;	ı	n	COLINTY BACINE
			STR	DEPTH	ŧ	1.2	1.3	1 4	3.87	4.4	SUBTOTALS		33	3.4	; ;	UBTOTALS	AD TOTALS	
			LOWEST	NVERT	ı	691.93	691.86	= E01	691.69	690.58	STAGE 2B SUBTOTALS		691.32	691.23] :	STAGE 2C SUBTOTALS	BRAUN EAST ROAD TOTALS	N ROAD
			RIM					691.73					695 93			1		HWY: BRAIIN ROAD
			OFFSET					63.2'LT					26 5' I T					Ī
				STATION	210BRE+41.92	209BRE+79.98	209BRE+99.98	210BRE+00.00	104NS+22.05	1005NS+25.06		STAGE 2C	1005NS+00 00	1005NS+25.00	1002NS+50.00			
			STRUCTURE	~				EW25				BRALIN FAST STAGE 2C	10050					. 2704-09-71
																		PRO.JECT NO: 2704-09-71





1	

က

Ш						
lo. 01 '1 et 17						
)9-	: 272	= 2002	1 033	78	167BRE+99 - 168BRE+17 RT	CTACE 1 CLIDICAL
4-0 d \$	ì : 99	ı	i	i	38BRE+97	
70 se		: 1	: :	6 1	37BRE+96	
27 evi	:	ı	ı	54	167BRE+79 - 167BRE+97 RT	
ID Re		ı	:	i	37BRE+73	
		1 1	1 1	54	- 167BRE+65	
			80-	98	166BRE+98 - 167BRE+40 RT	Area 3 Drivew av
		ı	I 7	ı	3BRE+68 175005436	
		:	:	:		
	:	ı	347	ı	3 - 176BRW+52	
		ı	279	ı	- 176BRW+52	
	: :	1 1	(%)	1 1	172BRW+70 - 173BRW+13 IT	
	:	:	601	:	5BRE+37	
		ı	353	ı	- 172BRE+84	
	:	i	i	104	- 169BRE+35	
		! !	! !	1 77	168BFW+28 KI 168BFW+31 = 172BFW+73 PT	
	:	:	:	177	3RE+35	
	: :	261	l l	l I		
	36	: S	1 1	1 :	167BRW+97 RT 167BRW+98 - 170BRW+59 PT	
		1	1	1		
		ı	ı	} :	37BRE+39	
	: :	: :		۱ %	1005RE+93 KI 166BRE+98 - 167BRE+37 RT	
		ı	ı			
	 - -	1	:	1,642	- 172BRW+73	
	;	}	ı	1,113	- 167BRW+38	
	:	58 °	ı	ŀ	156BRW+29 - 157BRW+17 RT 156BRW+29 - 157BRW+17 PT	
		ı	:	1,109	167BRE+38	
	:	:	:	1,137		BRAUN ROAD
						STAGE 1
		LF	LF	Fi	STATION - STATION OFFSET	ROADWAY
	SLOPED NOSE (TYPE 1) (TYPE 1)	6-INCH SLOPED 36-INCH TYPE A	CURB AND GUTTER 30-INCH TYPE D	CURB AND GUTTER 30-INCH TYPE A		
	CONCRETE MEDIAN	CURB AND GUTTER	CONCRETE	CONCRETE		
		CONCRETE				
	620.0300	601.0555	601.0411	601.0409		
				R ITEMS	CURB & GUTTER ITEMS	

Ç	٧)

3																										
																							IE R) 2 evi	endum No. 0 ² 704-09-71 ised Sheet 17 1, 2019	
																								,		j.
	0050	NOSE	SF SF			:	: :	30	30	:	:	;	30].	L		[:		ĺ		1.		L	_	
	SZU.USUU BZU.USUU	SLOPED NOSE	SF (IT			:					:		:		6				: :	1		1	1	000	833	
	CONCRETE	6-INCH SLOPED	30-INCH I TPEA		ı	i	1 1		:	ı	ı	1 1	1 1	ŀ	! !			ı	1 1	:		:	1	002	00/	Ğ
	001.0411	CURB AND GUTTER	SU-INCH LYPE D		330	334	217	1	1	129	129	198	<u> </u>	308	161 2 222			324	782 76	1,182		06	326	5 5 5 5	500.0	MISOELI ANIEOLIS OLIVALITITIES
CURB & GUTTER ITEMS (CONTINUED)	601.0409	CURB AND GUTTER	JO-NOH IT REALLY		ı	i	1 1	-	:	ı	•	1 1	1 1	1	! !			ı	1 1	:		1	! !	000 4	760'9	i de la coma
UTTER ITEM!			OFFSET		LT			LT	LT		! ב			RT					55			5 5	ī			
CURB & G			STATION		- 178BRE+66	- 178BRE+70 - 178BPW/+67	- 178BRW+69	178BRE+68	₹+07			- 181BKE+U/ - 181BRW+07	BRE+08	- 207BRE+26	207BRE+29				214BRE+75 1002NS+79			- 1002NS+94				L G
			STATION -				176BRW+51	178BF	179BF			1/9BRE+09			205BRE+68			208BRE+45				1002NS+79				THE SECTION OF THE SE
			ROADWAY	STAGE 2A	BRAUN ROAD											!	STAGE 2B	BRAUN ROAD	90TH STREET		STAGE 2C	90TH STREET	T T	TOTAL	101 101 101 101 101 101 101 101 101 101	
															STAGE 2A SUBTOTAL					STAGE 2B SUBTOTAL			STAGE 2C SUBTOTAL	LATOT 12 00 NOTO TOTAL	FKOJEO I 2704-09-7	- System
																										j
																										TO SECTION SEC
က																										

STATE CONCRETE CURRENAME CONCRETE CURRENAME CONCRETE CURRENAME	Addendum No. 01 ID 2704-09-71 ID 2704-09-71 ID 2704-09-71 ID 2704-09-71 ID 2704-09-71 Revised Sheet 178 July 1, 2019 Addendum No. 01 ID 2704-09-71 ID 2704-09-71 ID 2704-09-71 ID 2704-09-71 Revised Sheet 178 July 1, 2019 Addendum No. 01 ID 2704-09-71		က	1				
STATE CONTRICT C	CONSTRUCTORS CONSTRUCTORS CONSTRUCTORS CONSTRUCTORS						ID 2704-09-71 Revised Sheet 178	178 E
STANCE 1 STANCE 1 STANCE 2	STACE IS SURFORM. SINGE IS SURFACE IN STATUN OF FISH TO THE STATE OF STATE							SHEFT
STANCE 1 STANCE 1 STANCE 2	STACE IS SURFORM. SINGE IS SURFACE IN STATUN OF FISH TO THE STATE OF STATE	BLE WAL						
STAGE 1 STAGE 1 STAGE 1 STAGE 1 STAGE 1 STAGE 2 STAGE 2 STAGE 2 STAGE 2 STAGE 3 STAGE 3 STAGE 4 STAGE 4 STAGE 4 STATON OFFSET SCH AND ALL SCH AND AL	STACE 26 SEPTONL STATES STATES STATES STATES STATES	602.0605 CURB RAMP DETECTA WARNING FIELD RAD YELLOW SF					488 48 1111111	64
STAGE 1 STAGE 1 STAGE 1 STAGE 1 STAGE 1 STAGE 1 STAGE 2 STAGE 3 STAGE 2 STAGE 3 STAGE 2 STAGE 3 STAGE 2 STAGE 3 STAGE 2 STAGE 2 STAGE 3 STAGE 2 STAGE 3 STAGE 2 STAGE 3 STAGE 2 STAGE 2 STAGE 3 STAGE 2 STAGE 4 STAGE 2 STAGE 4 STAGE 2 STAGE 2 STAGE 4 STAGE 2 STAGE 4 STAGE 2 STAGE 4 STAGE 2 STAGE 4 STAGE 2 STAGE 4 STAGE 2 STAGE 4 STAGE 2 STAGE 4 STAGE 2 STAGE 4 STAGE 2 STAGE 4 STA	STATUN STATUN STATUN OFFSET SENDENS STATUN OFFSET SENDENS	602.0505 CURB RAMP DETECTABLE WARNING FIELD YELLOW SF	20	20 20 20 20 20 20 20 20 20 20 20 20 20 2	20 20 20 20 20 20 20 20 20 20 20 20 20 2	00 1 1 1 1 10 10	1 1 0 1 1 0 0 0 9	340
STAGE 1 STAGE 1 STAGE 1 BRAUN ROAD 156BRW+29 - 157BRE+81 166BRE+84 - 167BRE+81 166BRE+84 - 167BRE+34 166BRE+84 - 167BRE+34 167BRE+29 167BRE+29 167BRW+29 167BRE+67	STACE 1 STATON - STATON - STATON	602.0410 CONCRETE SIDEWALK 5-INCH SF	531 1,160 170 768 497		168 168 2,127 163 713 713 713 714 714 715 715 715 715 715 715 715 715 715 715	1,501 990 2,492 1428 199	266 256 256 11	11.941
STAGE 1 STAGE 1 STAGE 1 BRAUN ROAD 156BRE+29 - 166BRE+84 - 165BRE+14 - 165BRE+14 - 167BRE+14 - 167BRW+24 - 167BRW+24 - 167BRW+14 - 167BRW+167BRW+90 - 168BRE+31 - 168BRE+31 - 168BRE+31 - 168BRE+31 - 168BRE+31 - 168BRE+11	STACE	OFFSET	목도목목			 	F E	
STAGE 1 BRAUN ROAD STAGE 28 BRAUN ROAD BRAUN ROAD BRAUN ROAD BRAUN ROAD BRAUN ROAD TOTAI	STAGE 2 SUBTOTAL STAGE 2A BRAUN ROAD STAGE 2B BRAUN ROAD STAGE 2B BRAUN ROAD STAGE 2B BRAUN ROAD STAGE 2C BRAUN ROAD STAGE 2C BRAUN ROAD STAGE 2C BRAUN ROAD STAGE 2C STAG	,	6BRE+	167BRW+24 - 167BRE+34 167BRE+28 167BRE+29 167BRW+29 167BRW+29 167BRW+29 167BRW+98 - 170BRW+59 168BRW+62 - 168BRW+12	SRW+	BRE-	33NS+ 7BRE+	
		ROADWAY	STAGE 1 BRAUN ROAD			<u> </u>	90TH STREET STAGE 2C BRAUN ROAD 90TH STREET	OJECT 2704-09-71 TOTAL

		•	<u>ე</u>								l												Т					^	1-1	_	J		II-	04	_
																												lıd	27	704	1-0	9-	71	01 179	
																												Ju	ıly	<u>1,</u>	20	19			_
616.0700.S FRNCE	, <u>L</u>	00		 8											619.1000	S HON											624.0100* WATER	AL	50		2,320	EWHERE			
(FETY 616.0 FEP	<u>"I</u>	JTED 1,000		TAL 1,000										ATION	619.	MOBILIZATION EACH		-71 1	TAT	ļ						e		MGAL	2.320			SHOWN ELS			
FENCE SAFETY	ROADWAY	UNDISTRIBUTED		PROJECT 2704-09-71 TOTAL										MOBILIZATION		ROADWAY		PROJECT 2704-09-71	DEO IECT 2704-09-74 TOTA!							001	*	ROADWAY	PROJECT 2704-09-71		PROJECT 2704-09-71 TOTAL	* ADDITIONAL QUANTITIES SHOWN ELSEWHERE			
				PROJECT 2														PRO	PBO IECT 2									S.	PROJEC		ROJECT 270	ADDITIONAL			
																												ı		,	_	•			
																												1							_
1130 XTILE RIC ER		ĺ					Ī										Ī																		
9 AB	SY	1	:	•	1		: :			1	13	13	1		26		1	1	ı	11	1 1	1			1	26									
29 SB 7. F	SX	17	17	17	7	87	911	-		17	ł	1	1 1	17	89		5	5	· 2	1 1	7 =	54		11	11	344				30.006 FCT	ıl.E			ĺ	
RAP 606.0100 606.0200 606.0300 RIPRAP RIPRAP RIPRAP LIGHT MEDIUM HEAVY	≿	11	1	11	7	28	130	2		11	:	:	= =	= =====================================	44		2	2	7		= 1	17		:	1	200			į	SPV.0060.006	ļ		10	10	
RAP 506.0100 606.0200 RIPRAP RIPRAP LIGHT MEDIUM	≿	1		1			: :				1						:		i	i	l -			-	-	4			TILE	612.0700 DRAINTLE	EXPLORATION	씸	1,500	1,500	
RIPRAP 606.0101 RIPRAP LICHT	OFFSET CY	RT					;			د			- - -				LT			ŀ	<u> </u>			LT	1	4			DRAIN TILE	_	Δ		۵	TOTAL	
																				i							MERE					ROADWAY	UNDISTRIBUTED	PROJECT 2704-09-71 TOTAL	
	STATION	168BRE+66	173BRE+00	174BRE+70	176BRE+99	177BRE+15	177BRE+53			180BRE+03	180BRE+41	180BRE+41	187BRE+02	202BRF+51			209BRE+08	210BRE+00	210BRE+03	210BRE+92	1002NS+50 1002NS+72			1002NS+71			IOWN ELSEW						Ś	PROJECT	
	ROADWAY	BRAUN ROAD					TAI	1	STAGE 2A	BRAUN ROAD					OTAL	STAGE 2B	BRAUN ROAD				HSIZHI HH	DTAL	STAGE 20	90TH STREET	DTAL	9-71 TOTAL	* ADDITIONAL QUANTITIES SHOWN ELSEWHERE								
	~	" W	i				STAGE 1 SUBTOTAL	200	IS	BRA					STAGE 2A SUBTOTAL	ST	BRA				106	STAGE 2B SUBTOTAL	S	T06	STAGE 2C SUBTOTAL	PROJECT 2704-09-71 TOTAL	IDITIONAL QI								
		1					AT2	õ	(<u> </u>	STA		<u> </u>			i		STA			STA	/ &	* AE								
			<u>っ</u>		_																														

 TOPSOIL
 FHRTILIZER
 SEEDING
 SEEDING

 SPECAL
 TYPE B
 MXTURE NO. 40
 TBMPORARY

 SY
 CWT
 LB

STATION

630,0200

630.0140

RESTORATION ITEMS

					_		I
SUBTOTAL		82,318	55	1,483	2,219		Add D 2 Rev July
UNDISTRIBUTED		20,582	16	377	561	•	704
PROJECT 2704-09-71 TOTAL		102,900	70	1,860	2,780		dum N 4-09-7 d She 2019
							'1
							0
HWY: BRAUN ROAD	COUNTY: RACINE	MISCELLANEOUS QUANTITIES	OUS QUANT	TITIES		SHEET:	180

PROJECT NO; 2704-09-71

561	377	16	20,582					UNDISTRIBUTED
2,219	1,483	55	82,318					SUBTOTAL
46	31	1.8	1,710					STAGE 2C SUBTOTAL
4	3	3	153	ᅼ	1005NS+50	٠	1004NS+11	
-	1	ღ.	19	5	1004NS+27		1004NS+01	
:	:	ε.	8	ב	1003NS+25	٠	1003NS+20	
41	28	1.0	1,535	LI	1003NS+10		998NS+75	90TH STREET
								STAGE 2C
148	66	4.3	5,503					STAGE 2B SUBTOTAL
8	9	.3	311	RT	1005NS+50		1003NS+90	
1	:	е.	22	RT	1004NS+27		1003NS+90	90TH STREET
16	=	5	588	ᅜ	215BRE+25		211BRE+73	
9	4	က	235	5	211BRE+57		210BRE+32	
က	2	ε.	116	П	210BRE+10	•	209BRE+49	
114	92	2.8	4,231	П	215BRE+50	٠	208BRE+50	BRUAN ROAD
								STAGE 2B
1,047	200	25	38,832					STAGE 2A SUBTOTAL
16	11	.5	604	LT	1003NS+71	٠	998NS+04	90TH STREET
682	455	16.0	25,275	R	207BRE+50	٠	178BRE+99	
286	191	6.8	10,592	5	207BRE+49	٠	178BRE+97	
10	7	က	382	5	178BRE+75	•	176BRE+51	
53	36	1.3	1,979	RT	178BRE+77	٠	175BRE+36	BRAUN ROAD
								STAGE 2A
826	653	23.8	36,273					STAGE 1 SUBTOTAL
15	10	.5	565	LT	176BRE+68		173BRE+81	
4	3	.3	160	11	172BRE+85		171BRE+62	
156	104	3.8	5,772	R	177BRE+83		168BRE+13	
82	22	2.0	3,049	5	167BRE+14		157BRE+81	
	402	14.3	22,348		176BRE+52		156BRE+29	
603		3.0	4,5/3	R	167BRE+28			BRAUN ROAD

-	_	
C	•	

	Addendum No. 01 ID 2704-09-71
	Revised Sheet 181 July 1, 2019
628.7555 CULVERT PRE CHECKS EACH	
628.7504 TEMPORARY DITCH CHECKS LF	
628.2008 EROSION MAT URBAN CLASS I TYPE B SY	4.379 22,348 3,049
628.1910 MOBILIZATIONS EMERGENCY EROSION CONTROL EACH	
628.1905 DBILZA TIONS EROSION CONTROL EACH	_
628.1104* EROSION BALES EACH	
EROSIC OFFSET	N
STATION	1568RE+29 - 1678RE+28 1568RE+69 - 1768RE+62 1578RE+19 - 1578RE+14 1578RE+11 - 1678RE+14 1578RE+19 1578RE+18 1588RE+95 1698RE+95 1698RE+95 1698RE+95 1698RE+95 1698RE+65 1638RE+65 1738RE+62 1738RE+62 1738RE+62 1738RE+62 1738RE+62 1738RE+62 1738RE+62 1738RE+63 1738RE+62 1738RE+63 1738RE+6
STAGE	STAGE 1 BRAUN ROAD FOND DRIVEWAY FOND DITCH * ADDITIONAL QUANITILES SHOWN B. SEWHERE

o. 01 t 182						1 86	* ADDITIONAL QUANTITIES SHOWN BLSEWHERE	
)-7 nee	8	:	1			199BRE+27 LT		
09 Sł	&	ł	i	1				
4-(d {	80	1	ł	ł	1			
704	ο ω	1		l l		197BRE+61 LT		
27 vi	∞ ο	:	:	:		195BRE+88 L1		
D Re	∞ (ł	i	ŀ	:			
II	80	ŀ	i	I		195BRE+02 R1		
	∞	ł	i	ł				
	8	:	:	1		193BRE+73 R1		
ı	, ∞	:	ł	ı				
: :	c o	: :	: :	: :	: :	191BKE+73 KI		
1	ω «	ł	i	ŀ				
	8	:	:	1				
į	ο ∞	ł	i	1				
	o 00	: :	: :	! !	1 1	187BRF+73 R1		
_	! ‹	ł	i	ŀ				
:	80	ł	ı	ŧ				
:	80	:	:	ŧ				
	80	ł	i	ł				
1	ο ω	ŀ	i	ı				
: :	oc oc	: :	: :	: :	: :	184BKE+U/ KI 184BBE+07 IT		
	8	:	:	:	:			
į	ο ∞	ł	i	1				
•	¦ ∝	1 1	: :	1 1	36 I	182BKE+69 - 185BKE+12 KI 182BRE+99 RI		
i	8	1	:	i		BRE+23		
! -	o ¦	: :	1 1	1 1	1 1	1/9BRE+78 RI 179BRE+99 LT		
	! c	617,62	:					
1	ı	10,592	ı	ı	1	178BRE+97 - 207BRE+49 LT		
	8	;		:				
į	1	1	1	i		178BRE+38		
	> ¦	382	1 1	 		8BRF+75		
	20 0 0	: :	: :	1 1	1 1	175BRE+50 KI		
	1 4	1,979	1	ı		175BRE+36 - 178BRE+77	BRAUN ROAD	
							STAGE 2A	
EACH	L	λS	FACH	EACH EACH	EACH	STATION OFFSET	STAGE	
CHECKS	CHECKS	TYRB 	CONTROL	CONTROL	ı		STAGE	
PIPE	DITCH	CLASSI	HROSION		HOSION			
CULVERT	TEMPORARY	URBAN	Ш	₹				
		Ь	~					
628.7555	628.7504		628.1910	628.1905	628.1104*	·		
				(CELINIED)	EBOSION CONTROL (CONTINUED)	CNOISOBE		

628.1504 628.1520 SPV.0090.001
SLT FBNCE HEAVY DUTY
SLT FBNCE MANTBVANCE SLT FBNCE
LF LF

OFFSET

STATION

ROADWAY STAGE 1 BRAUN ROAD

STAGE1 SUBTOTAL

SILT FENCE

1,032

	6 6 6	00 0000					
	BRAUN KOAD				:		
			LI 339	373	:		
		1/35RE+50 - 1025RE+50 1828RE+50 - 1858RE+85	87 S		335		
		200BRE+88 -			? :		
		996NS+53		! !			
		1004NS+41 - 1006NS+09	LT 179		1		
	STAGE 2A SUBTOTAL		2,368	3 2,368	335		
	STAGE 2B						
	90TH STREET	998NS+70 - 1002NS+29	LT 364		•		
	STAGE 2B SUBTOTAL		364	364	i		
	STAGE 2C						
	90TH STREET	T 1004NS+42 - 1005NS+50	LT 133	133			
	STAGE 2C SUBTOTAL		133		ı		
	SUBTOTAL		3,897	7 3,897	335		
	UNDISTIMBUTED		1,003	3 1,003	06		
	PROJECT 2704-09-71 TOTAL		4,900		425		
						Revised Sheet 184 July 1, 2019	Addendum No. 01 ID 2704-09-71
PROJECT NO: 2704-09-71	HWY: BRAUN ROAD CO	COUNTY: RACINE	MISCELLA	MISCELLANEOUS QUANTITIES	TIES	SHEET: 184	╽╠
			-			ı	

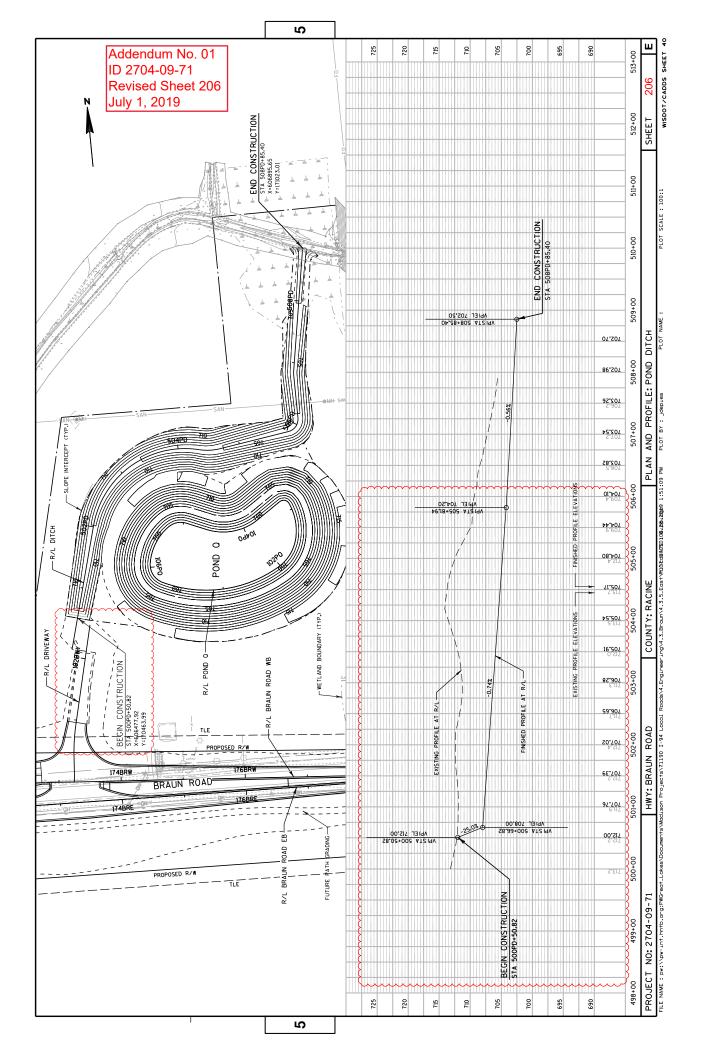
																							IE R	2 evi	70 ise	4- C)9- She	71 eet	. 01	5
INCED	(28.7005 628.7020 NLET NLET NLET	•	10.8'LT 1 1 1 0.6'LT 1	24.9'RT 1 1 1 1 1 1 1 1 1 1 1 1 1 1 1 1 1 1 1	34.6'LT 1 1	25.0'RT 1 1	22.6'LT 1 1 1 1 1 1 1 1 1 1 1 1 1 1 1 1 1 1 1	1.1'LT 1 1 1	19.7 Ki 1 57 57		27.6'LT 1 1	1.0'LT 1 1 13.81'RT 1 1	26.0'LT 1 1 1	1.25'LT 1 1 13.0'RT 1 1	26.4' RT 1 1 25.3' RT 1 1	29.7' RT 1 1 1 1 1 186' RT 1	11 10	10 20 C	26.5' RT 1 1	29.0' RT 1 1 1 1 1				26.5'LT 1 1 2		75 74				
INI ET PROTECTION (CONTINUED)	PROJECTION (CON	STATION	170BRE+55.07 170BRE+55.09	172BRE+56.76 172BRE+01.70	172BRE+80.66	172BRE+82.03	175BRE+34.99 175BRE+35.25	175BRE+35.87	17.05NET-30.23	/	 	177BRE+49.61 177BRE+49.40	177BRE+74.25 177BRE+74.67	177BRE+74.92 177BRE+75.29	180BRE+00.01 187BRE+01.20	198BRE+96.81 207BRE+86.61		4004NIC+00 OF	_	1005NS+25.60 D 209BRE+80.05	+		+	1005NS+25.00						
		ROADWAY							STAGE 1 SUBTOTAL	STAGE 2A	BRAUN ROAD						STAGE 2A SUBTOTAL	STAGE 2B	90 IN SI KEE	BRAUN ROAD	STAGE 28 SUBTOTAL		SIAGE 2C 90TH STREET	'AGE 2C SUBTOTAL		PROJECT 2704-09-71 TOTAL				
		-			•																									
	z I		1									1					<u> </u>		1				1			ı				
7005 628,7020	ET NLET CITON PROTECTION EA TYPED	CH EACH												F F	F F									- ←			-			
628.7005	INLET PROTECTION P	OFFSET EACH EACH	73.3LT 1 1 34.7.1T 1 1	24.8 LT 1 1	0.8'LT 1 1	29.2°RT 1 1 69.1LT 1 1	26.0'LT 1 1 1 1 1 1 1 1 1 1 1 1 1 1 1 1 1 1 1	24.9 RT 1 1	61.7'LT 1 1 1 35.2'LT 1 1	1.2.LT 1 1 25.48 DT 4	61.7 LT 1 1	34.7.LT 1 1 0.8.LT 1 1	248 RT 1 1 61.7 LT 1 1	34.7'LT 1 1 1 0.7'LT 1 1	29.7°RT 1 1 61.3°LT 1 1	34.7.LT 1 1 0.8.LT 1 1	37.2'RT 1 1 62.0'LT 1 1	35.2 LT 1 1 1 1 1 1 1 1 1 1 1 1 1 1 1 1 1 1	615LT 1 1	34.9 LT 1 1 1 1 1.5 LT 1 1	26.3°RT 1 1 58.7°RT 1 1	61.6LT 1 1 1 62.5;1T 1 1	347011 1 1 2 2 2 2 2 2 2 2 2 2 2 2 2 2 2 2	1.0 LT	2.4° RT 1 1 42.2° RT 1 1	74.5 RT 1 1	56.6' Kl 1 1 1 61.8' LT 1 1	35.3.LT 1 1	1 1 0.42	
628.7005	•	БАСН	157BRE+09.72 73.3LT 1 1 157BRE+10.67 34.7.1T 1 1		157BRE+11.50 0.8 LT 1 1		158BRE+55.46 26.0'LT 1 1 1 1 1 1 1 1 1 1 1 1 1 1 1 1 1 1 1		160BRE+10.17 61.7 LT 1 1 1 1 1 1 1 1 1 1 1 1 1 1 1 1 1 1							165BRE+98.40 34.7 LT 1 1 1 1 165BRE+99.69 0.8 LT 1 1					167BRE+02.28 26.3' RT 1 1 1 1 1 1 1 1 1 1 1 1 1 1 1 1 1 1	167BRE+08.81 61.6′LT 1 1 1 1 1 1 1 1 1 1 1 1 1 1 1 1 1 1 1			168BRE+37.05 2.4°RT 1 1 1 1 1 168BRE+40.74 42.7°RT 1 1		167BRE+41.16 56.6'Rl 1 1 1 1 1 1 1 1 1 1 1 1 1 1 1 1 1 1 1			
	·	OFFSET EACH																												
628.7005	·	STATION OFFSET EACH	157BRE+09.72 157BRE+10.67																											

dendum No.	. 01	<u> </u> 		<u>ന</u>	<u> </u>	z	zı	<u> </u>	ī				ı				1				1				1				1		_	ı				Ш
2704-09-71 vised Sheet y 1, 2019	187			S BEAMBER		MOVE PRIOR TO STAGE 2A CONST	REMOVE PRIOR TO STAGE 2A CONSTRUCTIO			REPLACE PREVIOUS W10-1 SIGN			MOIO F ORM OF OUR COM LOCK PLACE	REFLACE PREVIOUS W10-1 SIGN																						SHEET: 187
	638.2102	MOVING	SIGNS	TARE TO THE	5 :	;	; °	Þ		-	! !	i	1 4	- I	ı	:	: :	ı	ı	1	: :	1	1		1	1	ł	: :	:	ı	2.00		7			
	634.0618		POSTS WOOD	4X6-INCH X 18-FT	<u> </u>	-	- %	96		l -		F .	-	I -	-	- ,			-			-	- ,		. 1	ı	- ,	- 1	ı	~ ,	22.00		52.00			
		SIGN		POST AS																					P041	P042		P045	P046							ITITIES
	637.2230*	SIGNS	TYPE	REFLECTIVE F	5 !	4.91	4.91	33.05		°	ן מ	ı	:		i	တပ	9 2	5.56	်	i	1	:	6		:	ŀ	i	1 1	1	1 9	65.12		98.19			MISCELLANEOUS QUANTITIES
	NTINUED) 637.2210	SIGNS	TYPE	REFLECTIVE H	ς Σ			102.14		ı	! 9	2	6.25	! 10	co.	ı	! !	ļ	ı	11.25	5.18	0.75	1 4	5 7.5	0.75	0.75	5.18	5.18	0.75	7.5	87.22		249.36			MISCELL
	PERMANENT SIGNING (CONTINUED) 637.221		SIGN SIZE	×		36 X 36	×		>		< ×	×	×	< ×	×	× >	<	×	×	54 × 30	×	×	× >	< ×	×	×	× >	< ×	×	× :	<					
	PERMANEN			S A S S S S S S S S S S S S S S S S S S	ONE WAY LEFT	GRADE CROSSING AHEAD	GRADE CROSSING AHEAD			GRADE CROSSING AHEAD	WRONG WAY	KEEP RIGHT	DO NOT ENTER	GRADE CROSSING AHEAD SPEED LIMIT 35	SPEED LIMIT 35	TWO-WAY TRAFFIC	NO PASSING ZONE	NO PASSING ZONE	STOP SIGN AHEAD	LANE CONTROL	STOP SIGN	ALL WAY	LANE ENDS	SPEED LIMIT 40 LANE CONTROL	ALL WAY	ALL WAY	STOPSIGN	STOPSIGN	ALL WAY	LANE CONTROL	STOP SIGN AFIEAD					COUNTY: RACINE
				EUCO NOIS	R6-2L	W10-1	W10-1		7 0277	W10-1 W6-2	707-2 R5-1A	R4-7	K5-1	W-10-1	R2-1	W6-3	W05-1 W14-3	W14-3	W3-1	R3-8W	R1-1	R1-3P	W4-2	R3-8	R1-3P	R1-3P	<u>7</u> 7	: . .	R1-3P	R3-8A	1-04					HWY: BRAUN ROAD
				SIGN IN IN IN INC.	P032	P033	P038		0000	P033	P035	P036	H037	7038 1038	P040	P041	F042	P044	P045	P045A	P047	P048	P049	P050A	P051	P052	P053	P055	P056	P057	P030			IOWN BLSEWHERE		
				STAGE			ETA CE 1 SI IBTOTAL	STAGE I SUBLICIAL	STAGE 2C																						STAGE 2C SUBTOTAL		PROJECT 2704-09-71 TOTAL	* ADDITIONAL QUANTITIES SHOWN ELSEWHERE		PROJECT NO: 2704-09-71

			TRAFFIC CONTROL ITEMS	OL ITEMS						
		637.2230*	643.0300	643.0420	643.0705	643.0715	643.0900*			
STAGE	STAGE DURATION. DAYS	SIGNS TYPE II REFLECTIVE F EACH* SF	TRAFFIC CONTROL DRUMS EACH DAYS	TRAFFIC CONTROL BARRICADES TYPE	TRAFFIC CONTROL WARNING LIGHTS TYPEA EACH DAYS	TRAFFIC CONTROL WARNING LIGHTS TYPE EACH* DAYS	TRAFFIC COMTROL SIGNS EACH* DAYS			
STAGE 1 BRALIN ROAD 90TH STREET STAGE 1 SUBTOTAL	140	0 0	0 0 0 0 0 0 0 0 0 0 0 0 0 0 0 0 0 0 0	12 1.680 0 0 1,680	24 3.360 0 0 0 0 3.360 3.360	0.00	5 700 0 0 700			
STAGE 2A BRALIN ROAD 90TH STREET STAGE 2A SUBTOTAL	140	1 0 0 5	0 0 46 6,440 6,440	10 1.400 0 0 0 1,400	20 2.800 0 0 2,800	0 0	3 - 560 3 - 420	TRAFFIC CONTROL 642	643.5000 TRA FFIC	
STAGE 2B BRAUN ROAD 90TH STREET STAGE 2B SUBTOTAL	140	0 0 0 5	0 0 71 9,940 9,940	14 1.960 8 1,120 3,080	28 3,920 16 2,240 6,160	0 0 21 2,940 2,940	5 700 9 1,260 1,960	COJ ROADWAY E PROJECT 2704-09-71	CONTROL EACH	
STAGE 2C BRALIN ROAD 90TH STREET STAGE 2C SUBTOTAL	140	0 0 0 5	0 0 24 3,360 3,360	13 1,820 0 0 1,820	26 3,640 0 0 3,640	0 0 4 560	700 - 7 7 - 980 - 1,680	PROJECT 2704-09-71 TOTAL	.	
PROJECT 2704-09-71 TOTAL ^ FOR INFORMATTON ONLY * ADDITIONAL QUANTITIES SHOWN ELSEWHERE	NELSEWHERE	15	19,740	7,980	15,960	3,500	5,320			
										Addendum No. 01 ID 2704-09-71 Revised Sheet 189 July 1, 2019
PROJECT NO: 2704-09-71	MH	HWY: BRAUN ROAD		COUNTY: RACINE	ACINE	IW	MISCELLANEOUS QUANTITIES	- ES	SHEET:	189
	-				PLOT DATE : 6,	PLOT DATE: 6/27/2019 4:17:49 PM	PLOT BY: HNTB Corp	PLOT NAME: 030201_mq21		

	М						
Addendum No. 01 ID 2704-09-71 Revised Sheet 190 July 1, 2019		SPV.0090.004	MARKING LINE CONITRAST BPOXY 8-NOH SPECAL (WHITE) (YBLLOW) LF LF	1,318			1,454
	643.0920 TRAFFIC CONTENT CONTENT TYPEII EACH 10	SPV.0090.003	MARKING LINE N CONTRAST BPOXY 4-INCH SPECIAL (WHITE) (YBLLOW) LF LF LF				689 SHEET:
	643.1050 TRA FFC CONTROL. SIGNS POMS EACH SF 2 280 2 280 2 280 2 280 2 280 2 280 2 280			1			5
	HS 643.1000 TRAFFIC CONTROL SIGNS FIXED MESSAGE EACH SF 44 220 44 220	0 646.8220	MARKING S BLAND NOSE BDOXY V YBLOW EACH	4 - 0	: :		
		20 646.8120	MG ALK Y MARKING BRSE CURB ICH EPOXY S) YELLOW LF	238 43 282	1 1		1,012 282
	∞ , ∩ ₽ 4	0 646.7420	MARKING GROSSWALK S FROSSWALK AL TRANSVERSE NOH LINE G-INCH V) (WHITE) LF	316 139 455	121	138 298 436	
	ROADWAY DURATION EAR BRAUN ROAD 140 10 SUBTOTAL UNDSTRBUTED ROJECT 2704-09-71 TOTAL * ADDITIONAL QUANTITIES SHOWN ELSEWHERE	646.7120	MARKING DIAGONAL H BOXY 12-NGH (YBLLOW) LF		56	203	7 259 MISCELLANEOUS QUANTITIES
	ROADWAY BRAUNROAD SUBTOTAL UNDSTRIBUTED PROJECT 2704-09-71 TOTAL	GS 646.6220	MARKING YELDLNE BOXY 18-NOH (WHTE) EACH		: :		
		PAVEMENT MARKINGS 320 646.6120	MARKING STOP LINE EPOXY 18-INCH (WHITE)	26 12 38	29	40 64 105	172
		PAVEI 646.5320	MARKING RALROAD GROSSING EPOXY (WHITE) EACH		: :	2 : 2	
		646.5120	MARKING WORD EPOXY (WHITE) EACH		← ←	3 2 1	8 2 COUNTY: RACINE
		646.5020	MARKING ARROW H EDOXY W) (WHITE) EACH	2 6	2 2	3	18
	LE RUMBLE STRIPS 643.0310.5 TEMPORARY PORTABLE RUMBLE STRIPS LS LS 1	646.3020	MARKNOLINE BOXY 8-MCH (WHITE) (YBLOW)	16 - 1	173	479 109 588	17 852 HWY: BRAUN ROAD
	TEMPORARY PORTABLE RUMBLE STRIPS 643.0310.5 643.0310.5 TEMPORARY PORTABLE RUMBLE STRIPS ROADWAY LS ROJECT 2704-09-71 1 1 PROJECT 2704-09-71 TOTAL 1	646.1020	MARKING LINE BOXY 4-MCH (WHITE) (YBLOW) LF	140	1,946	- 5,420 311 1,100 6,831	8,917 HWY: BR
	TEMF		STAGE	STAGE1 BRAUN ROAD AREA 3 DRIVEWAY STAGE1 SUBTOTAL	STAGE 2B BRAUN ROAD STAGE 2B SUBTOTAL	STAGE 2C STAGE 2C STAGE 2C STAGE 2C SUBTOTAL	ROJECT 2704-09-71 TOTAL PROJECT NO: 2704-09-71

SAWING PAYSING ZONES COCONSTITUTION 550 NA RAY S S S S S S S S S S S S S S S S S S S	h	Addendum No. 01 ID 2704-09-71 Revised Sheet 191 July 1, 2019	
STATION CAPEGE	TEMPORARY PAVEMENT MARKINGS 649.08	4,976 - 33	10N BELOW SUBGRADE (EBS) 645,0220 SPV.0035,002 GEOGRID BS TYPE SR EXCAVATION SY CY 21,600 7,200 21,600 7,200
SAWING PAVEMENT STATION STATION STATION STATION STATION SAWING SAWING SAWING STATION OFFSET 156BRE+29 RT/LT 101 RE+18 207BRE+37 RT/LT 20 RE+18 207BRE+37 RT/LT 101 1005NS+50 LT 1005NS+50 RT/LT 116 116 116 117 118 118 118 118	ROADWA) STAGE 2E STAG		EXCAVAT ROADWAY UNDISTRIBUTED PROJECT 2704-09-71 TOTAL
STAGE 28 SUBTOTAL STAGE 28 SUBTOTAL STAGE 28 SUBTOTAL STAGE 28 SUBTOTAL STAGE 28 SUBTOTAL STAGE 28 SUBTOTAL STAGE 28 SUBTOTAL STAGE 28 SUBTOTAL STAGE 28 SUBTOTAL STAGE 28 SUBTOTAL STAGE 28 SUBTOTAL STAGE 28 SUBTOTAL STAGE 28 SUBTOTAL STAGE 28 SUBTOTAL STAGE 28 SUBTOTAL STAGE 28 SUBTOTAL STAGE 28 SUBTOTAL STAGE 28 SUBTOTAL STAGE 28 SUBTOTAL STAGE 28 SUBTOTAL	LOCATING NO-PASSING ZONES STATION 184BRE+95 . 207BRE+32 5-71 TOTAL	SAWING PAVEMENT 690.0150 SAWING SAWING SAWING ASPHALT ASPHALT Total 209BRE+18 - 209BRE+49 LT 31 - 210BRE+10 - 210BRE+30 LT 25 - 211BRE+75 LT 25 - 214BRE+75 RT/LT 20 - 998NS+75 RT/LT 24 - 1003NS+55 - 1005NS+50 RT/LT 37 - 5 1005NS+50 RT/LT 37 - 5 1005NS+50 RT/LT 37 - 5 1005NS+50 RT/LT 37 - 5 1005NS+50 RT/LT 37 - 1005NS+50 RT/LT 3	



																																						II R) le	27 vi	70 se	4- d	09 S	9-7 he	71	. 0	1		_
																																						Ŋ	<u>ur</u>	<u>y</u>	<u>1,</u>		<u>U</u>	19				J	
	Mass Ordinate	C	184	650	020	1070	14/0	1851	2162	2407	2589	2002	2023	7227	2424	2305	21/9	5069	2023	2070	2176	2304	2411	2435	2321	2133	1904	1509	988	89	-826	-1449	-1594	-1333	-791	-154	578	1467	2478	3424	4189	4741	4993	5086	5164				
Vol (CY)	Fill	c	, č	S 6	5 5	104	168	209	285	381	500	500	7.23	983	1220	1442	1658	1864	2043	2195	2337	2475	2621	2794	3022	3278	3575	4023	4693	2267	6527	7329	7831	8101	8256	8380	8476	8517	8517	8525	8537	8562	8592	8610	8644				
Cumulative Vol (CY)	Cut	c	222	2773	£ ;	1212	163/	2060	2448	2787	3098	2270	0400	3320	3643	3/4/	383/	3933	4066	4265	4513	4780	5032	5229	5343	5411	5479	5532	5578	5634	2200	5880	6237	6768	7465	8226	9055	9984	10995	11949	12725	13303	13584	13695	13807				
\Box	Fill	c	, ç	. L	, ₄	† (33	41	76	96	128	217	417	280	787	777	21/	205	179	152	141	139	146	173	228	256	297	448	670	874	096	802	205	270	155	124	96	41	0	æ	12	25	29	18	34		8,644		
Incremental Vol (CY) (Unadjusted)	Cut	c	222	52.7 52.1	750	400	475	423	388	340	311	250	230	1/1	124	104	06	95	134	199	248	566	252	197	113	89	89	23	47	26	99	180	357	531	697	762	828	929	1011	955	776	277	281	111	112		13,807		
AREA (SF)	t Fill																																		١								တ	Ξ	25				
AR	Cu	000	200										30.00				50.00 47			50.00 126				20.00 86		00 38					50.00 40		00 232			$\overline{}$	50.00 484	50.00			50.00 379			50.00		+	_		
	Real Station	15620 15	15650 00	15700 00	15750.00	15750.0	00.00861	15850.00	15900.00	15950 00	16000 00	16060.00	16030.00	0.001.00	16150.00	16200.00	16250.00	16300.00	16350.00	16400.00	16450.00	16500.00	16550.00	16600.00	16650.00	16700.00	16750.00	16800.00	16850.00	16900.00	16950.00	17000.00	17050.00	17100.00	17150.00	17200.00	17250.00	17300.00	17350.00	17400.00	17450.00	17500.00	17550.00	17600.00	17650.0				
AREA (SF)	STATION	156±20 AH		157+00	127.100	15/ +30	158+00	158+50	159+00	159+50	160+00	160-150	100+30	101+00	161+50	162+00	162+50	163+00	163+50	164+00	164+50	165+00	165+50	166+00	166+50	167+00	167+50	168+00	168+50	169+00	169+50	170+00	170+50	171+00	171+50	172+00	172+50	173+00	173+50	174+00	174+50	175+00	175+50		176+50 BK				
'L																																														_			

-	_	
r	٦	•
•	•	۱

Е

SHEET:

EARTHWORK
PLOT BY: HNTB. CORP

COUNTY: RACINE

HWY: BRAUN ROAD

Addendum No. 01 ID 2704-09-71 Revised Sheet 320 July 1, 2019

				(55)	Incremental Vol (CY) (Unadjusted)	(CV) (Ilnadineted)	Cumulative Vol (CY)	(\\)	
			AREA (SF)	(5)		(c.i.) (clinar)astea)		מ אסו (כיו)	
NOTTATA	Real Station	Distance	Cut	Ē	Cut	Ē	Cut	Ē	Mass Ordinate
NOTING:		Distance							
175+50 AH		00'0	109	38	0	0	0	0	0
176+00	17600.00	20.00	99	25	162	83	162	83	79
176+50	17650.00	50.00	25	64	109	108	271	191	80
177+00	17700.00	50.00	97	127	137	177	409	368	40
177+50	17750.00	50.00	73	191	158	295	266	663	-97
178+00	17800.00	50.00	29	217	130	378	969	1041	-345
178+50	17850.00	50.00	81	147	137	338	833	1378	-545
179+00	17900.00	50.00	95	7	161	143	994	1521	-527
179+29	17929.06	29.06	96	119	101	89	1095	1590	-494
179+50	17950.00	20.94	81	294	69	160	1164	1750	-586
180+00	18000.00	50.00	137	225	202	480	1366	2230	-864
180+50	18050.00	50.00	202	104	313	305	1679	2535	-856
181+00	18100.00	20.00	250	26	419	148	2098	2683	-585
181+50	18150.00	50.00	268	48	480	96	2578	2779	-201
182+00	18200.00	50.00	263	40	491	82	3069	2861	208
182+50	18250.00	50.00	326	7	545	44	3614	2904	710
183+00	18300.00	50.00	288	0	269	9	4183	2911	1273
183+50	18350.00	50.00	322	0	265	0	4748	2911	1838
184+00	18400.00	50.00	327	0	601	0	5349	2911	2438
184+50	18450.00	50.00	314	0	593	0	5942	2911	3031
185+00	18500.00	20.00	291	7	260	11	6501	2922	3580
185+50	18550.00	20.00	234	30	486	38	2869	2960	4027
186+00	18600.00	50.00	119	09	327	83	7314	3043	4271
186+50	18650.00	50.00	142	51	242	102	7556	3145	4411
187+00	18700.00	20.00	180	35	298	80	7854	3225	4629
187+50	18750.00	20.00	216	20	366	51	8220	3276	4945
188+00	18800.00	20.00	272	41	452	26	8672	3332	5340
188+50	18850.00	20.00	438	22	658	28	9330	3390	5939
189+00	18900.00	50.00	524	9	891	26	10221	3416	6805
189+50	18950.00	20.00	703	0	1136	N	11357	3421	7936
190+00	19000.00	20.00	767	0	1361	0	12718	3421	9297
190+50	19050.00	20.00	705	0	1363	0	14081	3421	10660
191+00	19100.00	50.00	795	0	1388	0	15469	3421	12048
191+50	19150.00	50.00	761	4	1441	4	16910	3425	13485
192+00	19200.00	50.00	627	20	1285	22	18195	3448	14748
192+50	19250.00	50.00	540	40	1080	55	19275	3503	15772
193+00	19300.00	50.00	542	32	1002	99	20277	3569	16709
193+50	19350.00	50.00	285	4	1044	42	21321	3611	17710
194+00	19400.00	50.00	615	10	1111	22	22432	3633	18799
194+50	19450.00	50.00	631	-	1154	11	23586	3644	19942
195+00	19500 00	50.00	703	C	1235	_	24821	36.15	21175

																														_							C	ח]		
																														II R	dd D 2 lev uly	7(is)4 ec	-0	9- She	ee			321	140	
																																							CHEET		
•	21175	22402	23471	24314	24908	25390	25894	26519	27246	27906	28372	28654	28862	29082	29371	29812	30414	31074	31714	32274	32636	32741	32671	32587	32584	32661	32821													A.A. TIMOOTO TO	PLOI SCALE. 1.1
	3645	3645	3653	3691	3779	3887	3975	4023	4037	4052	4102	4195	4299	4383	4441	4462	4462	4462	4462	4479	1539	4660	4848	1010	5207	5273	5275													Com MONOR - PANNIN TO IC	NAME : USU101 gwo
	24821	26047	27124	28005	28687	29277	29869	30542	31283	31958	32474	32850	33162	33465	33812	34274	34876	35536	36176	36753	37176	37401	37520	37537	37791	37934	38096													i d	2
•		0	7	39	87	108	88	48	14	15	20	93	104	84	57	21	0	С	· C	ν <u>τ</u>	01	12.1	121	202	156	99	2	!	5,2/5										FARTHWORK	NINO TO IT	PLOI BT : FINIE, COLL
	1235	1227	1077	881	682	290	592	672	741	675	516	375	312	304	347	462	602	099	640	577	773	7.75 7.75	119	113	159	143	162	;	38,096											AND ACCOUNT ORGANISMS. TEACHER	JI DAIE: 0/20/2019 3:10:24 rm
	0	0	ω	34	09	22	39	12	2	4	40	61	51	40	22	0	0	С	0	, ē	5 f	t a	3 2	9 5	69	} ^	0 0			4									I I		1
	703	622	541	410	326	312	328	398	402	327	230	175	162	166	209	290	360	353	338	286	171	77	7 2) 1	106	48	127												COLINTY: PACINE	-	
	20.00	50.00	20.00	50.00	50.00	50.00	20.00	50.00	50.00	50.00	50.00	50.00	50.00	50,00	50,00	50.00	50,00	50.00	50.00	50.00	20.02	30.00	50.00	50.00	50.00	50.00	50.00														
	19500.00	19550.00	19600.00	19650.00	19700.00	19750.00	19800.00	19850.00	19900.00	19950.00	20000.00	20050.00	20100.00	20150.00	20200.00	20250.00	20300.00	20350.00	20400.00	20/150/00	20500.00	20550.00	20600 00	20650.00	20200.00	20750 00	• • •												2040		
PINISION EN BIRGINICAD (ERSI SI INTENSED	195+00	195+50	196+00	196+50	197+00	197+50	198+00	198+50	199+00	199+50	200+00	200+50	201+00	201+50	202+00	202+50	203+00	203+50	204+00	204+50	205+00	205+50	205+50	206+50	202+30	207+50	208+00 BK												UAOS INI ASS.YWH	NOW I. DAVID	
а																																									

PROJECT NO: 2704-09-71
FILE NAME: \mink00\ingproje2704-09-70\text{inch00}

Addendum No. 01 ID 2704-09-71 Revised Sheet 322

July 1, 2019 SHEET: Mass Ordinate ≣ 0 7 7 117 337 60 86 119 1119 1101 11101 11106 1106 Ç EARTHWORK PLOTBY: HI 듄 69 PLOT DATE: 6/28/2019 3:10:24 PM 1,504 CET Ē COUNTY: RACINE CE Distance 0.00 550.00 Real Station 99658.25
99700.00
998700.00
998700.00
998800.00
998800.00
998900.00
999900.00
100000.00
100000.00
100325.00
100325.00
100325.00
100325.00
100340.00
100440.00
100590.00 HWY: BRAUN ROAD H H 뽔 STATION 996+58 997+60 997+50 998+00 998+00 999+50 11000+50 11000+50 11002+50 11002+50 11003+00 11003+00 11003+00 11003+00 11003+00 11003+00 11003+00 11003+00 11004+00 11004+00 11005+00 11005+00 11005+00

Incremental Vol (CY) (Unadjusted) | Cumulative Vol (CY

AREA (SF)

PROJECT ID 2704-09-71 <u>DIVISION 2A - TEMP, 90TH STREET</u>

-	_
•	7
•	,,

ш

SHEET:

EARTHWORK PLOTBY: HI

COUNTY: RACINE

Addendum No. 01 ID 2704-09-71 Revised Sheet 323 July 1, 2019

Mass Ordinate 0 192 338 446 510 728 847 1057 1452 1750 1852 2338 2338 2573 2735 2735 2735 3029 ≣ 0 385 385 553 642 919 11055 11275 1207 22007 2323 2635 2635 2911 3131 3131 3329 CE Incremental Vol (CY) (Unadjusted) 듄 3,632 Cut 0 192 193 167 889 889 227 221 323 323 323 323 219 219 220 220 AREA (SF) Ē Cut 127 81 128 143 153 175 257 175 175 166 169 1100 1100 1110 0.00 50.00 50.00 33.38 33.38 116.62 22.00 27.60 50.00 15.41 15.41 15.41 15.41 15.40 50.00 50.00 50.00 50.00 Real Station 20890.00
20850.00
20850.00
20903.30
20933.38
20950.00
21022.40
21050.00
21150.00
21150.00
21250.00
21250.00
21250.00
21250.00
21250.00
21250.00
21250.00
21250.00
21250.00
21250.00
21250.00
21250.00
21250.00
21250.00
21250.00
21250.00
21250.00
21250.00
21250.00
21250.00
21250.00
21250.00
21250.00
21250.00
21250.00
21250.00
21250.00
21250.00
21250.00 H 뽔 STATION 208+00 208+50 209+00 209+33 209+50 210+00 210+50 211+50 211+60 211+60 212+60 212+60 213+60 21

PROJECT ID 2704-09-71 DIVISION 2B - BRAUN ROAD

PROJECT NO: 2704-09-71 HWY: BRAUN ROAD HILE NAME: Vanimodingproj2704-09-708 case090101_ewppt

0

-	_	
•	3	1
•	,	,

ш

SHEET:

EARTHWORK
PLOT BY: HNTB. CORP

COUNTY: RACINE

HWY: BRAUN ROAD

Addendum No. 01 ID 2704-09-71 Revised Sheet 324 July 1, 2019

Mass Ordinate 0 87 297 548 832 11175 1607 2057 2482 2784 2899 0 0 0 21 71 71 AREA (SF) | Incremental Vol (CY) (Unadjusted) | Cumulative Vol (CY) ≣ 0 1 1 1 1 1 1 1 1 1 1 0 0 0 0 0 0 988 299 550 835 1178 1611 2069 2510 2822 2938 0 0 21 71 71 Cut 듄 39 3,145 Cut Ē Cut Distance 0.00 25.00 55.00 50.00 50.00 50.00 50.00 50.00 18.50 50.00 50.00 Real Station 99875.00 99900.00 99950.00 1000000.00 100100.00 100150.00 100200.00 100333.40 100333.40 100381.50 100400.00 100400.00 100400.00 ЧЧ 뽔 뽔 STATION 998+75
999+00
999+50
1000+00
1000+50
1001+50
1002+50
1002+50
1002+50
1003+00
1003+00
1003+00
1003+00
1004+00
1004+50
1005+00

PROJECT ID 2704-09-71 DIVISION 2B - 90TH STREET

PROJECT NO: 2704-09-71
FILE NAME: \text{Vmitw00ingtproj2704-09-70tilicds\text{N001_ew.ppt}}

0

6

Е

SHEET:

EARTHWORK
PLOT BY: HNTB, CORP

COUNTY: RACINE

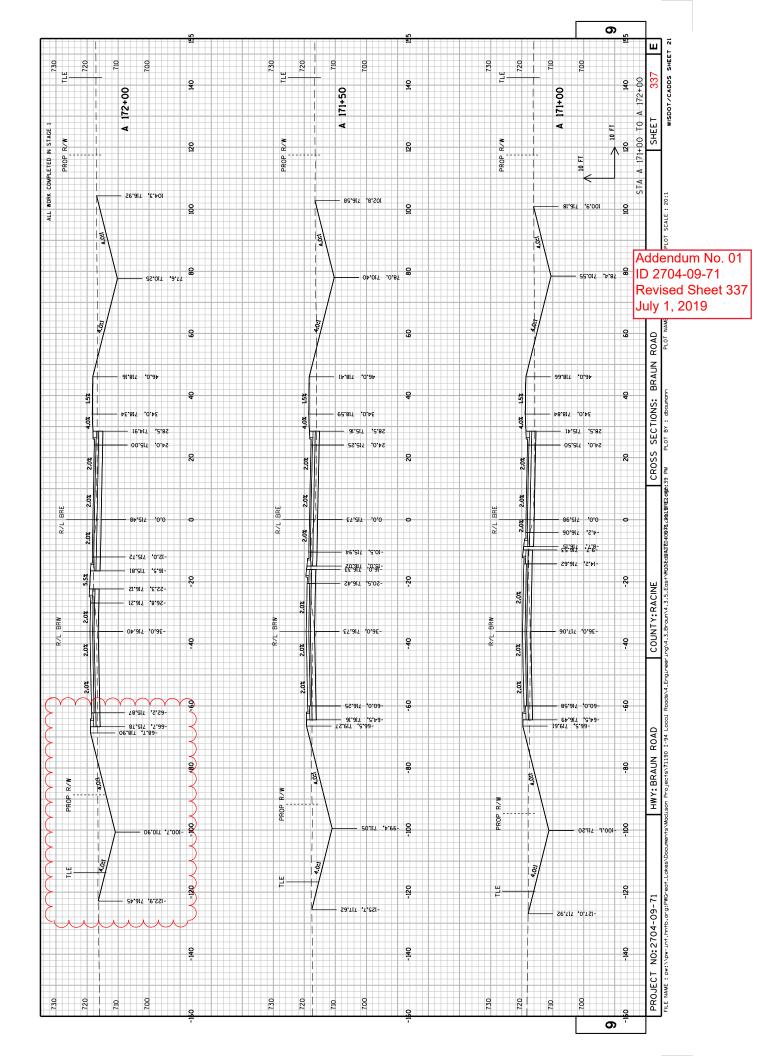
HWY: BRAUN ROAD

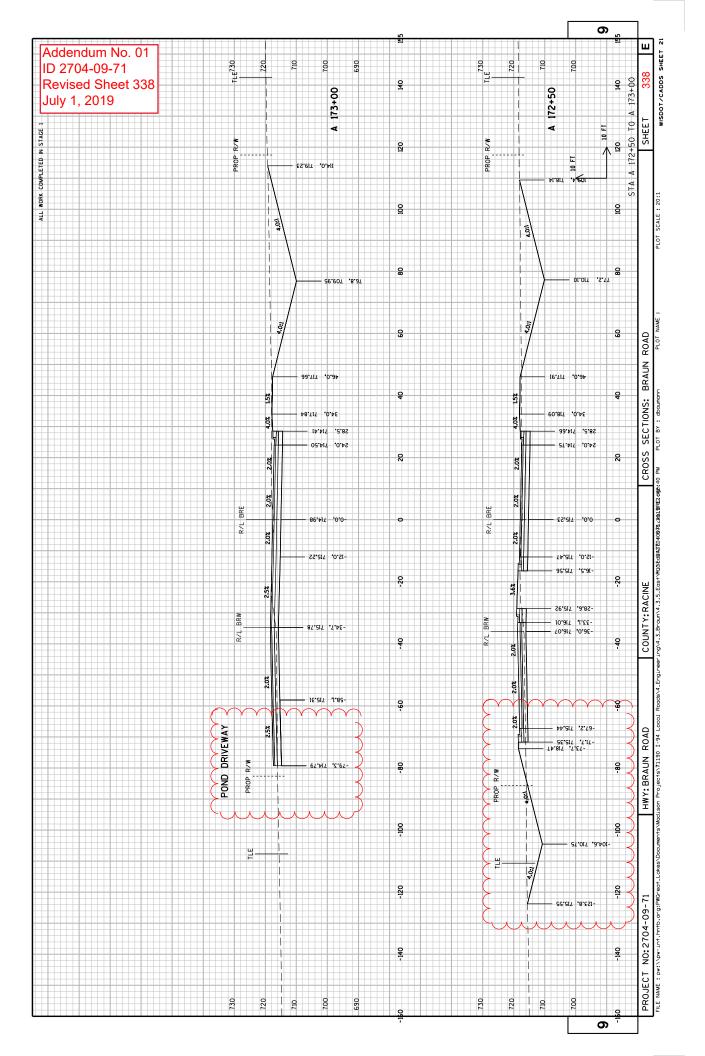
Addendum No. 01 ID 2704-09-71 Revised Sheet 325 July 1, 2019

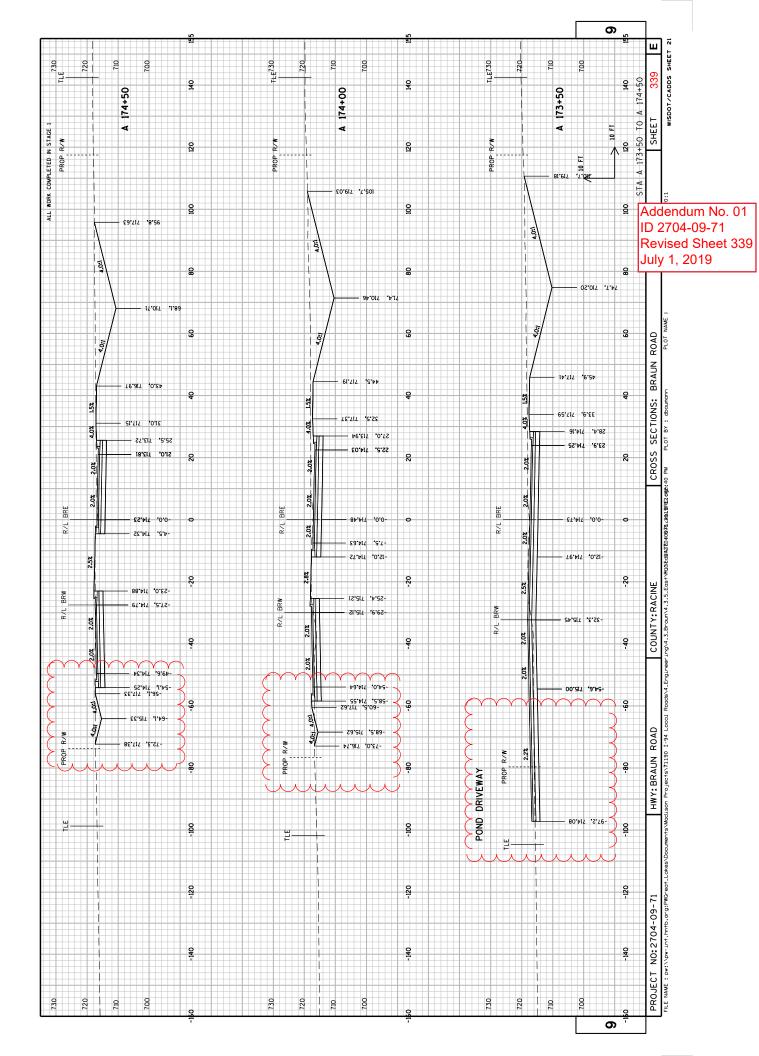
		ā								٦	
		Mass Ordinate	0	14	0	21	71	130	207		
	e Vol (CY)	Fill	0	0	0	0	0	0	0		
	Cumulativ	Cut	0	14	0	21	71	130	207		
	Incremental Vol (CY) (Unadjusted) Cumulative Vol (CY)	Fill	0	0	0	0	0	0	0		0
	Incremental Vol (Cut	0	14	0	21	20	09	77		221
	SF)	Fill	0	0	0	0	0	0	0		
	AREA (SF)	Cut	14	6	33	28	25	39	44		
		Distance	0.00	33.40	00'0	18.50	20.00	20.00	20.00		
-09-71 TH STREET		Real Station	100300.00	100333.40	100381.50	100400.00	100450.00	100500.00	100550.00		
2704 \- 90	T		ΑH	쑮	ΑH				쑮		
PROJECT ID 2704-09-71 DIVISION 2A - 90TH STREET		STATION	1003+00	1003+33	1003+82	1004+00	1004+50	1005+00	1005+50		


PROJECT NO: 2704-09-71
FILE NAME: \text{Vmiw00ingrpoj2704-09-70thods}090101_ew.ppt

6















Page 1 of 11

Proposal ID: 20190709006 **Project(s):** 2704-09-71

Federal ID(s): N/A

SECTION: 0001 Contract Items

Proposal Line Number	Item ID Description	Approximate Quantity and Units	Unit Price	Bid Amount
0002	108.4400 CPM Progress Schedule	1.000 EACH	·	<u> </u>
0004	201.0105 Clearing	23.000 STA		
0006	201.0205 Grubbing	23.000 STA		
8000	203.0100 Removing Small Pipe Culverts	15.000 EACH	<u> </u>	<u> </u>
0010	204.0115 Removing Asphaltic Surface Butt Joints	265.000 SY	<u> </u>	<u> </u>
0012	204.0150 Removing Curb & Gutter	423.000 LF		
0014	204.0170 Removing Fence	42.000 LF		
0016	204.0205 Removing Utility Poles	1.000 EACH		
0018	204.0220 Removing Inlets	2.000 EACH		
0020	204.0245 Removing Storm Sewer (size) 001. 12-Inch	102.000 LF		
0022	204.9090.S Removing (item description) 001. Underdrain	300.000 LF		
0024	204.9090.S Removing (item description) 002. Drain Tile	1,000.000 LF		
0026	205.0100 Excavation Common	99,255.000 CY		
0028	213.0100 Finishing Roadway (project) 001. 2704- 09-71	1.000 EACH		
0030	305.0110 Base Aggregate Dense 3/4-Inch	860.000 TON		
0032	305.0120 Base Aggregate Dense 1 1/4-Inch	26,360.000 TON		



07/01/2019 11:46:11



Proposal Schedule of Items

Page 2 of 11

Proposal ID: 20190709006 **Project(s):** 2704-09-71

Federal ID(s): N/A

SECTION: 0001 Contract Items

Proposal Line Number	Item ID Description	Approximate Quantity and Units	Unit Price	Bid Amount
0034	311.0110 Breaker Run	46,510.000 TON		
0036	415.0100 Concrete Pavement 10-Inch	11,019.000 SY		
0040	415.4100 Concrete Pavement Joint Filling	11,019.000 SY		
0042	415.5110.S Concrete Pavement Joint Layout	1.000 LS		
0044	416.0160 Concrete Driveway 6-Inch	47.000 SY	·	
0046	416.0620 Drilled Dowel Bars	58.000 EACH	·	·
0048	416.1010 Concrete Surface Drains	7.000 CY		
0050	450.4000 HMA Cold Weather Paving	1,900.000 TON	·	·
0052	455.0605 Tack Coat	1,651.000 GAL	·	·
0054	460.2000 Incentive Density HMA Pavement	6,108.000 DOL	1.00000	6,108.00
0056	460.6223 HMA Pavement 3 MT 58-28 S	4,475.000 TON		
0058	460.6224 HMA Pavement 4 MT 58-28 S	3,099.000 TON	·	·
0060	465.0120 Asphaltic Surface Driveways and Field Entrances	22.000 TON		
0062	465.0125 Asphaltic Surface Temporary	661.000 TON		
0064	495.1000.S Cold patch	300.000 TON		
0066	520.1012 Apron Endwalls for Culvert Pipe 12-Inch	3.000 EACH		







Page 3 of 11

Proposal ID: 20190709006 **Project(s):** 2704-09-71

Federal ID(s): N/A

SECTION: 0001 Contract Items

0068 520.1015 3.000 Apron Endwalls for Culvert Pipe 15-Inch EACH 0070 520.1024 9.000 Apron Endwalls for Culvert Pipe 24-Inch EACH 0072 520.1036 3.000 Apron Endwalls for Culvert Pipe 36-Inch EACH 0074 520.8000 4.000 Concrete Collars for Pipe EACH 0076 521.1012 4.000 Apron Endwalls for Culvert Pipe Steel EACH 12-Inch EACH 0078 521.3115 80.000 Culvert Pipe Corrugated Steel 15-Inch LF 0080 522.0424 80.000 Culvert Pipe Reinforced Concrete Class Inch LF 0082 522.0436 194.000 Culvert Pipe Reinforced Concrete Class Inch LF 0084 522.2424 163.000 Culvert Pipe Reinforced Concrete Class Inch LF 0086 522.2624 2.000 Apron Endwalls for Culvert Pipe Reinforced Concrete Class Inch EACH Reinforced Concrete Horizontal Elliptical Class HE-IV 24x38-In	Proposal Line Number	Item ID Description	Approximate Quantity and Units	Unit Price	Bid Amount
Apron Endwalls for Culvert Pipe 24-Inch	0068			<u> </u>	<u> </u>
Apron Endwalls for Culvert Pipe 36-Inch 0074	0070				
Concrete Collars for Pipe	0072			·	
Apron Endwalls for Culvert Pipe Steel 12-Inch 0078	0074			·	
Culvert Pipe Corrugated Steel 15-Inch LF 0080 522.0424 80.000 Culvert Pipe Reinforced Concrete Class IV 24-Inch LF 0082 522.0436 194.000 Culvert Pipe Reinforced Concrete Class IV 36-Inch LF 0084 522.2424 163.000 Culvert Pipe Reinforced Concrete Horizontal Elliptical Class HE-IV 24x38-Inch LF 0086 522.2624 2.000 Apron Endwalls for Culvert Pipe Reinforced Concrete Horizontal Elliptical 24x38-Inch EACH 0088 601.0409 6,092.000 Concrete Curb & Gutter 30-Inch Type A LF 0090 601.0411 5,563.000 Concrete Curb & Gutter 30-Inch Type D LF 0092 601.0555 700.000 Concrete Curb & Gutter 6-Inch Sloped 36-Inch Type A LF 0094 602.0410 11,941.000	0076	Apron Endwalls for Culvert Pipe Steel		·	
Culvert Pipe Reinforced Concrete Class LF	0078				
Culvert Pipe Reinforced Concrete Class IV 36-Inch	0080	Culvert Pipe Reinforced Concrete Class			
Culvert Pipe Reinforced Concrete Horizontal Elliptical Class HE-IV 24x38-Inch LF	0082	Culvert Pipe Reinforced Concrete Class		·	
Apron Endwalls for Culvert Pipe Reinforced Concrete Horizontal Elliptical 24x38-Inch 0088 601.0409 Concrete Curb & Gutter 30-Inch Type A LF 0090 601.0411 Concrete Curb & Gutter 30-Inch Type D LF 0092 601.0555 700.000 Concrete Curb & Gutter 6-Inch Sloped 36-Inch Type A 11,941.000	0084	Culvert Pipe Reinforced Concrete Horizontal Elliptical Class HE-IV 24x38-		·	·
Concrete Curb & Gutter 30-Inch Type A LF	0086	Apron Endwalls for Culvert Pipe Reinforced Concrete Horizontal Elliptical		·	·
Concrete Curb & Gutter 30-Inch Type D	8800				
Concrete Curb & Gutter 6-Inch Sloped 36-Inch Type A LF	0090				
	0092	Concrete Curb & Gutter 6-Inch Sloped		·	
	0094				







Page 4 of 11

Proposal ID: 20190709006 **Project(s):** 2704-09-71

Federal ID(s): N/A

SECTION: 0001 Contract Items

Proposal Line Number	Item ID Description	Approximate Quantity and Units	Unit Price	Bid Amount
0096	602.0505 Curb Ramp Detectable Warning Field Yellow	340.000 SF	·	
0098	602.0605 Curb Ramp Detectable Warning Field Radial Yellow	64.000 SF		
0100	606.0100 Riprap Light	3.600 CY		
0102	606.0200 Riprap Medium	3.600 CY	<u></u>	
0104	606.0300 Riprap Heavy	200.000 CY		
0106	608.0312 Storm Sewer Pipe Reinforced Concrete Class III 12-Inch	79.000 LF		
0108	608.0315 Storm Sewer Pipe Reinforced Concrete Class III 15-Inch	1,248.000 LF		·
0110	608.0318 Storm Sewer Pipe Reinforced Concrete Class III 18-Inch	102.000 LF	<u></u>	
0112	608.0324 Storm Sewer Pipe Reinforced Concrete Class III 24-Inch	2,076.000 LF		·
0114	608.0336 Storm Sewer Pipe Reinforced Concrete Class III 36-Inch	128.000 LF	·	·
0116	608.0412 Storm Sewer Pipe Reinforced Concrete Class IV 12-Inch	176.000 LF		·
0118	608.0415 Storm Sewer Pipe Reinforced Concrete Class IV 15-Inch	68.000 LF	·	
0120	608.0424 Storm Sewer Pipe Reinforced Concrete Class IV 24-Inch	375.000 LF		
0122	608.0436 Storm Sewer Pipe Reinforced Concrete Class IV 36-Inch	327.000 LF		







Page 5 of 11

Proposal ID: 20190709006 **Project(s):** 2704-09-71

Federal ID(s): N/A

SECTION: 0001 Contract Items

Item ID Description	Approximate Quantity and Units	Unit Price	Bid Amount
608.2419 Storm Sewer Pipe Reinforced Concrete Horizontal Elliptical Class HE-IV 19x30- Inch	73.000 LF		·
611.0420 Reconstructing Manholes	1.000 EACH		
611.0535 Manhole Covers Type J-Special	6.000 EACH		·
611.0612 Inlet Covers Type C	1.000 EACH		
611.0624 Inlet Covers Type H	53.000 EACH		·
611.0627 Inlet Covers Type HM	6.000 EACH		·
611.0639 Inlet Covers Type H-S	12.000 EACH		·
611.0642 Inlet Covers Type MS	9.000 EACH		
611.2004 Manholes 4-FT Diameter	1.000 EACH		
611.2005 Manholes 5-FT Diameter	21.000 EACH		
611.2007 Manholes 7-FT Diameter	3.000 EACH		
611.3004 Inlets 4-FT Diameter	17.000 EACH		
611.3230 Inlets 2x3-FT	34.000 EACH		
611.3901 Inlets Median 1 Grate	1.000 EACH		
611.3902 Inlets Median 2 Grate	4.000 EACH		
611.8110 Adjusting Manhole Covers	1.000 EACH	·	
	Description 608.2419 Storm Sewer Pipe Reinforced Concrete Horizontal Elliptical Class HE-IV 19x30-Inch 611.0420 Reconstructing Manholes 611.0535 Manhole Covers Type J-Special 611.0612 Inlet Covers Type C 611.0624 Inlet Covers Type H 611.0627 Inlet Covers Type HM 611.0639 Inlet Covers Type H-S 611.0642 Inlet Covers Type MS 611.2004 Manholes 4-FT Diameter 611.2005 Manholes 5-FT Diameter 611.3004 Inlets 4-FT Diameter 611.3230 Inlets 2x3-FT 611.3901 Inlets Median 1 Grate 611.3902 Inlets Median 2 Grate 611.8110	Description Quantity and Units	Description Quantity and Units T3.000





Page 6 of 11



Proposal Schedule of Items

Proposal ID: 20190709006 **Project(s):** 2704-09-71

Federal ID(s): N/A

SECTION: 0001 Contract Items

Proposal Line Number	Item ID Description	Approximate Quantity and Units	Unit Price	Bid Amount
0156	611.8115 Adjusting Inlet Covers	1.000 EACH		<u> </u>
0158	611.9800.S Pipe Grates	1.000 EACH		
0160	612.0700 Drain Tile Exploration	1,500.000 LF		
0162	616.0700.S Fence Safety	1,000.000 LF		
0164	619.1000 Mobilization	1.000 EACH	<u></u>	
0166	620.0300 Concrete Median Sloped Nose	833.000 SF		
0168	623.0200 Dust Control Surface Treatment	50,790.000 SY		
0170	624.0100 Water	3,743.000 MGAL		
0172	628.1104 Erosion Bales	226.000 EACH		
0174	628.1504 Silt Fence	4,900.000 LF		
0176	628.1520 Silt Fence Maintenance	4,900.000 LF		
0178	628.1905 Mobilizations Erosion Control	10.000 EACH	·	
0180	628.1910 Mobilizations Emergency Erosion Contro	8.000 I EACH	·	
0182	628.2008 Erosion Mat Urban Class I Type B	102,900.000 SY	·	
0184	628.7005 Inlet Protection Type A	75.000 EACH		
0186	628.7020 Inlet Protection Type D	74.000 EACH	<u></u>	
0188	628.7504 Temporary Ditch Checks	770.000 LF		



07/01/2019 11:46:11



Proposal Schedule of Items

Page 7 of 11

Proposal ID: 20190709006 **Project(s):** 2704-09-71

Federal ID(s): N/A

SECTION: 0001 Contract Items

Proposal Line Number	Item ID Description	Approximate Quantity and Units	Unit Price	Bid Amount
0190	628.7555 Culvert Pipe Checks	15.000 EACH		
0192	628.7560 Tracking Pads	8.000 EACH		
0194	629.0210 Fertilizer Type B	70.000 CWT		
0196	630.0140 Seeding Mixture No. 40	1,860.000 LB		
0198	630.0200 Seeding Temporary	2,780.000 LB		
0200	633.5200 Markers Culvert End	10.000 EACH		
0202	634.0618 Posts Wood 4x6-Inch X 18-FT	52.000 EACH		
0204	637.2210 Signs Type II Reflective H	249.360 SF		
0206	637.2230 Signs Type II Reflective F	113.190 SF		
0208	638.2102 Moving Signs Type II	2.000 EACH		
0210	638.2602 Removing Signs Type II	13.000 EACH		
0212	638.3000 Removing Small Sign Supports	13.000 EACH		
0214	643.0300 Traffic Control Drums	19,740.000 DAY		·
0216	643.0310.S Temporary Portable Rumble Strips	LS	LUMP SUM	
0218	643.0420 Traffic Control Barricades Type III	7,980.000 DAY		
0220	643.0705 Traffic Control Warning Lights Type A	15,960.000 DAY		
0222	643.0715 Traffic Control Warning Lights Type C	3,500.000 DAY		







Page 8 of 11

Proposal ID: 20190709006 **Project(s):** 2704-09-71

Federal ID(s): N/A

SECTION: 0001 Contract Items

Proposal Line Number	Item ID Description	Approximate Quantity and Units	Unit Price	Bid Amount
0224	643.0900 Traffic Control Signs	19,880.000 DAY		
0226	643.0920 Traffic Control Covering Signs Type II	10.000 EACH		
0228	643.1000 Traffic Control Signs Fixed Message	220.000 SF		
0230	643.1050 Traffic Control Signs PCMS	280.000 DAY		
0232	643.5000 Traffic Control	1.000 EACH	<u></u> _	
0234	645.0120 Geotextile Type HR	535.000 SY		
0236	645.0130 Geotextile Type R	26.000 SY		
0238	645.0220 Geogrid Type SR	21,600.000 SY		
0240	646.1020 Marking Line Epoxy 4-Inch	8,917.000 LF		
0242	646.3020 Marking Line Epoxy 8-Inch	852.000 LF		
0244	646.5020 Marking Arrow Epoxy	18.000 EACH		
0246	646.5120 Marking Word Epoxy	8.000 EACH		
0248	646.5320 Marking Railroad Crossings Epoxy	2.000 EACH	<u></u> _	
0250	646.6120 Marking Stop Line Epoxy 18-Inch	172.000 LF		
0252	646.6220 Marking Yield Line Epoxy 18-Inch	7.000 EACH		
0254	646.7120 Marking Diagonal Epoxy 12-Inch	259.000 LF		







Page 9 of 11

Proposal ID: 20190709006 **Project(s):** 2704-09-71

Federal ID(s): N/A

SECTION: 0001 Contract Items

Proposal Line Number	Item ID Description	Approximate Quantity and Units	Unit Price	Bid Amount
0256	646.7420 Marking Crosswalk Epoxy Transverse Line 6-Inch	1,013.000 LF		
0258	646.8120 Marking Curb Epoxy	282.000 LF		·
0260	646.8220 Marking Island Nose Epoxy	5.000 EACH		
0262	648.0100 Locating No-Passing Zones	0.420 MI		
0266	649.0150 Temporary Marking Line Removable Tape 4-Inch	4,976.000 LF		·
0270	649.0850 Temporary Marking Stop Line Removable Tape 18-Inch	33.000 LF		
0272	690.0150 Sawing Asphalt	491.000 LF		
0274	690.0250 Sawing Concrete	29.000 LF		
0276	715.0415 Incentive Strength Concrete Pavement	829.000 DOL	1.00000	829.00
0278	740.0440 Incentive IRI Ride	9,025.000 DOL	1.00000	9,025.00
0280	SPV.0035 Special 001. Roadway Embankment	32,670.000 CY		
0282	SPV.0035 Special 002. EBS Excavation	7,200.000 CY		
0284	SPV.0035 Special 003. EBS Backfill	7,200.000 CY		
0286	SPV.0045 Special 001. Portable Speed Trailer	730.000 DAY		
0288	SPV.0060 Special 002. Temporary Stone Ditch Checks	40.000 EACH		
0290	SPV.0060 Special 003. Sand Bags	50.000 EACH		



07/01/2019 11:46:11



Proposal Schedule of Items

Page 10 of 11

Proposal ID: 20190709006 **Project(s):** 2704-09-71

Federal ID(s): N/A

SECTION: 0001 Contract Items

Proposal Line Number	Item ID Description	Approximate Quantity and Units	Unit Price	Bid Amount
0292	SPV.0060 Special 004. Temporary Sediment Traps	6.000 EACH	<u> </u>	
0294	SPV.0060 Special 005. Erosion Control Filter Bags	5.000 EACH		
0296	SPV.0060 Special 006. Connect Drain Tile	10.000 EACH		
0298	SPV.0060 Special 007. Pond Q Outlet Storm Sewer Structure	1.000 EACH	·	
0300	SPV.0060 Special 008. Mobilizations Emergency Pavement Repair	10.000 EACH	·	
0302	SPV.0060 Special 009. Storm Sewer Plug	2.000 EACH		
0304	SPV.0060 Special 010. Section Corner Monuments	3.000 EACH		
0306	SPV.0060 Special 011. Reconnecting Storm Sewer	1.000 EACH	·	
0308	SPV.0075 Special 001. Pavement Cleanup Project 2704-09-71	200.000 HRS	·	
0310	SPV.0090 Special 001. Heavy Duty Silt Fence	425.000 LF		
0312	SPV.0090 Special 002. Pipe Underdrain 6-Inch Special	850.000 LF	<u>-</u>	
0314	SPV.0090 Special 003. Marking Contrast Epoxy 4- Inch Special	689.000 LF	·	·
0316	SPV.0090 Special 004. Marking Contrast Epoxy 8- Inch Special	1,454.000 LF	·	
0318	SPV.0105 Special 001. Survey Project	LS	LUMP SUM	
0320	SPV.0170 Special 001. Removal and Disposal of Invasive Plant Species	5.000 STA		



Wisconsin Department of Transportation

07/01/2019 11:46:11

Proposal Schedule of Items

Page 11 of 11

Proposal ID: 20190709006 **Project(s):** 2704-09-71

Federal ID(s): N/A

SECTION: 0001

Contract Items

Alt Set ID:

Alt Mbr ID:

Proposal Line Number	Item ID Description	Approximate Quantity and Units	Unit Price	Bid Amount
0322	SPV.0180	102,900.000		
	Special 001. Topsoil Special	SY	·	·
	Section	on: 0001	Total:	

Total Bid: