

Wisconsin Department of Transportation

March 31, 2022

Division of Transportation Systems Development

Bureau of Project Development 4822 Madison Yards Way, 4th Floor South Madison, WI 53705

Telephone: (608) 266-1631 Facsimile (FAX): (608) 266-8459

NOTICE TO ALL CONTRACTORS:

Proposal 36: 8220-00-71, WISC 2022311

Gilman - Medford CTH B to STH 73 S

STH 64

Taylor County

Letting of April 12, 2022

This is Addendum No. 01, which provides for the following:

Special Provisions:

	Added Special Provisions
Article No.	Description
20	Removing Concrete Surface Partial Depth

Schedule of Items:

	Revised Bid Item Quantit	ies			
Bid Item	Item Description	Unit	Old Quantity	Revised Quantity	Proposal Total
649.0120	Temporary Marking Line Epoxy 4-Inch	LF	20,381	1,920	22,301

	Added Bid Item Quantitie	s			
Bid Item	Item Description	Unit	Old Quantity	Revised Quantity	Proposal Total
204.0109.S	Removing Concrete Surface Partial Depth	SF	-	1,556	1,556
465.0450	Asphaltic Intersection Rumble Strips	SY	-	192	192

Plan Sheets:

	Revised Plan Sheets										
Plan Sheet	Plan Sheet Title (brief description of changes to sheet)										
11	Miscellaneous Quantities – Added Item 204.0109.S										
13	Miscellaneous Quantities – Item 649.0120 – Added quantity for milled layer										
15	Plan STH 64 – Changed to remove concrete rumble strip partial depth										
16	Plan STH 64 – Changed to remove concrete rumble strip partial depth and added asphaltic rumble strips										
21	Plan STH 64 – Changed to remove concrete rumble strip partial depth and added asphaltic rumble strips										
22	Plan STH 64 – Changed to remove concrete rumble strip partial depth and added asphaltic rumble strips										

	Added Plan Sheets
Plan Sheet	Plan Sheet Title (brief description of why sheet was added)
36A	SDD - Asphaltic Rumble Strips at Intersection – New bid item

The responsibility for notifying potential subcontractors and suppliers of these changes remains with the prime contractor.

Sincerely,

Mike Coleman

Proposal Development Specialist Proposal Management Section

ADDENDUM NO. 01 8220-00-71

March 31, 2022

Special Provisions

20. Removing Concrete Surface Partial Depth, Item 204.0109.S.

A Description

This special provision describes removing a portion of concrete surfaces as the plans show and conforming to standard spec 204.

B (Vacant)

C Construction

C.1 Equipment

Use a machine that provides a surface finish acceptable to the engineer. Shroud the machine to prevent discharge of any loosened material into adjacent work areas or live traffic lanes.

Use a machine that is equipped with electronic devices that provide accurate depth, grade and slope control, and acceptable dust control system.

C.2 Methods

Remove existing concrete to the depths as shown on the plan by grinding, planing, chipping, sawing, milling, or by using other methods approved by the engineer.

Perform the removal operation in such a manner as to preclude damage to the remaining pavement and results in a reasonable uniform plane surface free of excessive large scarification marks and having a uniform transverse slope.

The sequence of removal operations shall be such that no exposed longitudinal joints 2 inches or more in depth remain during non-working hours. Windrowing or storing of the removed material on the roadway will only be permitted in conjunction with a continuous removal and pick-up operation. During non-working hours, clear the roadway of all materials and equipment.

Removed pavement becomes the property of the contractor. Properly dispose of it as specified in standard spec 204.3.1.3.

D Measurement

The department will measure Removing Concrete Surface Partial Depth in area by the square foot of surface area removed.

E Payment

The department will pay for measured quantities at the contract unit price under the following bid item:

ITEM NUMBER DESCRIPTION UNIT 204.0109.S Removing Concrete Surface Partial Depth SF

Payment is in full compensation for removing the concrete; and for disposing of materials.

stp-204-041 (20080902)

Schedule of Items

Attached, dated March 31, 2022, are the revised Schedule of Items Pages 5 and 6.

Plan Sheets

The following $8\frac{1}{2}$ x 11-inch sheets are attached and made part of the plans for this proposal: Revised: 11, 13, 15,16, 21 and 22.


Added: 36A


END OF ADDENDUM


10 305.0120 30: BASE AGGREGATE GATE DENSE11/4- SH INCH SHO	300 - 160 470 - 250 130 - 70	900 684 480		465.0450 ASPHALTIC	INTERSECTION RUMBLE STRIPS	TO STATION LOCATION	- 156+90 ML - 160+40 MI	- 162+65	- 330+42 ML - 333+92 ML	- 336+17 ML	TOTAL 0010192	465.0475 ASPHALT	CENTERINE RUMBLESTRIPS 2-LANERURAL STATION TO STATION LOCATION LF	- 124+58 CL - 164+87 CL	168+87 - 179+17 CL 1,030 181+05 - 204+98 CL 2,393	- 258+23 CL - 304+55 CL	- 338+00 CL TOTAL 0010		-
		NCE RT TOTAL 0010		•		CATEGORY STATION	0010 156+65		0010 330+17	0010 335+92			CATEGORY STA	0010	0010 0010	0010	0010		
	100+40 - 180+80 - 306+68 -	FIELD ENTRANCE	Γ											ID Re	822 vis	20- ed	m No. 00-71 Sheet I, 2022	11	
	208.0100 0010 BORROW 0010 CY CY 0010	254 0010 254			QUALITY MANAGEMENT PROGRAM TO BE USED FOR	DENSITY ACCEPTANCE	INCENTIVE DENSITY PWL HMA PAVEMENT 460 2005		ACCEPTANCE TESTING BY THE DEPARTMENT: NOT ELIGIBLE FOR	INCENTIVE OR DISINCENTIVE	ACCEPTANCE BY ORDINARY COMPACTION	465.0110	ASPHALTIC SURFACE PATCHING TON			750	750		-
205.0100 EXCAVATION COMIMON CY CY		RT TOTAL 0010			QUALITY MANAG	MIXTURE ACCEPTANCE		PWL INCENTIVE AIR VOIDS HMA	PAVEMENT 460.2010		QMP AS PER SS 465	465.0105	ASPHALTIC SURFACE TON	,		20	270		
LOCATION CULVERT REPLACEMENTS	STATION TO STATION	254+18 - 256+00		TOTIO DE DISTORTE		IONS IHICKNESS	1.5-INCHES		1470 1.5-INCHES P	1230 1.25-INCHES	270 S-INCHES	460.6645	HMA PAVEMENT 5 MT 58-34 V TON	4,370	6,320	. • •	12,420		
CATEGORY 0010	CATEGORY	0010 25		PWL MIXTURE USE TABLE	I I I I I I I I I I I I I I I I I I I	BIDTIEM	5 MT 58-34 V	5 MT 58-34 V	5 MT58-34 V 14	5 MT 58-34 V	ASPHALTIC 2 SURFACE	455.0605	S C LING TACK COAT GAI	3,410	4,930 1,350		069'6		-
REMOVING CONCRETE SURFACE PARTIAL DEPTH SF	260 265 263 269 251	248	Jum	PWL MIXTURE USE TABLE THE EQUI OWING ACCEPTANCE CRITERIA ARE ADDITIONED FOR	TE FOLLOWING ACCEPTAINCE OF	UNDERLYING SURFACE	5 MT 58-34 V	MILLED EXISTING HMA SURFACE	5 MT 58-34 V	MILLED EXISTING HMA SURFACE	BASEAGGREGATE	204.0120	REMOVING ASPHALTIC SURFACEMILING SY FOR STATEMENT STATEM	LT/RT	LT/RT 41,030 LT/RT 11,180		TOTAL 0010 80,580		
LOCATION		11 ML TOTAL 0010 —		F		MIXTURE USE	UPPER LAYER	LOWER LAYER	5 UPPER LAYER	LOWER LAYER	CULVERT PATCHES		OT NOTION OF		180+80 · 302+92 306+68 · 339+66	MAINLINE CURB RAMPS	CULVERT REPLACEMENTS		-
STATION TO STATION		336+57 - 336+81				STATION	12-FOOT DRIVING LANE 99+55 TO 339+66	12-FOOT DRIVING LANE 99+55 TO 339+66	100+40 TO 339+66	100+40TO339+66			CATEGORY		0010 1				
CATEGORY STA		0010 33			6	LOCATION	FOOT DRIVING LAN	-FOOT DRIVING LAN	PAVED SHOULDER	PAVED SHOULDER	VARIOUS								


က

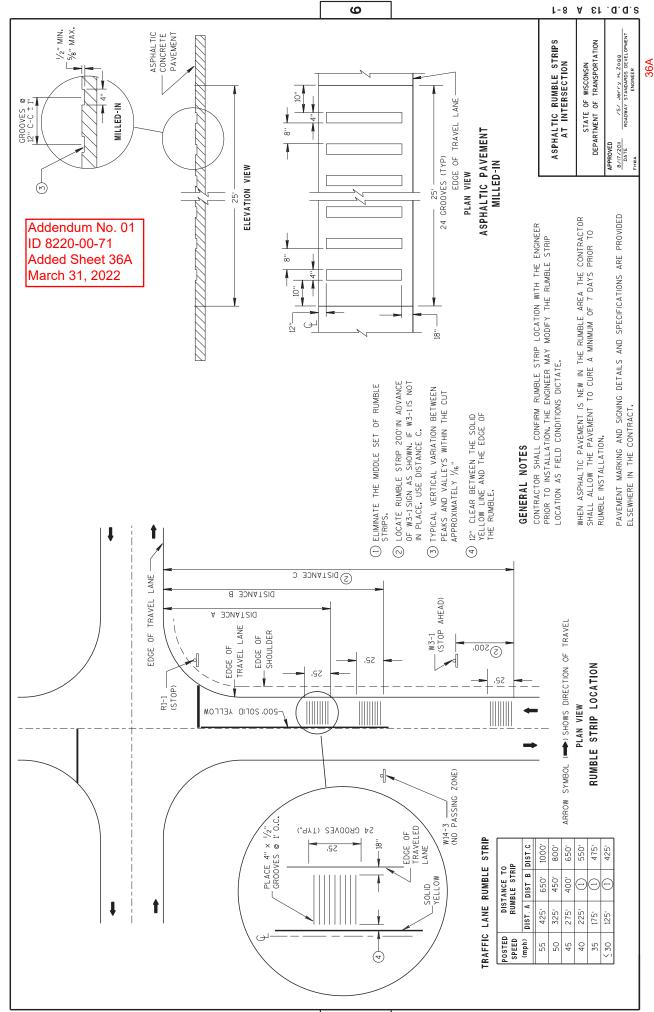
			က	1																											
								Ш	8 C	22	20-	ım 00- Sh	-71	l		$\overline{1}$						_								_	ш
				SX SX		CEMENT						1, 2				650.9920		CONSTRUCTION	STAKING SLOPE STAKES	4	. 001	100		SPV.0180.01	SPECIAL (01. DITCH CLEANING)	SY	230	120	000	t t	
				REMARKS		CULVERT REPLACEMENT																		SPV	S (01. DIT	7			2	-	SHEE
		643 0900	TRAFFIC	CONTROL SIGNS DAY	,	1,8/2 C	1,872									650.9910.01	CONSTRUCTION	STAKING SUPPLEMENTAL CONTROL	(PROJECT) (01. 8220-00-71)	LS	1	1				LOCATION	LT/RT	LT TOTAL 00010	0.450		
				CON			 									650.8000		CONSTRUCTION STAKING	RESURFACING	4	24,011	24,011				STATION TO STATION	- 291+50	- 335+00			
		643 0300	TRAFFIC CONTROL	DRUMS		40	40									0009										STATION	290+50	334+00			
				LOCATION	1	Project Project	TOTAL 0010									650.6000		CONSTRUCTION	STA	N	7	10 2				CATEGORY	0010	0010			
						0010	TO													N LOCATION	6 PROJECT	TOTAL 0010									
				CATEGORY		8 8														TO STATION	- 339+66		1.	.VAGE, ALL						FIE	ANIIIA
																				RY STATION TO	99+55		SPV.0090.01 SPECIAL (01.	REMOVING, SALVAGE, AND REINSTALL	느	12	100	212		STITITIVE TO STRONG TO THE	ANFOLIS
																				CATEGORY	0010				LOCATION	RT		TOTAL 0010		LILOGIPA	72
	ARKS											MILLED LAYER	OWER LAYER												STATION	200+47	254+57	OT			
	N REMARKS	COUBLE	SKIP	HOTA SIP	HO H	S S	A OTH	HI OH	SKIP	KIPS KIPS	SKIPS	MILLED	- OWER)										STATION TO	200+35 -					
**** 人 649.0120	TEMPORARY MARKING LINE POXY 4-INCH	3270	145 T45	2625 195	1763	86 629	881	850	635	813 V	399	1,920	1,920	105.22 105.22)))				648.0100 LOCATING NO-	PASSING ZONES MI	4.55	4.55			CATEGORY	00100 2				S S S S S S S S S S S S S S S S S S S	
646.6120	MARKING STOP LINE EPOXY 18 INCH LF				32		,				,			75				,	9 00 0		JECT	TOTAL 0010								VENTION	NO: 8220-00-71 HWY: STH 64 COUNTY:
*** 646.3020	MARKING LINE L EPOXY 8-INCH LF				70				1		, 6	0 '		2						ION LOCATION	H66 PROJECT	TOTAL									
																				STATION TO STATION	99+68		690.0250	SAWING	느	35		ı	. 35		
** 646.1040	MARKING LINE GROOVED WET REF EPOXY 4- INCH	3270	1160	4200	2820	782 5270	1410	1360	5080	6504	3194	3402	- 200	700'04			LED LAYEK				0 99+55		150			2				5	TH 64
* 646.1020	MARKING LINE EPOXY 4-INCH LF	3270	1363 145	2625	1763	98 659	881	850	635	813	399		10 461	10,101		4	YER AND MIL			CATEGORY	0010		690.0150	SAWING ASPHALT	<u>-</u>		34	34		TANK. CTILCA	
9		JECT	ECT	JECT	JECT	ECT ECT	JECT		JECT	ECT	JECT FCT	ECT				o de	IPS, LOWER L								STATION LOCATION	CUR	¥ ¥		ML TOTAL 0010		
	STATION LOCATION	115+90 PROJECT		153+60 PROJECT		179+41 PROJECT 207+15 PROJECT		224+60 PROJECT	250+00 PROJECT		322+65 PROJECT		339+66 PROJECT		1BLE STRIPS	T GA ALL	IG RUMBLE SI									100+00	199+88 200+94	253+54	254+60		
	TATION TO STATE														*CENTERLINE AFTER MILLING RUMBLE STRIPS	AT MEDIAN	****CENTERLINE PRIOR TO MILLING RUMBLE STIPS, LOWER LAYER AND MILLED LAYER								CATEGORY	0010	0010	0010	0010	15 00 Occo	72(1-()()-()1
		10 99+55		10 132+50 10 153+50		10 175+50 10 180+80		10 217+80	10 224+50		10 306+58		10 99+55		*CENTERLINE AFTER	***CHANNELIZING AT MEDIAN ****CHANNELIZING AT MEDIAN	SENTERLINE P!														·CN-
	CATEGORY	0010	00100	00100	0010	0010	0010	0010	00100	0010	0010	0010	0010		*CEN	. * *	7.444													0	PROJECT NO:













03/31/2022 08:59:02



Proposal Schedule of Items

Page 5 of 6

Federal ID(s): WISC 2022311

SECTION: 0001 Contract Items

Alt Set ID: Alt Mbr ID:

Proposal Line Number	Item ID Description	Approximate Quantity and Units	Unit Price	Bid Amount
0126	646.1040 Marking Line Grooved Wet Ref Epoxy 4-Inch	46,992.000 LF		
0128	646.3020 Marking Line Epoxy 8-Inch	150.000 LF		
0130	646.6120 Marking Stop Line Epoxy 18-Inch	32.000 LF		
0132	648.0100 Locating No-Passing Zones	4.550 MI		
0134	649.0120 Temporary Marking Line Epoxy 4-Inch	22,301.000 LF	·	
0136	650.5500 Construction Staking Curb Gutter and Curb & Gutter	91.000 LF		·
0138	650.6000 Construction Staking Pipe Culverts	2.000 EACH		
0140	650.8000 Construction Staking Resurfacing Reference	24,011.000 LF		·
0142	650.9000 Construction Staking Curb Ramps	3.000 EACH		<u> </u>
0144	650.9910 Construction Staking Supplemental Control (project) 01. 8220-00-71	LS	LUMP SUM	·
0146	650.9920 Construction Staking Slope Stakes	100.000 LF		
0148	690.0150 Sawing Asphalt	238.000 LF		
0150	690.0250 Sawing Concrete	35.000 LF		
0152	740.0440 Incentive IRI Ride	17,810.000 DOL	1.00000	17,810.00
0154	ASP.1T0A On-the-Job Training Apprentice at \$5.00/HR	150.000 HRS	5.00000	750.00



Proposal Schedule of Items

Page 6 of 6

Federal ID(s): WISC 2022311

SECTION: 0001 Contract Items

Alt Set ID: Alt Mbr ID:

Proposal Line Number	Item ID Description	Approximate Quantity and Units	Unit Price	Bid Amount
0156	ASP.1T0G	300.000		
	On-the-Job Training Graduate at \$5.00/HR	HRS	5.00000	1,500.00
0158	SPV.0090	212.000		
	Special 01. Removing, Salvage, and Reinstall Guardrail	LF	-	·
0160	SPV.0180	350.000		
	Special 01. Ditch Cleaning	SY		·
0162	204.0109.S	1,556.000		
	Removing Concrete Surface Partial Depth	SF	·	
0164	465.0450	192.000		
	Asphaltic Intersection Rumble Strips	SY	·	
	Section:	0001	Total:	·

Total Bid: _____.